AP - 015

GENERAL CORRESPONDENCE

YEAR(S): 2004-1999



NEW MEXICO ENERGY, MINERALS and NATURAL RESOURCES DEPARTMENT

BILL RICHARDSON
Governor

April 28, 2004

Joanna Prukop
Cabinet Secretary
Acting Director
Oil Conservation Division

Mr. Robert B. Eidson Environmental Technology Group, Inc. 2540 West Marland Hobbs, NM 88240 AP-13

RE: Your "Annual Sampling and Quarterly Gauging of Groundwater Monitor Wells Meeting Regulatory Cleanup Standards" letter dated March 25, 2004

Sampling of the below-listed monitor wells may be done in the timeframes indicated:

<u>Darr Angell #1:</u> MW-4, 11, 15, 16, 19, and 20 may be sampled annually; MW-7 may be sampled semi-annually.

<u>Darr Angell #2</u>: MW-1, 5, 6, 7, 8, 9, and 10 may be sampled annually; MW-3, and 4 may be sampled semi-annually.

<u>Darr Angell #4</u>: MW-1, 2, 4, 5, 7, and 12 may be sampled annually; MW-9 may be sampled semi-annually.

HDO 90-23: MW-1, 7, and 8 may be sampled annually; MW-4, and 5 may be sampled semi-annually.

LF-37: MW-1, 2, 5, 6, 7, 8, and 9 may be sampled annually; MW-4 may be sampled semi-annually.

LF-59: MW-3, 5, and 6 may be sampled annually; MW-7 may be sampled semi-annually.

Monument 2: MW-6, and 7 may be sampled annually; MW-4 may be sampled semi-annually.

Monument 10: MW-4 may be sampled annually; MW-6, and 7 may be sampled semi-annually.

Monument 11: MW-1, 2, and 3 may be sampled annually.

Monument 17: MW-5, and 8 may be sampled annually. MW-4, and 6 may be sampled semi-annually.

Monument 18: MW-2, 6, 7, and 8 may be sampled annually. MW-5 may be sampled semi-annually.

TNM 97-04: MW-1, 7, 8, 10, and 12 may be sampled annually.

TNM 97-17: MW-1, 3, 11, 12, 13, 16, 17, 18, and 28 may be sampled annually. MW-22, 23, 24, 25, and 27 may be sampled semi-annually.

<u>TNM 97-18</u>: MW-1, 8, 9, 11, 12, 13, 14, 15, 16, 19, 20, and 21 may be sampled annually. MW-22, 26, 28, 29, and 30 may be sampled semi-annually.

TNM 97-23: MW-1, 2, 3, and 5 may be sampled annually.

TNM 98-05: MW-3, and 4 may be sampled annually.

TNM 98-05A: MW-5, and 8 may be sampled annually. MW-6, and 7 may be sampled semi-annually. SPS-11: MW-2, 3, 13, 19, 20, 21, 22, 25, 27, 30, and 31 may be sampled annually. MW-10, and 18 may be sampled semi-annually.

Conditions:

- 1. Gauging of all monitor wells will continue on a quarterly basis.
- 2. A request for a change in sampling frequency for any other monitor wells must be made specifically for those wells. This approval of annual and semi-annual sampling for the above wells does not constitute a "blanket" approval for any other monitor well not shown above.

If you have any questions, do not hesitate to contact me.

NEW MEXICO OIL CONSERVATION DIVISION

Ed Martin

Environmental Bureau

If Martin

March 25, 2004

Mr. Ed Martin New Mexico Energy, Minerals and Natural Resources Department Oil Conservation Division 1220 South St. Francis Drive Santa Fe, New Mexico 87505

RE: Annual sampling and quarterly gauging of groundwater monitor wells meeting regulatory cleanup standards.

Mr. Martin:

Environmental Technology Group, Inc. (ETGI) for Link Energy is requesting that the groundwater sampling schedule of the wells listed below be changed from a quarterly to an annual sampling schedule. Quarterly gauging will continue on all site monitor wells during the regularly scheduled monitoring events. Benzene and total BTEX concentrations have been below regulatory standards in all of the monitor wells listed below for at least eight consecutive monitoring periods:

```
HDO 90-23: MW-1, 4, 5, 7 and 8;

LF-37: MW-1, 2, 4, 5, 6, 7, 8 and 9;

LF-59: MW-3, 5, 6 and 7;

Monument 2: MW-4, 6 and 7;

Monument 10: MW-1, 4, 5, 6 and 7;

Monument 17: MW-4, 5, 6 and 8;

Monument 18: MW-2, 5, 6, 7 and 8;

TNM 97-04: MW-1, 7, 8, 10 and 12;

TNM97-17: MW-1, 3, 11, 12, 13, 16, 17, 18, 22, 23, 24, 25, 27 and 28;

TNM 97-18: MW-1; + E-MAIL

TNM 98-05: MW-3 and 4;

TNM 98-05A: MW-5, 6, 7 and 8;

SPS-11: MW-2, 3, 13, 15, 18, 19, 20, 21, 22, 25, 27, 30 and 31. + E-MAIL

(#10)
```

As additional monitor wells meet the eight consecutive monitoring events requirement with concentrations below regulatory standards we will formally request that they too be sampled on an annual basis.

. DRAFT

Please contact me with any questions you have concerning ETGI's proposed groundwater sampling schedule at these sites.

Sincerely;

Robert B. Edison Geologist / Senior Project Manager ETGI, Hobbs, New Mexico

(505) 397-4882 office phone (505) 631-2974 cell (505) 397-4701 fax From: Robert Eidson [reidson@etgi.cc] Sent: Tuesday, April 27, 2004 10:53 AM

To: Ed Martin

Subject: Groundwater sampling frequency letter

Ed:

The letter is attached for your reference.

Tabulated analytical results are included in all of the Annual Groundwater Monitoring reports. The Figure 3's should also be helpful in determining sampling frequency changes. Of those sites which show only seven consecutive quarters of acceptable groundwater sampling results, I checked the first quarter results of this year to meet the requirement (8). All wells will continue to be gauged during each sampling event.

At the Darr Angell 1 site (AP-07) we would like to sample monitor wells MW-4, 7, 11, 15, 16, 19 and 20 annually. At the Darr Angell 2 site (AP-07) we would like to sample monitor wells MW-1, 3, 4, 5, 6, 7, 8, 9 and 10 annually. At the Darr Angell 4 site (AP-07) we would like to sample monitor wells MW-1, 2, 4, 5, 7, 9 and 12 annually.

Additionally, we would like to add the following monitor wells to the list shown on the attached letter:

At **TNM 97-18 (AP-13)** monitor wells MW-8, 9, 11, 12, 13, 14, 15, 16, 19, 20, 21, 22, 26, 28, 29 and 30. and SPS-11.

At **SPS-11** monitor wells MW-10 and MW-19.

I will send the corresponding maps in groups to speed transmission and delivery.

Sincerely, Robert B. Eidson Geologist / Sr. Project Manager ETGI Hobbs, New Mexico 505-397-4882 office 505-397-4701 fax

505-631-2974 cell

This email has been scanned by the MessageLabs Email Security System. For more information please visit http://www.messagelabs.com/email



AP-15

Dianne Seefried
Site Manager
Risk Management & Remediation

Threadneedle Building 600 North Dairy Ashford Houston, TX 77079-1175 phone 832.379.6425 fax 425-977-1010 f.dianne.seefried@conocophillips.com

March 30, 2004

Mr. Bill Olsen
Oil Conservation Division
New Mexico Energy, Minerals and Natural Resources Department
1220 South St. Francis Dr.
Santa Fe, NM 87504

RE: ANNUAL MONITORING, OPERATION AND MAINTENANCE REPORT ConocoPhillips East Hobbs Junction Hobbs, Lea County, New Mexico

Dear Mr. Olsen:

Pursuant to operations and monitoring requirements for the East Hobbs Junction remediation site, please find one copy of the above referenced report for your review and concurrence. This report presents an annual summary of all site activities performed from May 2003 through February 2004 relating to the operation, maintenance and monitoring of the remediation system, quarterly groundwater monitoring, sampling and analyses, and disposal of accumulated wastes.

If you have any questions or comments, please contact either myself at the above listed number or Greg W. Pope with Maxim Technologies at (432) 686-8081.

Sincerely,

Dianne Seefried Site Manager

Risk Management and Remediation

Drame SV2

ConocoPhillips

cc: w/ attachment

Chris Williams, NMOCD, Hobbs, NM Greg Pope, Maxim, Midland, TX

Olson, William

AP-15

From: Chris Higgins [chiggins@higgins-and-associates.com]

Sent: Monday, May 19, 2003 2:55 PM

To: wolson@state.nm.us

Subject: Phillips NM1-1 and East Hobbs Annual reports

Bill, as per our telephone conversation last week, the new due date for the annual reports for the referenced facilities will be May 30th. The time period covered by these reports was extended through April 2003 so that the data in the report included both system installation and startup to give OCD a clearer picture of site activities. Thank you again for the extension.

Chris Higgins

STATE OF NEW MEXICO ENERGY, MINERALS, AND NATURAL RESOURCES DEPARTMENT OIL CONSERVATION DIVISION

IN THE MATTER OF THE HEARING CALLED BY THE OIL CONSERVATION DIVISION FOR THE PURPOSE OF CONSIDERING:

> CASE NO. 12759 ORDER NO. R-11715

APPLICATION OF PHILLIPS PIPE LINE COMPANY TO APPROVE ABATEMENT PLANS FOR LINE NM-1-1 SITE AND EAST HOBBS JUNCTION SITE, LEA COUNTY, NEW MEXICO.

ORDER OF THE DIVISION

BY THE DIVISION:

This case came on for hearing at 8:15 a.m. on November 1, 2001, at Santa Fe, New Mexico, before Examiner David R. Catanach.

NOW, on this <u>25th</u> day of January, 2002, the Division Director, having considered the testimony, the record, and the recommendations of the Examiner,

FINDS THAT:

- (1) Due public notice has been given and the Division has jurisdiction of this case and its subject matter.
- (2) Phillips Pipe Line Company initially made application to the Division on April 6, 2001 for administrative approval of its Stage 2 Abatement Plan for remediation of soil and ground water contamination relating to a crude oil pipeline spill at its NM-1-1 site located in Unit N of Section 9, Township 19 South, Range 38 East, NMPM, Lea County, New Mexico.
- (3) Phillips Pipe Line Company also initially made application to the Division on March 7, 2001 for administrative approval of its Stage 2 Abatement Plan for remediation of soil and ground water contamination relating to a crude oil pipeline spill at its East Hobbs Junction site located in Unit N of Section 8, Township 19 South, Range 38 East, NMPM, Lea County, New Mexico.
- (4) Pursuant to an objection to the above-described applications filed by Mr. William F. McNeill on or about July 19, 2001, these applications were set to hearing.

- (5) Prior to the hearing on November 1, 2001, the Division was made aware that Phillips Pipe Line Company had reached a tentative agreement with Mr. William F. McNeill whereby the objection to these applications would be withdrawn.
 - This case was subsequently dismissed at the November 1, 2001 hearing. (6)
- On January 23, 2002, the Division received a formal request from Mr. William F. McNeill requesting that this case be dismissed.
- (8) Pursuant to the request by Mr. William F. McNeill, Case No. 12759 is hereby dismissed.

IT IS THEREFORE ORDERED THAT:

Case No. 12759 is hereby dismissed.

DONE at Santa Fe, New Mexico, on the day and year hereinabove designated.



SEAL

STATE OF NEW MEXICO OIL CONSERVATION DIVISION

Tori Wrotenberg



Law Offices of $James\ \mathcal{P}.\ \mathcal{L}yle,\ \mathcal{P}.C.$



James P. Lyle, Esquire Judith M. Seff, Paralegal

January 22, 2002

David Catanach, Examiner New Mexico Oil Conservation Division 1220 South St Francis Dr. Santa Fe, NM 87505

RE: Division Case No. 12759 - Phillips Pipe Line Company

Dear Mr. Catanach:

Please accept this letter as formal acknowledgment that the settlement with Phillips Pipe Line Company has been finalized. The McNeills are formally dismissing this case, based on the representations and promises received from and on behalf of Phillips that as the remediation work progresses, the McNeills will be compensated for all excavated materials at the rates set forth in the settlement agreement.

Very truly yours,

LAW OFFICES OF JAMES P. LYLE

James P. Ly

cc: Gary Larson, Esq. Mr. Bill McNeill



NEW MEXICO ENERGY, MINERALS and NETURAL RESOURCES DEPARTMENT

GARY E. JOHNSON
Governor
Jennifer A. Salisbury
Cabinet Secretary

Lori Wrotenbery
Director
Oil Conservation Division

November 16, 2001

Mr. James P. Lyle Law Offices of James P. Lyle, P.C. 1904 Rio Grande Blvd. NW Albuquerque, New Mexico 88104

Re:

Division Case No. 12759

Phillips Pipe Line Company

Dear Mr. Lyle:

As per our phone conversation on November 16, 2001 regarding the disposition of Case No. 12759, which was heard by the Division on November 1, 2000 (Oil Conservation Division's Docket No. 35-01), following is a summary of our agreement:

- (1) On the advice of Mr. Bill Olson, Environmental Bureau, Oil Conservation Division, this case was dismissed at the November 1, 2001 hearing;
- (2) A letter from you formally dismissing the case is necessary in order to complete the record; and
- (3) A letter from you dismissing the case will be forthcoming as soon as the settlement agreement with Phillips Pipe Line Company is finalized.

Thank you for your assistance in this matter. If you have any questions, please contact me at (505) 476-3466.

Sincerely,

David Catanach

Examiner

Xc: Case File-12759

August 9, 2001

Mr. James P. Lyle Law Offices of James P. Lyle, P.C. 1904 Rio Grande Blvd. NW Albuquerque, NM 87104

Re: Phillips Pipeline Company

Stage II Abatement Plan for Groundwater AP10 and AP15

Line NM 1-1 Site and East Hobbs Junction Site

Dear Mr. Lyle:

We are in receipt of your letter of July 19, 2001 directed to Roger Anderson.

Please be advised that hearings will be set with reference to approval of both of the captioned abatement plans. At that time you will have the opportunity to address and present evidence regarding your client's concern in the matter.

Very truly yours,

David K. Brooks Assistant General Counsel



Law Offices of James P. Lyle, P.C. DN

01 JUL 27 PH 1: 12

July 19, 2001

Mr. Roger Anderson c/o New Mexico Oil Conservation Division 2040 South Pacheco Santa Fe, NM 87505

RE: Stage II Abatement Plan For Groundwater Abatement Plan AP10 & AP15

Line NM-1-1 Site and East Hobbs Junction Site

Phillips Pipe Line Company

Hobbs, New Mexico

Dear Mr. Anderson:

This is in response to your July 9, 2001 letter to Mr. McNeill. Please accept this as a formal request for hearing regarding the OCD's announced intention to approve the Stage II Abatement Plan.

Your letter to Mr. McNeill asks that our specific objections and concerns be presented with this request. These have already been submitted to the OCD on September 12, 2000. To date we have received no response whatsoever to any of these objections. At the hearing, we will present technical testimony regarding the objections previously submitted. We will also present testimony regarding the economic impact that the McNeill Ranch will sustain if the source of this contamination is allowed to remain in place while Phillips attempts bio-vent remediation.

If any portion of this request is incomplete or insufficient, please let me know immediately so that I can correct it.

Very truly yours,

LAW OFFICES OF JAMES P. LYLE, P.C.

James P. Lyle

JPL/jms

cc: William F. McNeill



State of New Mexico ENERGY INERALS and NATURAL RESOURCE Santa Fe, New Mexico 87505




MEMORANDUM OF MEETING OR CONVERSATION

Telephone Personal	Time 1320	9	Date 7/17/01
Originating Party			Other Parties
Bill McNeill - Landon	No.	Bill	Mon - Prironment Bire
Subject			
Phillips - East Hob	bs Junction	in (4P-15)
Discussion		/ ,	
He seciend Och's,	secent letter	stating	that Style 2 plan
	gppovable	and as	king it he still wants a
housing on the	olen	1	\ - A - A - A - A - A - A - A - A - A -
/ V/ / // //	medication p	1	
- doesn't believe that	Plan (insita	1	$(1)^{\prime} \perp$
- remarkation will 7			to on his land.
- doesn't account to	- economic	Impro	s An his land.
Conclusions or Agreements			
He is yousidering regul	jesting a h	earing	on the mater
by the 7/27 double	'ne		
			· /7
OCD Hobhs	Sig	ned 7	al Oly
UCD MADAS	1		



Proof of Public Notice Stage 2 Abatement Plan Ground Water Abatement Plan AP-15 East Hobbs Junction Site Phillips Pipe Line Company



Mr. Bill Olson New Mexico Oil Conservation Division 1220 South St. Francis Drive Santa Fe, NM 87505

Dear Mr. Olson:

Phillips Pipe Line Company has enclosed copies of the following documents relating to the Public Notification for the Stage 2 Abatement Plan for a crude oil release that occurred near Hobbs, New Mexico in Lea County on March 23, 1999:

- For compliance with 19.G.1.a, an affidavit for the mailing of the Public Notice via the USPS to surface owners within one mile of the leak site.
- For compliance with 19.G.1.b, 19.G.1.c, and 19.G.1.d, an affidavit for the mailing of the Public Notice via the USPS to the county commissioner, the appropriate city officials, and those persons identified by the OCD as provided by diskette.
- For compliance with 19.G.1.e, an affidavit for the mailing of the Public Notice via USPS Certified Mail to the New Mexico Trustee for Natural Resources. A copy of the return receipt is attached for Charles De Saillan and William Turner.
- Copies of the "Affidavit of Publication"s from the Lovington Daily Leader, the Albuquerque Journal, and the Hobbs News Sun.
- Copies of the maps of surface owners within a one-mile radius of the leak site.

PPL wishes to implement the proposed Plan as soon as possible.

If you need more information regarding the attached documentation or the proposed Plan, please contact me at 918-661-3557 or leave a voice mail at 918-232-1507.

Sincerely,

Anthony "Tony" C. Walker Phillips Pipe Line Company Staff Environmental Representative

3 B10 Adams Building

ACW: CvrLtrProofOfPublication.doc

cc: Chris Williams
New Mexico Oil Conservation Division
District 1
1625 N. French Drive
Hobbs, NM 88240

AFFIDAVIT OF ANTHONY C. WALKER

STATE OF OKLAHOMA)
)SS
COUNTY OF WASHINGTON)

ANTHONY C. WALKER, of lawful age, being first duly sworn, deposes and states:

I, Anthony C. Walker, a representative of Phillips Pipe Line Company, do hereby certify that on the 15th day of February, 2001, I mailed, via U. S. Postal Service, a true and correct copy of the attached Notice of Publication, State of New Mexico. Energy, Mineral and Natural Resources Department Oil Conservation Division, to the persons as set out below, whose addresses are contained on the attachments.

Harbison-Fisher Sales Co GPM Gas Corporation Jarrel Services, Inc. Altura Energy Ltd. - Thomas A. Clifton, Cactus Drilling Corp. Bobby Tuggle Kenneth J. Boerner - C/O Russell Boerner Kenneth J Boerner /irgil E Boyce Brunson, Inc. - Nolan H. Brunson General Welding Supply, Inc. Hobbs Iron & Metal, Inc Kathy A. Wilson Hill Engine, Inc Sandra N. Hill Babcock Equipment Co. Lea County Gregg Fulfer
Patterson Drilling Company - C/O Jimmy G. Myska Day Family Partnership Bertha Boerner Corresion Ltd. Billy Joe Smith John Paul Pate Mewbourne Special Trust West Marland Used Furniture Charles D. Cline Pedro Octavio Jara, Jr Sim H. Levy Alturo Martinez Jesus G. Martinez - dba J & R Goodies Texaco Exploration & Prod. Co. Dept - 1941 American National Red Cross Dee A. Cochran Lany Kent Gray Carole Lynn Luck Aurelio Castillo Shell Pipeline Corp. - Property Tax Dept Samaria Petecostal Church M. Olene Boyd

H M Ramirez - Bus Co. Jacob Christopher Franks Lawrence B. Cline Mickey D. Welborn Johnny Alton Savell Amkco Ltd. Co. Janice Vann Green Mack B. Dunn Harold J. Hanners J R Franks Bernard Leo Rodgers Marion M Lakins Bob Kirkham Katherine Hamilton Banta Oiffield Services Randall D. Holladay Cayetano Hernandez Wilton Williams Nettie Rose Dudley Jimmie Sue Lakins The Western Trust James H. Lofland David lett Antonio Garcia Chloe L Mathews Kathey J. Mathews John W Franklin Franklin Mc Andrew Eldon R. Pierce Myrtle Baughn Sanford Martha B. Magailanez David Sebastian Ruth Isreal Michael Stinson Damascus Land Company J W Tipps James D. Jones Willie E Williams Harold Dean Wilson Wilma J. Black Linda Marie Neety

Unifirm Holdings, LP - Tax Dept Weldon Lad Teague W L Shirley Michael R. Strieg Wilda Boyd Frier Curley's Inspection Service - C/O ICO Corporation AJAX Repair & Supply Rotary Wireline Service Tony P. Castillo Bobby V. Munoz Curtis Machine Shop Harry A. Anderson B D Berry Dallas Pottinger S & S Limited Partnership John D. Stinson, Sr James H. Bizzell Robert A. Glasspoole et al. Alice Goins B & M Service Company Liberto Padilla Brown Well Service & Supply Sweatt Contraction Co. - C/O Robert D. Silcott Kenneth K Phillips M R Collins NM State Hwy & Trans Dept Antonio Davila Clinton Mitchell Irvin G W Grimes David Pratt R K W Rental Supply Lee E. Howell Jose Perez H L Harrington Marion C. Hightower, Jr. Marcelo R. Baeza City of Hobbs Dairell L. Bock Cobra Industries Inc. - Key Energy Services Clarence Massey Thomas Manes

Mary K. Miles Waymond D. Smith Liberto Ruiz Padilla Raul Puebla Leslie Leon Sharp Charles Ray Oldaker Theima Phillips Earlene Morris Lee M. Roberts Fred W. Smith Jewel Roberts Lowell G. Swift Charles D. Lankford Wilms Castleman Roja Makarem Agustin Chimacero Cindy Harvill T C Mc Gill TOMSCO, LLC Nadim Waldine Wesley Merrell Williams Rosatva Davila Falcon X-Pert Well Service, Inc Stephen M. Whittaker Lowell G Swift Conley Walden Joe B Luker Billy Johnson Jim C. Mabiy Dainel Keith Hall Donald L Mills H W Dusty Smart W D Staggs V R Jones Southwestern Public Service Carole Lynn Luck Dec A. Cochran William F Me Neill et al William F Me Neill Aftura Energy Ltd - Thomas A. Cirlion-Tax Rep.

Further Affiant sayeth not.

TA PUBLIC

A (P. O

Anthony C. Walker
3B10 Adams Bldg.
Bartlesville, OK 74004

My Comm. Exp. September 18, 2004

Charlotte G. Perry Notary Public

Elliott & Waldron Certificate No. 01-151-C

Uncertified listing of Surface Owners according to the Lea County Assessors Office

SECTION 4, TOWNSHIP 19 SOUTH, RANGE 38 EAST

Harbison-Fisher Sales Co.	P.O. Box 11426	Fort Worth, TX 76110
GPM Gas Corporation Property Tax Dept.	P.O. Box 358	Borger, TX 79008
Jarrel Services, Inc.	P.O. Box 1230	Hobbs, NM 88240
Altura Energy Ltd. Thomas A. Clifton, Tax Rep	500 W. Texas, Suite 1225	Midland, TX 79701
Cactus Drilling Corp.	PO. Box 489	Seagoville, TX 75159
Bobby Tuggle	1123 S. Cecil	Hobbs, NM 88240
Kenneth J. Boerner C/O Russell Boerner	1151 W. Marland	Hobbs, NM 88240
Kenneth J. Boerner	2014 W. Orangewood	Phoenix, AZ 85021
Virgil E. Boyce	1844 S. Hastee St. #48	Anaheim, CA 92802
Brunson, Inc. Nolan H. Brunson	P.O. Box 2390	Hobbs, NM 88241
General Welding Supply, Inc.	P.O. Box 1196	Hobbs, NM 88240
Hobbs Iron & Metal, Inc.	P.O. Box 2007	Hobbs, NM 88240
Kathy A. Wilson	8902 San Juan	Hobbs, NM 82840
Hill Engine, Inc.	Box 799	Hobbs, NM 88241
Sandra N. Hill	711 W. Cielo	Hobbs, NM 88240
Babcock Equipment Co.	P.O. Box 1543	Hobbs, NM 88241
Lea County	100 North Main Suite 4	Lovington, NM 88260
Gregg Fulfer	P.O. Box 578	Jal, NM 88252
Patterson Drilling Company C/O Jimmy G. Myska	P.O. box 246	Richmond, TX 77406
Day Family Partnership	4017 88 th St.	Lubbock, TX 79423

Bertha Boerner	P.O. Box 1064	Hobbs, NM 88241
Corrosion Ltd.	P.O. Box 5096	Hobbs, NM 88240
Billy Joe Smith	1007 S. Grimes	Hobbs, NM 88240
John Paul Pate	Rt 2 Box 263 BB	Colorado City, TX 79512
Mewbourne Special Trust Tax Management Group	1200 Walnut Hill Lane, St. 1800	Irving, TX 75038
West Marland Used Furniture	1407 E. Skelly	Hobbs, NM 88240
Charles D. Cline	P.O. Box 1110	Hobbs, NM 88241
Pedro Octavio Jara, Jr.	219 S. Coleman	Hobbs, NM 88240
Sim H. Levy	401 S. Turner	Hobbs, NM 88240

SECTION 5, TOWNSHIP 19 SOUTH, RANGE 38 EAST

Arturo Martinez	724 S. Carlton	Hobbs, NM 88240
Jesus G. Martinez, dba J & R Goodies	2127 Steven Dr.	Hobbs, NM 88240
D A Cochran	Box 145	Hobbs, NM 88240
Texaco Exploration & Prod. Co. Dept - 1941	P.O. Box 1404	Houston, TX 77251
American National Red Cross	National Headquarters	Washington, DC 20006
Dee A. Cochran	Box 145	Hobbs, NM 88241
Larry Kent Gray	3323 Sandridge	Hobbs, NM 88240
Carole Lynn Luck	P.O. Box 186	Hobbs, NM 88240
Aurelio Castillo	906 S. Asher	Hobbs, NM 88240
Shell Pipeline Corp. Property Tax Dept.	P.O. Box 4369	Houston, TX 77210
David L. Gideon	2903 W. Marland	Hobbs, NM 88240
Samaria Petecostal Church	823 W. Dunnam	Hobbs, NM 88240
M. Olene Boyd	615 S. Gibbs	Hobbs, NM 88240

H M Ramirez Bus Co.	716 E. Sanger	Hobbs, NM 88240
Jacob Christopher Franks	1117 S. Asher	Hobbs, NM 88240
Lawrence B. Cline	1421 E. Park	Hobbs, NM 88240
Mickey D. Welborn	P.O. Box 2735	Hobbs, NM 88241
Johnny Alton Savell	501 W. Castle	Hobbs, NM 88240
Amkco Ltd. Co.	2902 W. Marland	Hobbs, NM 88240
Janice Vann Green	P.O. Box 522	Hobbs, NM 88240
Mack B. Dunn	901 S. Gibbs	Hobbs, NM 88240
Harold J. Hanners	P.O. Box 281	Marionville, MO 80202
J R Franks	122 Rachel Drive	Lovington, NM 88260
Bernard Leo Rodgers	829 Asher Rd.	Hobbs, NM 88240
Marion M. Lakins	800 Cochiti	Hobbs, NM 88240
Bob Kirkham	716 Asher Rd.	Hobbs, NM 88240
Katherine Hamilton	615 E. Yucca	Hobbs, NM 88240
Banta Oilfield Services	P.O. Box 1706	Hobbs, NM 88241
Randall D. Holladay	10418 N. Knowles Rd.	Hobbs, NM 88240
Cayetano Hernandez	716 S. Carleton	Hobbs, NM 88240
Wilton Williams	810 S. Asher Rd.	Hobbs, NM 88240
Nettie Rose Dudley	2903 W. Marland	Hobbs, NM 88240
Jimmie Sue Lakins	818 S. Gibbs Rd.	Hobbs, NM 88240
The Western Trust	P.O. Box 762	Hobbs, NM 88241
James H. Lofland	801 S. Asher	Hobbs, NM 88240
David Jett	629 Carlton	Hobbs, NM 88240
Antonio Garcia	617 E. Lea St.	Hobbs, NM 88240
Chloe L. Mathews	718 S. Gibbs Dr.	Hobbs, NM 88240
Kathey J. Mathews	723 S. Gibbs	Hobbs, NM 88240
John W. Franklin	1418 Paige	Hobbs, NM 88240

Franklin Mc Andrew	718 S. Asher	Hobbs, NM 88240
Eldon R. Pierce	728 S. Gibbs	Hobbs, NM 88240
Myrtle Baughn Sanford	2915 W. Marland	Hobbs, NM 88240
Martha E. Magallanez	P.O. Box 532	Hobbs, NM 88240
David Sebastian	P.O. Box 313	Sundown, TX 79372
Ruth Isreal	1503 Catherine Dr.	Hobbs, NM 88240
Michael Stinson	P.O. Box 354	Floyd, VA 24091
Damascus Land Company	P.O. Box 887	Hobbs, NM 88240
J W Tipps	822 S. Gibbs	Hobbs, NM 88240
James D. Jones	1007 S. Gibbs	Hobbs, NM 88240
Willie E. Willliams	227 Blanco	Hobbs, NM 88240
Harold Dean Wilson	1006 W. Scharbauer	Hobbs, NM 88240
Jesse R. Tovar	717 Gibbs	Hobbs, NM 88240
Wilma J. Black	P.O. Box 1601	Hobbs, NM 88240
Linda Marie Neely	908 Nambe St.	Hobbs, NM 88240
Unifirst Holdings, LP Tax Dept	68 Jonspin Rd.	Wlmington, MA 01887
Weldon Lad Teague	816 S. Carlton	Hobbs, NM 88240
W L Shirley	615 S. Asher	Hobbs, NM 88240
Michael R. Striegl	927 S. Gibbs	Hobbs, NM 88240
Wilda Boyd Frier	700 S. Gibbs	Hobbs, NM 88240
Curley's Inspection Service C/O ICO Corporation	11490 Westheimer, Suite 1000	Houston, TX 77077
AJAX Repair & Supply	P.O. Box 475	Hobbs, NM 88241
Rotary Wireline Service	P.O. Box 2735	Hobbs, NM 88241
Tony P. Castillo	918 Asher	Hobbs, NM 88240
Bobby V. Munoz	7410 Plainfield Dr.	Hobbs, NM 88240
Curtis Machine Shop	P.O. Box 1374	Hobbs, NM 88241
		· · · · · · · · · · · · · · · · · · ·

•

v'

Harry A. Anderson	817 S. Carlton	Hobbs, NM 88240
E D Berry	2662 Derbyshire Rd.	Maitland, FL 32751

♥'

D.11 D.44.	1401 B' 1 Y' ' ' ' '	111 377 7 000 1 0
Dallas Pottinger	1421 Pinnacle View Dr. NE	Albuquerque, NM 87112
S & S Limited Partnership	2705 W. County Rd.	Hobbs, NM 88240
John D. Stinson, Sr.	3415 W. Midwest	Hobbs, NM 88240
James H. Bizzell	58-R-3937	Farmington, NM 87401
Robert A. Glasspoole et al	406 NE Street	Seymour, TX 76380
Alice Goins	2523 W. Humble St.	Hobbs, NM 88240
B & M Service Company	P.O. Box 10190	Midland, TX 79702
Liberto Padilla	1205 S. Edwards	Hobbs, NM 88240
Brown Well Service & Supply	2209 Ventura Ave.	Odessa, TX 79763
Sweatt Contruction Co. C/O Robert D. Silcott	324 Spanish Spur	Fallbrook, CA 92028
Kenneth K. Phillips	1302 S. Linam	Hobbs, NM 88240
M R Collins	2518 W. Texas	Hobbs, NM 88240
NM State Hwy & Trans Dept	P.O. Box 1149	Santa Fe, NM 87504
Antonio Davila	2613 W. Humble	Hobbs, NM 88240
Clinton Mitchell Irvin	1531 Katy Lane	Hobbs, NM 88240
G W Grimes	2528 W. Midwest	Hobbs, NM 88240
David Pratt	810 Texaco	Hobbs, NM 88240
R K W Rental Supply	1907 N. Cielo	Hobbs, NM 88240
Lee E. Howell	1113 Hovey St.	Bridgeport, TX 76426
Jose Perez	2510 W. Midwest	Hobbs, NM 88240
H L Harrington	922 S. Texico	Hobbs, NM 88240
Marion C. Hightower, Jr.	Box 2607	Hobbs, NM 88241
Marcelo R. Baeza	2529 W. Humble	Hobbs, NM 88240

City of Hobbs	300 N. Turner	Hobbs, NM 88240
Darrell L. Bock	P.O. Box 732	Hobbs, NM 88241
Cobra Industries Inc. Key Energy Services	P.O. Box 10190	Midland, TX 79702
Clarence Massey	Box 301	Tatum, NM 88267
Thomas Manes	1103 S. Edwards	Hobbs, NM 88240
GR Bowen	408 E. Greenacres	Hobbs, NM 88240
Mary K. Miles	1309 N. Cochran	Hobbs, NM 88240
Waymond D. Smith	1200 Carver Rd.	Las Cruces, NM 88005
Liberto Ruiz Padilla	1205 S. Edwards	Hobbs, NM 88240
Raul Puebla	902 S. Texaco St.	Hobbs, NM 88240
Leslie Leon Sharp	2505 W. Midwest	Hobbs, NM 88240
Charles Ray Oldaker	Box 1274	Hobbs, NM 88241
Thelma Phillips	808 Texico Rd.	Hobbs, NM 88240
Earlene Morris	2604 W. Texas	Hobbs, NM 88240
Lee M. Roberts	P.O. Box 356	Hobbs, NM 88240
Fred W. Smith	1102 Texaco Rd.	Hobbs, NM 88240
Jewel Roberts	710 S. Rash	Hobbs, NM 88240
Lowell G. Swift	P.O. Box 564	Hobbs, NM 88240
Charles D. Lankford	209 E. Gypsy	Hobbs, NM 88240
Wilma Castleman	1807 S. Turner	Hobbs, NM 88240
Raja Makarem	P.O. Box 7657	Ruidoso, NM 88355
Agustin Chumacero	2626 W. Midwest	Hobbs, NM 88240
Cindy Harvill	2601 W. Marland	Hobbs, NM 88240
T C Mc Gill	821 S. Rash	Hobbs, NM 88240
TOMSCO, LLC	P.O. Box 660	Artesia, NM 88211
Nadim Waldine	2201 W. Marland	Hobbs, NM 88240

i

Wesley Merrell Williams	810 Ponderosa	Hobbs, NM 88240
Rosalva Davila Falcon	2613 W. Humble	Hobbs, NM 88240
X-Pert Well Service, Inc.	P.O. Box 10190	Midland, TX 79702
Stephen M. Whittaker	522 E. Lea	Hobbs, NM 88240
Lowell G. Swift	P.O. Box 564	Hobbs, NM 88240
Conley Walden	2810 W. Humble	Hobbs, NM 88240
Joe B. Luker	3902 E. Bender St.	Hobbs, NM 88240
Billy Johnson	2726 E. Stanolind Rd.	Hobbs, NM 88240
Jim C. Mabry	P.O. Box 752	Hobbs, NM 88241
Dairrel Keith Hall	2956 Country Rd 216	Breckenridge, TX 76424
Donald L. Mills	1701 S. Houston	Hobbs, NM 88240
H W Dusty Smart	2109 E. Castleberry Road	Artesia, NM 88210
W D Staggs	P.O. Box 1496	Hobbs, NM 88241

SECTION 6, TOWNSHIP 19 SOUTH, RANGE 38 EAST

V R Jones	Star Route A Box 440	Hobbs, NM 88240
Southwestern Public Service	P.O. Box 1261	Amarillo, TX 79170

SECTION 7, TOWNSHIP 19 SOUTH, RANGE 38 EAST

	,			
-	Carala I ymn I yalr	P.O. Box 186	Hobbs, NM 88240	
	Carole Lynn Luck	P.O. DOX 100	10005, NW 00240	

SECTION 8, TOWNSHIP 19 SOUTH, RANGE 38 EAST

Dee A. Cochran	P.O. Box 145	Hobbs, NM 88241
William F. Mc Neill et al	P.O. Box 1058	Hobbs, NM 88241

SECTION 9, TOWNSHIP 19 SOUTH, RANGE 38 EAST

William F. Mc Neill	P.O. Box 1058	Hobbs, NM 88241
Altura Energy Ltd Thomas A. Clifton-Tax Rep	500 W. Texas Suite 1225	Midland, TX 79701

AFFIDAVIT OF ANTHONY C. WALKER

STATE OF OKLAHOMA)
)SS
COUNTY OF WASHINGTON)

ANTHONY C. WALKER, of lawful age, being first duly sworn, deposes and states:

I, Anthony C. Walker, a representative of Phillips Pipe Line Company, do hereby certify that on the 16th day of November, 2001, I mailed, via U. S. Postal Service, a true and correct copy of the attached Notice of Publication, State of New Mexico. Energy, Mineral and Natural Resources Department Oil Conservation Division, to the persons as set out below, whose addresses are contained on the attachments.

Lea County Commissioner - Dennis Holmberg Hobbs City Manager - Bo Thomas State Land Office- Hobbs District Chris Shuey Director - State Parks & Recreation Marcia Simmons - KOAT-RV Dr. Jay Sorenson Bob Steele Westinghouse Electric Corp. George Vlahos Lee Wilson & Associates Secretary - New Mexico Env. Dept. Thomas Kellahin Director - Dept. of Game & Fish Jackie Jennings Olson Plunk Soil & Water Conservation Bureau New Mexico Dept. of Agriculture Agri. Programs and Res. Div. Environmental Affairs

Public Service Company of NM Governor - Pueblo of Laguna State Engineer - Water Res. Div. State Director - Bur. of Land Mgmt NM Citizens - Clean Air & Water William F. Carr NM Municipal League Jay Lazarus Director - Water Resources Dept. NM Water Well Association Field Supervisor - USF&WS Patricia A. D'Andrea Bruce S. Garber Mike Matush Science Applications, Inc. Dr. Harry Bishara Director - Alb. Env. Health Dept. John Draper Perry Pearce Lynn Brandvold

Kay Grotbeck Jeanne Haffen Richard P. Chagnon Regional Forester - USFS Reg. Off Director - Colorado River Comm of Nevada Gerald R. Zimmerman Director - Division of Water Quality Jack A. Barnett Colorado River Basin Ctrl. Forum Chief - Groundwater Bureau Chief - Hazardous Waste Bureau Thomas W. Merlan Chester Rail Ken Marsh - Controlled Recovery Inc. Colin Adams - Public Service Company of NM Devon E. Jereinovic - International Technology Corp. NM Oil & Gas Association Leu Oyenque - The Tewa Company William Tumer - New Mexico Trustee for Nat. Res. e/o American Ground Water Cons.

Further Affiant sayeth not.

Anthony C. Walker 3B10 Adams Bldg. Bartlesville, OK 74004

Subscribed and sworn to before me on this 19⁴⁴ day of February 2001.

Charlotte a Perry Notary Public

My Comm. Exp. September 18, 2004

Name	Address	City
Lea County Commissioner Dennis Holmberg Suite 4	100 N. Main	Lovington, NM 88260
Hobbs City Manager Bo Thomas	300 N. Turner	Hobbs, NM 88240

į

ł

1

Name	Address	City
State Land Office Hobbs District	3830 North Grimes Suite C	Hobbs, NM 88240
Chris Shuey Southwest Res. & Inf. Center	P. O. Box 4524	Albuquerque, N.M. 87106
Director State Parks & Recreation	Villagra Building	Santa Fe, N.M. 87503
Marcia Simmons KOAT-RV	3801 Carlisle NE	Albuquerque, N.M. 87108
Dr. Jay Sorenson	2800 Charleston NE	Albuqurque, N.M. 87110
Bob Steele Land & Mineral Resources	P. O. Box 194	Laguna, N.M. 87026
Westinghouse Electric Corp. Manager - Uranium Resources Div.	P. O. Box 355	Pittsburg, P.A. 15230
George Vlahos Sierra Club	212 Tulane SE	Albuquerque, N.M. 87106
Lee Wilson & Associates	P. O. Box 931	Santa Fe, N.M. 87501
Secretary New Mexico Env. Dept.	P. O. Box 26110	Santa Fe, NM 87504
Thomas Kellahin Kellahin & Kellahin	P. O. Box 2265	Santa Fe, NM 87501
Director Department of Game & Fish	Villagra Building	Santa Fe, NM 87503
Jackie Jennings Core Laboratories, Inc.	10703 E. Bethany Drive	Aurora, CO 80014
Olson Plunk Southwestern Public Service	P. O. Box 1261	Amarillo, TX 79170
Soil & Water Conservation Bureau New Mexico Dept. of Agriculture Agri. Programs and Res. Div.	Box 30005/APR	Las Cruces, NM 88003-8005
Environmental Affairs Public Service Company of NM	P. O. Box 2267	Albuquerque, NM 87103
Governor Pueblo of Laguna	P. O. Box 194	Laguna, NM 87026
State Engineer Water Resources Division	Bataan Building	Santa Fe, NM 87503
State Director Bureau of Land Management	P. O. Box 27115	Santa Fe, NM 87502-0115
NM Citizens - Clean Air & Water John Bartlit, Chairman	113 Monte Ray Dr., North	Los Alamos, NM 87544
William F. Carr Campbell & Black	P. O. Box 2208	Santa Fe, NM 87501
NM Municipal League P. O. Box 846	1229 Paseo De Peralta	Santa Fe, NM 87501
Jay Lazarus	P. O. Box 5727	Santa Fe, NM 87502
Director Water Resources Dept.	P. O. Box 1293	Albuquerque, NM 87103
NM Water Well Association	1205 California NE	Albuquerque, NM 87110

.

i

Field Supervisor US Fish & Wildlife Service	2105 Osuna Road, Northeast	Albuquerque, NM 87113-1001
Patricia A. D'Andrea	P. O. Box 6387	Santa Fe, NM 87502
Bruce S. Garber Attorney at Law	P. O. Box 0850	Santa Fe, NM 87504-0850
Mike Matush	State Land Office Building	Santa Fe, NM 87503
Science Applications, Inc.	P. O. Box 3344	Boulder, CO 80303
Dr. Harry Bishara	P. O. Box 748	Cuba, NM 87013
Director Albuquerque Env. Health Dept.	P. O. Box 1293	Albuquerque, NM 87103
John Draper Montgomery & Andrews	P. O. Box 2307	Santa Fe, NM 87504
Perry Pearce Burlington Resources	300 Galisteo, Suite 101	Santa Fe, NM 87501
Lynn Brandvold NM Bureau of Mines & Min. Res.	NM Institute of Mining & Tech.	Socorro, NM 87801
Kay Grotbeck	RR 3, Box 109 JK	Santa Fe, NM 87505-9532
Jeanne Haffen El Paso Natural Gas	P. O. Box 1492	El Paso, TX 79978
Richard P. Chagnon Hydrologist	2825 E. Malvern Drive	Tucson, AZ 85716
Regional Forester USFS Regional Office	517 Gold Avenue SW	Albuquerque, NM 87102
Director Colorado River Comm of Nevada Suite 3100	555 East Washington Avenue	Las Vegas, NV 89158
Gerald R. Zimmerman Colorado River Board of Calif.	770 Fairmont Ave., Ste. 100	Glendale, CA 91203-1035
Director Division of Water Quality	288 North 1460 West	Salt Lake City, UT 84114
Jack A. Barnett Colorado River Basin Ctrl. Forum Suite 101	106 West 500 South	Bountiful, UT 84010
Chief Groundwater Bureau	Runnels Building	Santa Fe, NM 87504
Chief Hazardous Waste Bureau	Runnels Building	Santa Fe, NM 87504
Thomas W. Merlan, Director Villa Rivera Room 101	228 East Palace Avenue	Santa Fe, NM 87503
Chester Rail	10613 Calle De Elena NW	Albuquerque, NM 87048
Ken Marsh Controlled Recovery Inc.	P. O. Box 369	Hobbs, NM 88241
Colin Adams Environmental Counsel Public Service Company of NM	414 Silver, Southwest	Albuquerque, NM 87158
Devon E. Jercinovic International Technology Corp. Suite 700	5301 Central Avenue, N.E.	Albuquerque, NM 87108
NM Oil & Gas Association	P. O. Box 1864	Santa Fe, New Mexico 87504-1864

٠.

Len Oyenque The Tewa Company	P.O. Box 1261	San Juan Pueblo, NM 87566
William Turner New Mexico Trustee for Nat. Res. c/o American Ground Water Cons.	610 Gold St. SW, Suite 111	Albuquerque, NM 87102

.

AFFIDAVIT OF ANTHONY C. WALKER

STATE OF OKLAHOMA))SS
COUNTY OF WASHINGTON)
ANTHONY C. WALKER, o	of lawful age, being first duly swom, deposes and states:
day of February, 2001, I mailed, via true and correct copy of the attached	ive of Phillips Pipe Line Company, do hereby certify that on the 16th U.S. Postal Service – Certified Mail – Return Receipt Requested, a Notice of Publication, State of New Mexico, Energy, Mineral and Conservation Division, to the persons as set out below.
William Turner Natural Resources Trustee c/o American Ground Water Consultants 610 Gold St. SW - Suite 111 Albuquerque, NM 87102	Charles De Saillan Office of the Attorney General Environmental Enforcement Division P. O. Drawer 1508 Santa Fe, NM 87504
Further Affiant sayeth not.	
	authory C. Walk
	Anthony C! Walker
	3B10 Adams Bldg.
	Bartlesville, OK 74004
Subscribed and sworn to before me	on this <u>19</u> day of February, 2001.
	Charlotte a. Parry
	Notary Public //
My Comm. Exp: September 18,	2004
(SEAL)	
「さんごうだいなんな神経の	

	Ť
ENDERS COMPLETE THIS SECTION	COMPLETE THIS SECTION ON DELIVERY
Complete items 1, 2, and 3. Also complete item 4 if Restricted Delivery is desired. Print your name and address on the reverse so that we can return the card to you. Attach this card to the back of the mailpiece, or on the front if space permits.	A. Received by (Please Print Clearly) B. Date of Delivery C. Signature X. CLLL Addresse D. Is delivery address different tryin item 1? Yes
. Article Addressed to:	If YES, enter delivery address below:
William Turner Natural Resources Trustee 5/0 American Ground Water Consult.	
510 Gold St. SW - Suite 111 Albuquerque, NM 87102	3. Service Type Certified Mail Registered Insured Mail C.O.D.
i the second	4. Restricted Delivery? (Extra Fee)
Article Number (Copy from service label) 7001	0 0600 0026 5384 4438
	eturn Receipt 102595-99-M-1789
ENDER: COMPLETE THIS SECTION Complete items 1, 2, and 3. Also complete	COMPLETE THIS SECTION ON DELIVERY A. Received by (Please Print Clearly) B. Date of Delivery
ENDER: COMPLETE THIS SECTION Complete items 1, 2, and 3. Also complete item 4 if Restricted Delivery is desired. Print your name and address on the reverse so that we can return the card to you. Attach this card to the back of the mailpiece,	COMPLETE THIS SECTION ON DELIVERY A. Received by (Please Print Clearly) B. Date of Delivery C. Signature
ENDER: COMPLETE THIS SECTION I Complete items 1, 2, and 3. Also complete item 4 if Restricted Delivery is desired. Print your name and address on the reverse so that we can return the card to you.	COMPLETE THIS SECTION ON DELIVERY A. Received by (Please Print Clearly) B. Date of Delivery C. Signature
ENDER: COMPLETE THIS SECTION Complete items 1, 2, and 3. Also complete item 4 if Restricted Delivery is desired. Print your name and address on the reverse so that we can return the card to you. Attach this card to the back of the mailpiece, or on the front if space permits. Article Addressed to: Charles De Saillan Office of the Attorney General Environmental Enforcement Division	COMPLETE THIS SECTION ON DELIVERY A. Received by (Please Print Clearly) B. Date of Delivery C. Signature Agent Addressee D. Is delivery addresse that out for them 1? Yes
ENDER: COMPLETE THIS SECTION Complete items 1, 2, and 3. Also complete item 4 if Restricted Delivery is desired. Print your name and address on the reverse so that we can return the card to you. Attach this card to the back of the mailpiece, or on the front if space permits. Article Addressed to: Charles De Saillan Office of the Attorney General	COMPLETE THIS SECTION ON DELIVERY A. Received by (Please Print Clearly) B. Date of Delivery C. Signature X
Complete items 1, 2, and 3. Also complete item 4 if Restricted Delivery is desired. Print your name and address on the reverse so that we can return the card to you. Attach this card to the back of the mailpiece, or on the front if space permits. Article Addressed to: Charles De Saillan Office of the Attorney General Environmental Enforcement Division P. O. Drawer 1508	COMPLETE THIS SECTION ON DELIVERY A. Received by (Please Print Clearly) B. Date of Delivery C. Signature X
ENDER: COMPLETE THIS SECTION I Complete items 1, 2, and 3. Also complete item 4 if Restricted Delivery is desired. Print your name and address on the reverse so that we can return the card to you. Attach this card to the back of the mailpiece, or on the front if space permits. Article Addressed to: Charles De Saillan Office of the Attorney General Environmental Enforcement Division P. O. Drawer 1508 Santa Fe, NM 87504	COMPLETE THIS SECTION ON DELIVERY A. Received by (Please Print Clearly) B. Date of Delivery C. Signature Agent Addressee Addressee Addressee Addressee Addressee No FEB 2: 0 2001 3. Service Type Express Validity Registered FROUT Receipt for Merchandise Insured Mail C.O.D.

Affidavit of Publication

STATE OF NEW MEXICO)

() 88.

COUNTY OF LEA)

A. 1.

Joyce Clemens being first duly sworn on oath deposes and says that she is Advertisting Director of THE LOVINGTON DAILY LEADER, a daily newspaper of general paid circulation published in the English language at Lovington, Lea County, New Mexico, that said newspaper has been so published in such county continuously and uninterruptedly for a period in excess of Twenty-six (26) consecutive weeks next prior to the first publication of the notice hereto attached as hereinafter shown; and that said newspaper is in all things duly qualified to publish legal notices within the meaning of Chapter 167 of the 1937 Session Laws of the State of New Mexico.

That the notice which is hereto attached, entitled

Legal Notice

was published in a regular and entire issue of THE LOV-INGTON DAILY LEADER and not in any supplement there-

of, for one (1) day ____, beginning with the issue of _______ 22 ______ 2001 and ending with the issue

of February 22 ,2001.

And that the cost of publishing said notice is the sum of \$\\ 47.63 \qquad \text{which sum has been (Paid) as Court Costs.}

Subscribed and sworn to before me this 26th day of

February 2001

Debbie Somma

Notary Public V.ea County, New Mexico

My Coprinission Expires June 22, 2002

LEGAL NOTICE
NOTICE OF
PUBLICATION
STATE OF
NEW MEXICO
ENERGY, MINERALS
AND
NATURAL
RESQUECES
DEPARTMENT
OIL CONSERVATION
DIVISION

Notice is hereby given that pursuant to New Mexico Oil Conservation Division Regulations, the following Stage 2 Abatement Plan Proposal has been submitted to the Director of the Oil Conservation Division 1220 St. Francis Dr. Santa Fe, New Mexico 87395. Telephone (505)476-3440:

Phillips Pipe Line Company, Anthony C. Walker, Project Manager, Telephone (918) 661-3557, 3811 Adams Blog., Bartlesville, Oklahoma 79702, has submitted a Stage 2 Abatement Plan Proposal for the East Höbbs Junction Leak Site. located south of Hobbs, New Mexico in Unit N of Section 8, Township 19 South, Range 36 East, NMPM, Lea County, New Mexico, Phillips Pipe Line Company operates crude oil pipeline at the site. Phase-separated hydrocarbon has been observed on the ground water. The Stage 2 Abatement Plan Proposal presents Phillips Pipe Line Company's proposed methods for remediation of the site including ramediation, of contaminated soils, remediation of contaminated ground water: site maintenance activities, a monitoring and sampling plan for soils and ground water, preparation of regular remediation reports, and, a schedule for implementation of all remediation and monitoring activities.

Any interested person may obtain further information from the Oir Conservation Division and may submit to the Director of the Oir Conservation Division, at the address given above, written comments or a written request for a public hearing that include reasons why a hearing should be held.

The Stage 2 Abatement Plan Proposal may be viewed at the above address or at the Oil Conservation Division Hobbs District Office 1625 N. French Drive, Hobbs, New Mexico 68240, Telephone (505) 393-6161 between 8:00 a.m. and 4:00 p.m. Monday through Friday. Prior to ruling on any proposed Stage 2 Abatement Plan Proposal, the Director of the Conservation Division shall allow at least thirty (30) days after the date of publication of this notice during which written comments or a written request for a flearing may be sub-

Published in the Lovington Daily Leader February 22, 2001.

STATE OF NEW MEXICO County of Bernalillo SS

Bill Tafoya, being duly sworn, declares and says that he is Classified Advertising Manager of The Albuquerque Journal, and that this newspaper is duly qualified to publish legal notices or advertisements within the meaning of Section 3, Chapter 167, Session Laws of 1937, and that payment therefore has been made of assessed as court cost; that the notice, copy of which is hereto attached, was published in said paper in the regular daily edition, for times, the first publication being on the

Sworn and subscribed to before me, a Notary Public, in and for the County of Bernalillo and State of New Mexico this 2/2 day 7/2 of 2001.

PRICE

Statement to come at end of month

ACCOUNT NUMBER

CLA-22-A (R-1/93)



OFFICIAL SEAL Samantha Weiss

STATE OF NOTARY PHISTIC
STATE OF NOTARY PHISTIC
STATE OF NOTARY PHISTIC
MAY Confirm Samuel
MAY Confirm Samue

WWW.

NOTICE OF PUBLICATION

STATE OF NEW MEXICO ENERGY, MINERALS AND NATU-PAL RESOURCES BEFAIT MENT DIL CONSERVATION DIVISION

Molice is hereby given that pursuant terties, Market Gil Conservation Disjustion Regulations, the following State 2 Absteries to Plant Plant Proposal has been apprinted to the Director of the Cit Conservation Division, 1229 St. Francis Dr. Santa Fe. New Mexico 27505, Takephone (505) 476-3440.

Philips Pipe Line Company Anthony C. Walker, Project Manager, Telephone (#18) 551-3557, 3511 Advans Stdy, Bantasville, Oklaho

Adamo Stdy, Bantleville, Okiano, Tria 76702, Insessibilitie de State 2 Absterment Plan Proposal fin ine East Mothas Junction Leak Sits, iccutted acutin of Hobbs, New Mexico in Lorint Not Gaction 8. County New Motico in Lorint Not Section 8. Devision in 13 South States of New Motico in Lorint Not Section 8. Devision 13 South States September 19 New Motico Philips Fight Les Company operates a crude oil pipeline at the site Prisses separated hydrocation has been observed on

Sampe 3th East, Not 3th, 18 Surface, by New Mexico Philips Pipe Line Company operates a crude oil program at the site. Phase-senarated hydrocarbon has been observed in the ground water. The Stugr 2 Abatement Plan Pioposal presents Philips Ploe Line Company's proposed methods for remedation of the site including remedation of contaminated ground water, site mentionance activities: a mornior grand sompting plan for poils and ground water preparation of require remedation regular remedation of site remedation of site remedation of site of the site of the

Any interested person may patent further informatin from the Oil Conservator Division and may submit to the Oil Conservation Division and may submit to the Oil Conservation of the Oil Conservation of the Oil Conservation Division; at the address given above, with the commonts or a wiften request of a public hearing that include reasons why a hearing should be held. The Stage 2 Abatement Plan Proposal may be viewed at the above address or at this Oil Conservation Division Hobbs District Office, 1825 N. Francia Drive, 180bs, New Mexico 86240 Drive, 180bs

AFFIDAVIT OF PUBLICATION

State of New Mexico, County of Lea.

I, KATHI BEARDEN

Publisher

of the Hobbs News-Sun, a newspaper published at Hobbs, New Mexico, do solemnly sweat that the clipping attached hereto was published once a week in the regular and entire issue of said paper, and not a supplement thereof for a period.

of1	
w	eeks.
Beginning with the issue dated	
February 22	2001
and ending with the issue date	and have a dealer and the same
February 22	2001
Kathi Bearden	
Publisher Sworn and subscribed to bef	ore
2254	

February 2001

day of

Notary Public

me this

My Commission expires October 18, 2004

(Seof)..... CVP.AV F. P. P.

This newspaper is duly qualified to publish legal notices or advertisements within the meaning of Section 3, Chapter 167, Laws of 1937, and payment of fees for said publication has been made.

LEGAL NOTICE PEDICARY 22, 2001 STATE OF NEW MEXICO ENERGY, MINERALS AND NATURAL RESOURCES DEPARTMENT OIL CONSERVATION DIVISION

Notice is hereby given that pursuant to New Mexico Oil Conservation Division Regulations, the following Stage 2 Abatement Plan Proposal has been schmitted to the Director of the Oil Conservation Division, 1220 St. Frencis Dr., Santa Fe, New Mexico 87505, Telephone (505) 476-3440.

Phillips Pipe Line Company, Anthony C. Walker, Project Manager, Telephone (918) 661-3557, 3811 Adams Pidg., Bartlesville, Oklahoma 79702, has submitted a Stage 2 Abatement Plan Proposal for the East Hobbs Junction Leak Site, located south of Hobbs, New Mexico in Unit N. of Section 6. Township 16 Seeth, Range 38 East, NMPM, Lea County, New Mexico, Phillips Pipe Line Company operates a crude bill pipeline at the site. Phase-separated hydrocation has basel observed on the ground water. The Stage 2 Abatement Plan Proposal presents Phillips Pipe Line Company's proposed methods for remediation of the site including remediation of contaminated soils remediation of contaminated ground water, Site maintenance activities; a monitoring and sampling plan for soils and ground water, preparation of regular remediation of regular remediation of regular remediation of regular remediation of implementation of all remediation and monitoring activities.

Any interested person may obtain further Information from the Oir Conservation Division and may submit to the Director of the Oir Conservation Division, at the address given above, written comments or a written request for a public hearing that include reasons why a nearing should be field. The Stage 2 Abatement Plan Proposel, may be viewed at the above address or at the Oir Conservation Bivision 140bbs District Office. 1925 N. French Drive, Habbs, New Mexico 88240, Telephone (505) 393-6161, between 8/00 a.m. and 4/00 p.m., Monday through Priday, Prior to ruling on any proposed Stage 2 Abatement Plan Proposel, the Director of the Oil Conservation Division shall allow at least thirty (30) days after the date of publication of this notice during which written comments or a written regest for a hearing may be submitted.

02104105000

01546670

Phillips Pipeline 3B10 Adams Building Bartlesville, OK 74004

Catico Groverties LLC
721' Moranco Drilg.,inc. 1-88-97 Peggy Jorrel 9-5-92 9-5andra N. 160 Lot 3: 39.92 ac. Lot 2: 39.92 ac. # 10281 9.17.00 Greg Fulfer Etux W.R. Erickson
7 Cobra Industries, Inc.
10 N89'58'E 316.11 G.R.M. Gas Corp. N.89*58 C. 163 BJ C.D Dodson Nolen H. Brunson Inc. Nolan H. Brunson, Inc. Nolan H. Brunson 9-16-97 9508 int. Pete Gordon, etal. 2508 int. Hobbs Iron & Metal. 0 Oltura 1571 189°54'F G.P.M. Gas Corp. r.16-95 Kathy A.Wilson Same Critting 63. The Day Family of Purtnership, 170 Gragge Charles D. Wirginia

Bobby F. Cline
Tuggle E

140' 40' Easi 76... · Acres person ... George L. New George L. New 589°58'W 600' Bobby B. Hamlett 10-11-00 # 13933 State State

> 16-198 04 4-195-38E

> > Scale | "= 200"

E.4125'& S.0°4'W 49.3' From NWcor.5 1335.5 NMSH & OFT.

NMSH & OFT.

PEGDIE VIG 5

NMSH & DEPT.

EASEMENT Myrtle Baughn Sanford AMKCO, LId., Co. Wilma Black 275' Nadim Waldine 7-28-89 5 - 19 - 95 3-30-98 X-Perf Well Serv. & X-Perf Well Serv. Co. B.&M. Serv. Co. Brown Well Service Mickey D. Welborn Unifirst Corp. + Supply Company 8-26-97 Amhco, LTD. Co., LLC David Jett, Ctux.

D'Linda subdiv 9 ze-97

330' cle Roymond W Robert Vewel Roberts 17.4/32 Lee M. Roberts ei ux: w 3 Rain

17.4/32 66° City of Hobbs

275'

12-11-95

H.W. "Dusty"

5mart

275' # 14668 9-1-92 Martha dams & J.W. Tipps & Setustian 150 150 125 al Oltura Alice 60ins 5 Tomsco , LLC Harry A. + Opal Jean B. Anderson ~ J.T. 330' 255' 165' 9 - 21 - 25 6.23.94 11.78' Yac. Clarence D. Massey, etus -Norma L.- ST. Mack B. Dunn 330' Marcelo 3aeza,et ux. 165' 8-12-96 7-2-97 Whitaker Alice Goins TC. McGill 165 Bernardl. Rodgers, etux. Barbara- J.T. Wille E. Williams Bessy V Munoz James H. Bizzell H. L. Harrington, etux. 528.56' 512.1' 330' 330° 66' 66' Lee E. Howell Aurelio Castillo 180' 173' Antonio Castillo Charles D. Lonk ford Wesley Merrell Williams altura Jose Perez or Mary Jo Perez altura Energy Castillo in 150' ENGLON Lowell G. Swift Curlis Machine Shop, Inc. Johnny Alton Savell RKW. Rental Supply 511.8' 330° 330° 748 64 Sim H. Levy Fred W. Smith 661.4' 132 ' 132' Jim C. Mabry Sim H. Levy 330' 330.7'(330.95') 330.5° Nevo F. Irvin 7-29-19 9-2-97 10-19-94
Harold D
Wilson f
Billie Jean
N.McAndrew
165'
Michael D.
Stinson
165' altura 9-2-97 #15971 a Jacob C. Franks 7-23-97 The Western Trust 330 R.D. SHOW D.A. Cochran . 10 25 93 Waymand D. Smith 330.5 Sim H. Levy J R Franks Sim H. Levy 330.5 748 64 320' 330' A 3 414.7'E. of W'/4 COT. 5 3416.3' E of 14 cor 2300' Fr. W4 Cor. 5 33'53'£ 330' 20 Vecency Fr. W4 Cor. American National Red Crass 9-25-98 5.89°52'17"W. 253.006' Carole Lynn Luck Larry Kent Gray Ruth Elizabeth Norayke 330° N.89°59'W 330 396' # 13933 10-11-00 TA DeSato 4 Kathleen Desoto Dec A. Cochran, elux.

> 16 - 198 - 05 5-195-38E

Scale 1" = 200'

	. Charlsia	Taylor, etal.	S.0°04 · W. 10 N.45°00 · W. 70
Lot 4 38.38	Lot 3 39.95 ac.	Lot 2 39.93.9c.	191 / 33.83 32.
/	20		
Lof 5 38.99 ac.			
	S	ate	S.89° 57'55"N N.89°5
			N.0°4 E. 560
Lof 6 39.57 ac.			N.89°56'W.— 2
	·		· ·
N89°56 E 1323.79'	00		
Lot 7 40.17 ac.			
E. 208.6.	028 X 860		
liwestern 8 c. Serv G. C.	V.R. Jones, etc	tp-99 Ax Marcella	

16-198 06 6-195-38E

Saulte : = 200'

Will N. Terry Tr. et al. 1.1007 William F Mc Neillier Ital S. 89°59'38"E. 2645.1" S. 89°59'24"E. 2644.62' N. 89°59'38"W. 2645.07" N. 89° 59'39" 2644.64'

> 16-198 09 9-195-38E

> > Scale : I"= 200'

	D.A. &	Wayne A. Cochran	N89°55'49"E. 99.99"
	D.A. 9		
			Δ 4°00'39" R. 10,050.00'
			L. 703.52° T. 351.91°
Lof 1 40.48 ac.			
			4 4.03.28
			A. 9813.14° L. 696.45° T. 348.3743
			(3.834
	<u> </u>		· · · · · · · · · · · · · · · · · · ·
			ONATY COOK
			TO LEA C
Lot 2 40.54 ac.			3.99'
			#E 124
			.61.10
			· · · · · · · · · · · · · · · · · · ·
li			
	Cu.		
	Sto		N.89°57'56"E. 50'5
D. A. Z. Way	pe A. Cochran		
- -			
Lof 3 40.58 ac.			
40.58 ac.			13 42.3
			43" E.
		•	N.0°08
	State		
			W. O. W.
			A. 15°38 R. 1350 L. 368
Lot 4 40.64 ac.			
•	y,	•	•
•			
		12-11-98 9-25-98	
	(l.	Lynn Luck & Ruth Elizabeth Nordyke	
State	Carole	LYMM LUCK & NUTH LITERALITY MOTORINE	•

16-198 07 7-195-38E

Scale : I"= 200'

Radius Bears 5.89'56'E. 9950.9' D. 4°00'39" R. 9950.9 ' L. 696.52' 0.4°3′58" R.9913.74′ L. 703.55' Dee Cochran, etux. N.89°58'08" W.50' N89°53'17"E 1250' 44°56'28" Δ 90°07'04'' A. 1250° L. 1966.08' 7-15-07 william F Mc Deill Cates
marilyn Mc Deill Cates
Troy D Blackburn
Chysen deigh Kelly N89° 59'37"E 2646.16" N89°59'39"E 1348.44" TO LEA CO. 8.422 P.24 T Δ 15°38'26" R. 1350° L. 368.52' 589°59'37"W 2646.13" 589°59'39"W /348.32"

16-19808 8-195-38E

Scale : I"= 200'



McNeill Ranch

William F. McNeill P.O. BOX 1068 Hobbs, N.M. 88241



February 23, 2001

Mr. Roger C. Anderson
Environmental Bureau Chief
New Mexico Oil Conservation Division
1220 South St. Francis Drive
Santa Fe, New Mexico 87505

RE: Stage 2 Ground Water Abatement Plan (AP-15) East Hobbs Junction Site

Dear Mr. Anderson:

As the landowner of the property that the two Phillips Pipeline leaks occurred I am objecting to Phillip's abatement plan for the cleanup of the contaminated soils. Phillips is applying for permission to clean the contaminated soils with a bio-vent remediation system. I request that the N.M.O.C.D. reject this request and require Phillips to remove all contaminated soils to N.M.O.C.D. standards.

The veridose zone at the contamination sites is approximately 32 feet thick before the Ogalala Aquifer is reached. Bio vent remediation has proven to have a very poor record with heavy end cleanup such as crude oil at the very best. Taking the length of time for this process to begin to show results the aquifer will be continuously impacted. Because of the large area of contamination this impact will prove to be catastrophic for the quality of the aquifer. I might remind you that this aquifer is one of the important resources for this area of southeastern New Mexico.

Because of the importance of this aquifer I am requesting that you reject Phillip's plan and require that all contaminated soil above O.C.D. standards be removed and hauled to a dirt farm for remediation and clean materials put in their place. I as the landowner will forever be impacted economically if removal of contaminates am not accomplished. Selling the ranch or borrowing money from lending institutions are almost impossible if not impossible with such conditions remaining on the ranch.

My attorney Mr. Jim Lyle has written you in the past objecting this process and I am doing so at the present as is allowed to me under the enclosed rules of "Notice of Publication". If this process requires that I come to your office in Santa Fe and state my objection in person please contact me and at your request I will personally state my request. Contact me at your convenience if you have questions.

Respectfully yours,

William F. McNeill

Enclosures: 1

NOTICE OF PUBLICATION

STATE OF NEW MEXICO ENERGY, MINERALS AND NATURAL RESOURCES DEPARTMENT OIL CONSERVATION DIVISION

Notice is hereby given that pursuant to New Mexico Oil Conservation Division Regulations, the following Stage 2 Abatement Plan Proposal has been submitted to the Director of the Oil Conservation Division, 1220 St. Francis Dr., Santa Fe, New Mexico 87505, Telephone (505) 476-3440:

Phillips Pipe Line Company, Anthony C. Walker, Project Manager, Telephone (918) 661-3557, 3B11 Adams Bldg., Bartlesville, Oklahoma 79702, has submitted a Stage 2 Abatement Plan Proposal for the East Hobbs Junction Leak Site, located south of Hobbs, New Mexico in Unit N of Section 8, Township 19 South, Range 38 East, NMPM, Lea County, New Mexico. Phillips Pipe Line Company operates a crude oil pipeline at the site. Phase-separated hydrocarbon has been observed on the ground water. The Stage 2 Abatement Plan Proposal presents Phillips Pipe Line Company's proposed methods for remediation of the site including remediation of contaminated soils; remediation of contaminated ground water; site maintenance activities; a monitoring and sampling plan for soils and ground water; preparation of regular remediation reports; and, a schedule for implementation of all remediation and monitoring activities

Any interested person may obtain further information from the Oil Conservation Division and may submit to the Director of the Oil Conservation Division, at the address given above, written comments or a written request for a public hearing that include reasons why a hearing should be held. The Stage 2 Abatement Plan Proposal may be viewed at the above address or at the Oil Conservation Division Hobbs District Office, 1625 N. French Drive, Hobbs, New Mexico 88240, Telephone (505) 393-6161 between 8:00 a.m. and 4:00 p.m., Monday through Friday. Prior to ruling on any proposed Stage 2 Abatement Plan Proposal, the Director of the Oil Conservation Division shall allow at least thirty (30) days after the date of publication of this notice during which written comments or a written request for a hearing may be submitted.

Olson, William

From: Olson, William

Sent: Tuesday, March 06, 2001 8:25 AM

To: 'Anthony C Walker'

Subject: RE: Proof of Publication for AP-15 Stage 2 / Due date 3-7-2001

The below extension request is approved.

From: Anthony C Walker [SMTP:awalker@ppco.com]

Sent: Tuesday, March 06, 2001 12:02 AM

To: Olson, William

Subject: Proof of Publication for AP-15 Stage 2 / Due date 3-7-2001

Bill, I have been out in Hobbs installing a product recovery system at Line NM-1-1 (AP-10) and East Hobbs Junction (AP-15) since Tuesday of last week. I should arrive in my office in Bartlesville on Wed the 7th, which happens to be the date you requested that we have the proof of publication to your office. At this point, I do not even know if we have received the Affidavits of Publication from the newspapers. I will find that out Wednesday. Anyway, I will put everything that I do have together on Wednesday and overnite the info to your office that day, which means that you will not receive the info until Thursay the 8th at the earliest. In order to meet a "deadline", I am requesting an extension until Monday of the following week, just to be safe. If you cannot agree to an extension, I can fax over the "faxable" info and just overnite the maps. Just let me know how you would like to handle this. You can respond to this email, or give me a call on my cell phone, 918-232-1507. Thanks.

Tony Walker
<a walker@ppco.com>
Phillips Pipe Line Company
3B10 Adams Building
Bartlesville, OK 74004
918-661-3557



NEW MEXICO ENERGY, MINERALS and NATURAL RESOURCES DEPARTMENT

GARY E. JOHNSON
Governor
Jennifer A. Salisbury
Cabinet Secretary

Lori Wrotenbery
Director
Oil Conservation Division

February 7, 2001

CERTIFIED MAIL RETURN RECEIPT:NO: 5051-4089

Mr. Anthony C. Walker Phillips Pipe Line Company 3B11 Adams Bldg. Bartlesville. Oklahoma 74004

RE: STAGE 2 GROUND WATER ABATEMENT PLAN (AP-15)
EAST HOBBS JUNCTION SITE

Dear Mr. Walker

The New Mexico Oil Conservation Division (OCD) has reviewed Phillips Pipe Line Company's (PPL) November 3, 2000 "STAGE 2 ABATEMENT PLAN (AP-15), EAST HOBBS JUNCTION LEAK SITE, PHILLIPS PIPE LINE COMPANY". This document contains PPL's Stage 2 Abatement Plan Proposal for remediation of soil and ground water contamination resulting from a crude oil pipeline spill at PPL's East Hobbs Junction site in Unit N, Section 8, Township 19 South, Range 38 East, NMPM, Lea County, New Mexico.

The OCD has determined that the above referenced Stage 2 Abatement Plan Proposal is administratively complete. Before the OCD can complete a review of the Stage 2 proposal, the OCD requires that:

- PPL issue by February 22, 2001 the attached public notice of the Stage 2 proposal in the Albuquerque Journal, Hobbs News-Sun and the Lovington Daily Leader pursuant to OCD Rule 19 G.
- Prior to issuing the public notice, PPL shall issue written notice of the Stage 2 proposal pursuant to OCD Rule 19.G.(1). Please refer to the previously supplied 3.5" disk for a listing of "those persons, as identified by the Director, who have requested notification" pursuant to OCD Rule 19.G.(1).(d) and the contact for the New Mexico Trustee for Natural Resources.

Please provide the OCD with proof of written and public notice by March 7, 2001. Proof of notice shall include a map of the surface owners of record within one (1) mile of the perimeter of the site and shall identify compliance with each of the provisions of Rule 19.G (1).

If you have any questions, please contact Bill Olson at (505) 476-3491.

Sincerely

Roger C. Anderson

Environmental Bureau Chief

RCA/wco

xc w/attachment: Chris Williams, OCD Hobbs District Supervisor

William McNeil 🤼

NOTICE OF PUBLICATION

STATE OF NEW MEXICO ENERGY, MINERALS AND NATURAL RESOURCES DEPARTMENT OIL CONSERVATION DIVISION

Notice is hereby given that pursuant to New Mexico Oil Conservation Division Regulations, the following Stage 2 Abatement Plan Proposal has been submitted to the Director of the Oil Conservation Division, 1220 St. Francis Dr., Santa Fe, New Mexico 87505, Telephone (505) 476-3440:

Phillips Pipe Line Company, Anthony C. Walker, Project Manager, Telephone (918) 661-3557, 3B11 Adams Bldg., Bartlesville, Oklahoma 79702, has submitted a Stage 2 Abatement Plan Proposal for the East Hobbs Junction Leak Site, located south of Hobbs, New Mexico in Unit N of Section 8, Township 19 South, Range 38 East, NMPM, Lea County, New Mexico. Phillips Pipe Line Company operates a crude oil pipeline at the site. Phase-separated hydrocarbon has been observed on the ground water. The Stage 2 Abatement Plan Proposal presents Phillips Pipe Line Company's proposed methods for remediation of the site including remediation of contaminated soils; remediation of contaminated ground water; site maintenance activities; a monitoring and sampling plan for soils and ground water; preparation of regular remediation reports; and, a schedule for implementation of all remediation and monitoring activities

Any interested person may obtain further information from the Oil Conservation Division and may submit to the Director of the Oil Conservation Division, at the address given above, written comments or a written request for a public hearing that include reasons why a hearing should be held. The Stage 2 Abatement Plan Proposal may be viewed at the above address or at the Oil Conservation Division Hobbs District Office, 1625 N. French Drive, Hobbs, New Mexico 88240, Telephone (505) 393-6161 between 8:00 a.m. and 4:00 p.m., Monday through Friday. Prior to ruling on any proposed Stage 2 Abatement Plan Proposal, the Director of the Oil Conservation Division shall allow at least thirty (30) days after the date of publication of this notice during which written comments or a written request for a hearing may be submitted.



November 3, 2000

Stage 2 Abatement Plan (AP-15) East Hobbs Junction Leak Site Phillips Pipe Line Company

RECEIVED

Mr. Bill Olson New Mexico Oil Conservation Division 2040 S. Pacheco St. Santa Fe, NM 87505 NOV 0 6 2000

ENVIRONMENTAL BUREAU OIL CONSERVATION DIVISION

Dear Mr. Olson:

Phillips Pipe Line Company has enclosed a Stage 2 Abatement Plan for the crude oil release that occurred near Hobbs, New Mexico in Lea County on March 23, 1999.

If you need more information regarding this plan, please contact me at 918-661-3557.

Sincerely,

Anthony Tony" C. Walker
Phillips Pipe Line Company
Staff Environmental Representative
3 B10 Adams Building

ACW: St2AbPlanCvrLtr.doc

cc: Mr. Chris Williams
State of New Mexico
Energy Minerals and Natural Resources Dept.
Oil Conservation Division
District 1
1625 N. French Drive
Hobbs, New Mexico 88240

Mr. Chris Higgins (cover letter only) Higgins and Associates, L.L.C. 8200 South Akron St. Suite 120 Englewood, CO 80112



July 6, 2000

Ground Water Abatement Plan AP-15 East Hobbs Junction Phillips Pipe Line Company

RECEIVED

Mr. Bill Olson New Mexico Oil Conservation Division 2040 S. Pacheco St. Santa Fe, NM 87505

JUL 0 7 2000

ENVIRONMENTAL BUREAU
OIL CONSERVATION DIVISION

Dear Mr. Olson:

Phillips Pipe Line Company (PPL) hereby submits the Comprehensive Report for the Stage 1 Abatement Plan for the East Hobbs Junction (AP-15) leak site.

If you need more information regarding this report, please contact me at 918-661-3557.

Sincerely,

Anthony Tony" C. Walker
Phillips Pipe Line Company
Staff Environmental Representative
3 B10 Adams Building

ACW: ComprehesiveReportCvrLtr.doc

cc: Mr. Chris Williams

New Mexico Oil Conservation Division

District 1

1625 N. French Drive Hobbs, NM 88240

Mr. Chris Higgins w/out report Higgins and Associates, L.L.C. 9940 East Costilla Avenue Suite B Englewood, CO 80112 Olson, William

From: Anthony C Walker [SMTP:AWALKER@ppco.com]

Sent: Tuesday, May 30, 2000 12:28 PM

To: Olson, William Cc: Williams, Chris

Subject: RE: AP-15 Comprehensive Report

Mr. Olson,

This email confirms our conversation of Tuesday, May 30, 2000. In this conversation, OCD accepted PPL's request for an extension for the submittal of the Comprehensive Report for AP-15 (East Hobbs Junction). The extended date for the submittal of this report is July 6, 2000. The following information was discussed:

Due to problems in gaining access and scheduling drillers, PPL requested an extension for the filing of the Comprehensive Report for AP-15. We are scheduled to drill wells beginning at 8:30 AM Wedneday, May 31. The requested extension allows time for sample analysis, report preparation, report review, and mailing.

My cell phone number is 918-232-1507, should you wish to contact me during this week. Thanks for your cooperation in this matter.

Tony Walker
<awalker@ppco.com>
Phillips Pipe Line Company
3B10 Adams Building
Bartlesville, OK 74004
918-661-3557

Olson, William

From:

Olson, William

Sent:

Friday, April 21, 2000 10:30 AM

To:

'Anthony C Walker'

Cc:

Williams, Chris; Williams, Donna

Subject:

RE: AP-15 Comprehensive Report

The below referenced extension request is approved on the condition that Phillip's submit the comprehensive investigation report to the OCD by June 2, 2000.

From: Anthony C Walker [SMTP:AWALKER@ppco.com]

Sent: Thursday, April 20, 2000 10:31 PM

To: Olson, William Cc: Williams, Chris

Subject: AP-15 Comprehensive Report

Mr. Olson,

PPL hereby requests an extension on the Comprehensive Report for AP-15 for the East Hobbs Junction Site. The reasons for this extension are as follows:

The analyses for the most recently drilled wells indicated a presence of hydrocarbons. More wells will be proposed.

The most recently drilled wells have not been surveyed in as of the date of this correspondence.

For the above reasons, a comprehensive report for the activities would be incomplete.


Please contact me at 918-232-1507 if you have any questions regarding this extension.

Thanks for your cooperation.

Tony Walker
<awalker@ppco.com>
Phillips Pipe Line Company
3B10 Adams Building
Bartlesville, OK 74004
918-661-3557



March 9, 2000



Ground Water Abatement Plan AP-15
East Hobbs Junction
Phillips Pipe Line Company

Mr. Bill Olson New Mexico Oil Conservation Division 2040 S. Pacheco St. Santa Fe, NM 87505

Dear Mr. Olson:

Phillips Pipe Line Company (PPL) submits this letter to confirm our conversation of Wednesday, March 8, 1999. During this conversation, NMOCD granted PPL an extension for the submittal of the Comprehensive Report for PPL's East Hobbs Junction Site in Lea County, New Mexico. The extended date for the submittal of this Report is April 21, 2000.

The purpose for this extension is to allow PPL and its Consultants time to schedule and perform additional drilling activities for plume definition. The current data indicates that the plume has not been completely defined. This extension will also allow for the submittal of only one Comprehensive Report for all activities.

If you need more information regarding this letter, please contact me at 918-661-3557.

Sincerely,

Anthony 'Tony" C. Walker Phillips Pipe Line Company

Staff Environmental Representative

3 B11 Adams Building

authory C. Wal

ACW: ComprehesiveReportExt.doc

cc: Mr. Chris Williams

New Mexico Oil Conservation Division

District 1

1625 N. French Drive Hobbs, NM 88240


Mr. Chris Higgins Higgins and Associates, L.L.C. 9940 East Costilla Avenue Suite B

Englewood, CO 80112



January 28, 2000

Hydrocarbon Removal
Line NM-1-1 & East Hobbs Junction



Mr. Bill Olson New Mexico Oil Conservation Division 2040 S. Pacheco St. Santa Fe, NM 87505

Dear Mr. Olson:

The purpose of this letter is to advise the New Mexico Oil Conservation Division (NMOCD) that Phillips Pipe Line (PPL) Company believes additional measures may need to implemented to prevent hydrocarbon plume migration at the Line NM-1-1 and East Hobbs Junction sites located near Hobbs, NM. Accordingly, PPL intends to install systems, including free product recovery and soil bioventing wells, to remove free-phase and absorbed hydrocarbons from the release areas. PPL's plan is to determine optimal locations for hydrocarbon removal at both sites and implement these systems as quickly as practical. These systems are intended to supplement the ongoing cleanup efforts and will be compatible with the overall cleanup program subject to review and approval by the NMOCD under 19 NMAC 15.A.19. Consequently, the removal systems that are implemented will be included in future Abatement Plans submitted to the Oil Conservation Division.

PPL discovered the Line NM-1-1 leak on October 27, 1998, and the East Hobbs Junction leak on March 23, 1999. Upon discovering these releases, PPL acted in accordance with the requirements of 19 NMAC 15.A.19 and intends to continue to act in accordance with these regulations. The activities planned by PPL are intended only to prevent the possibility of plume migration.

If you have any questions regarding the information obtained in this letter, please contact me at 918-661-3557.

Sincerely,

Anthony "Tony" C. Walker Phillips Pipe Line Company Environmental Representative

3 B11 Adams Building

ACW: NotificationFutActEhjLinenm.doc

cc: Mr. Chris Williams

New Mexico Oil Conservation Division District 1

1625 N. French Drive Hobbs, NM 88240

Mr. Chris Higgins Higgins and Associates, L.L.C. 9940 East Costilla Avenue Suite B

Englewood, CO 80112

Olson, William

From: Anthony C Walker [SMTP:AWALKER@ppco.com]

Sent: Friday, January 07, 2000 1:43 PM

To: Olson, William Cc: Williams, Chris

Subject: AP-15 48 Hour Notification

Bill,


Per our conversation, this email serves as the advance notification for work that PPL will be performing at our East Hobbs Junction site referenced in the Groundwater Abatement Plan (AP-15). PPL plans to begin drilling activities the morning of Tuesday, January 11, 2000. If you ave any questions or concerns, please email me or contact me at 918-232-1507.

Tony Walker
<awalker@ppco.com>
Phillips Pipe Line Company
3B10 Adams Building
Bartlesville, OK 74004
918-661-3557



December 15, 1999

Public Comment Period Ground Water Abatement Plan AP-15 East Hobbs Junction Site Phillips Pipe Line Company



Mr. Bill Olson New Mexico Oil Conservation Division 2040 S. Pacheco St. Santa Fe, NM 87505

Dear Mr. Olson:

Phillips Pipe Line Company has enclosed copies of the following documents relating to the Public Notification for a Stage 1 Abatement Plan for a crude oil release that occurred near Hobbs, New Mexico in Lea County on March 23, 1999:

- An "Affidavit of Publication" from the Lovington Daily Leader,
- An "Affidavit of Publication" from the Albuquerque Journal,
- An "Affidavit of Publication" from the Hobbs News Sun,
- An affidavit for the mailing of the Public Notice to the persons provided by the NMOCD,
- One envelope marked "Return To Sender" from the list provided by the NMOCD,
- An affidavit for the mailing of the Public Notice via Certified Mail to landowners in the area,
- Twelve "Domestic Return Receipts" from the Public Notices sent to Landowners, and
- One envelope that was sent certified mail but returned unopened.

Please note that the Public Notices in the *Albuquerque Journal*, the *Lovington Daily Leader* and *the Hobbs News – Sun* were issued on November 10, 1999. The notices sent via USPS were mailed on November 6, 1999, and the notices sent via Certified Mail were mailed on November 5, 1999. Therefore, the thirty-day public comment period has passed.

PPL wishes to implement the proposed Plan as soon as possible in order to determine the limits of impacts of this release.

If you need more information regarding the attached documentation or the proposed Plan, please contact me at 918-661-3557 or leave a voice mail at 918-232-1507.

Sincerely,

Anthony "Tony" C. Walker Phillips Pipe Line Company

Staff Environmental Representative

3 B10 Adams Building

authory Chalk

ACW: CvrLtrComPerEndAp15.doc

cc: Chris Williams
New Mexico Oil Conservation Division
District 1
1625 N. French Drive
Hobbs, NM 88240

Affidavit of Pulecation

STATE OF NEW MEXICO

COUNTY OF LEA

Joyce Clemens being tirst duly swom on oath deposes and says that she is Advertisting Director of THE LOVINGTON DAILY LEADER, a daily newspaper of general paid circulation published in the English language at Lovington, Lea County, New Mexico; that said newspaper has been so published in such county continuously and uninterruptedly for a period in excess of Twenty-six (26) consecutive weeks next prior to the first publication of the notice hereto attached as hereinafter shown; and that said newspaper is in all things RESOURCES DEPARTduly qualified to publish legal notices within the meaning of Chapter 167 of the 1937 Session Laws of the State of New Mexico.

That the notice which is hereto attached, entitled

Notice of Publication

was published in a regular and entire issue of THE LOV-

INGTON DAILY LEADER and not in any supplement there-

One(1) Day of, for_ _, beginning with the issue of

November 10 _____, 1999 and ending with the issue

November 10

And that the cost of publishing said notice is the sum of

which sum has been (Paid) as

Court Costs.

Subscribed and sworn to before me this day of

November 10, 1999.

Debbie Schilling

Notary Public, Lea County, New Mexico My Commission Expires June 22, 2002

LEGAL NOTICE

NOTICE OF PUBLICATION STATE OF **NEW MEXICO ENERGY, MINERALS** AND NATURAL MENT

OIL CONSERVATION

DIVISION Notice is hereby given that pursuant to New Mexico Oil Conservation Division Regulations, the following Stage Plan Abatement Proposal has been submitted to the Director of the Oil Conservation Division, 2040 South Pacheco, Santa Fe, New Mexico 87505, Telephone (505) 827-

Phillips * Company, Anthony C. Walker, Project Manager, Telephone (918) 661-3557, 3B11, Adams Bldg., Bartlesville, Oklahoma 79702, has submitted a Stage 1 **Abatement** Plan Proposal for the East Hobbs Junction Leak Site, located south of Hobbs, New Mexico in Unit N of Section 8, Township 19 South, Range 38 East, NMPM, County, New

Mexico. Phillips Pipe Line Company operates a crude oil pipeline at the site. Phase-separated hydrocarbons (PSH) have been observed on the ground water. The Stage 1 Abatement Plan Proposal presents the following subsurface investigation activities: determine site geology and hydrogeology; conduct a registered water well search within a 1 mile radius of the site; install monitoring wells; collect soil samples for field screening and/or laboratory analysis from each boring; collect ground water samples for laboratory analysis from each monitoring well; obtain depth to ground water measurements and calculate the Pipe Line ground water gradient and direction; survey all well locations by a professional land surveyor registered in the State of New Mexico; and prepare a report summarizing field activities and laboratory results.

> Any interested person may obtain further information from the Oil Conservation Division and may submit written comments to the Director of the Oil Conservation

Division at the address given above. The Stage 1 Abatement Proposal may be viewed at the above address or at the Oil Conservation Division Hobbs Distric Office, 1625 N. Frenct Drive, Hobbs, 88240 Mexico Telephone (505) 393 6161 between 8:00 a.m. and 4:00 p.m., Monday through Friday. Prior to ruling on any proposed Stage 1 Abatement Plan Proposal, the Director of the Oil Conservation Division shall allow at least thirty (30) days after the date of publication of this notice during which written comments may be submitted.

Published in the Lovington Daily Leader November 10, 1999.

STATE OF NEW MEXICO County of Bernalillo

Bill Tafoya, being duly sworn, declares and says that he is Classified Advertising Manager of The Albuquerque Journal, and that this newspaper is duly qualified to publish legal notices or advertisements within the meaning of Section 3, Chapter 167, Session Laws of 1937, and that payment therefore has been made of assessed as court cost; that the notice, copy of which is hereto attached, was published in said paper in the regular daily edition, for times, the first publication being on the La day of 1999, and the subsequent consecutive publications on

> nd subscribed to before me, a Notary Public, in and for the County of Bernalillo and State of New Mexico 🚅 of 1999

PRICE

Statement to come at end of month.

ACCOUNT NUMBER ________

CLA-22-A (R-1/93)

AFFIDAVIT OF PUBLICATION

State of New Mexico, County of Lea.

I, KATHI BEARDEN

Publisher of the Hobbs News-Sun, a newspaper published at Hobbs, New Mexico, do solemnly swear that the clipping attached hereto was published once a week in the regular and entire issue of said paper, and not a supplement thereof for a period. of
newspaper published at Hobbs, New Mexico, do solemnly swear that the clipping attached hereto was published once a week in the regular and entire issue of said paper, and not a supplement thereof for a period. of
weeks. Beginning with the issue dated November 10 1999 and ending with the issue dated November 10 1999 Malli Brade Publisher
Beginning with the issue dated November 10 1999 and ending with the issue dated November 10 1999 Halli Blade Publisher
November 10 1999 and ending with the issue dated November 10 1999 Halli Bouler Publisher
and ending with the issue dated November 10 1999 Halli Bouler Publisher
Haku Honder Publisher
me this 10th day of
November 1999
Godi Glenson Notary Public

This newspaper is duly qualified to publish legal notices or advertisements within the meaning of Section 3, Chapter 167, Laws of 1937, and payment of fees for said publication has been made.

My Commission expires

October 18, 2000

(Seal)

LEGAL NOTICE November 10, 1999 NOTICE OF PUBLICATION STATE OF NEW MEXICO

ENERGY, MINERALS, AND NATURAL RESOURCES DEPARTMENT OIL CONVERSATION DIVISION

Notice is hereby given that pursuant to New Mexico Oil Conversation Division Regulations, the following Stage 1 Abatement Plan Proposal has been submitted to the Director of the Oil Conservation, Division, 2040 South Pacheco, Santa Fe, New Mexico 87505, Telephone (505) 827-7131:

Phillips Pipe Line Company, Anthony C. Walker, Project Manager, Telephone (918) 661-3557, 3B11 Adams Bldg., Bartlesville, Oklahoma 79702, has submitted a Stage 1 Abatement Plan Proposal for the East Hobbs Junction Leak Site, located south of Hobbs, New Mexico in Unit N of Section 8, Township 19 South, Range 38 East, NMPM Lea County, New Mexico. Phillips Pipe Line Company operates a crude oil pipeline at the site. Phase-separated hydrocarbons (PSH) have been observed on the ground water. The Stage 1 Abatement Plan Proposal presents the following subsurface investigation activities: determine site geology and hydrogeology; conduct a registered water well search within a 1 mile radius of the site; install monitoring wells; collect soil samples for field screening and/or laboratory analysis from each boring; collect ground water samples for laboratory analysis from each monitoring well; obtain depth to ground water measurements and calculate the ground water gradient and direction; survey all well locations by a professional land surveyor registered in the State of New Mexico; and prepare a report summarizing field activities and laboratory results.

Any interested person may obtain further information from the Oil Conservation Division and may submit written comments to the Director of the Oil Conservation Division at the address given above. The Stage 1 Abatement Plan Proposal may be viewed at the above address or at the Oil Conservation Division, Hobbs District Office, 1625 N. French Drive, Hobbs, New Mexico 88240, Telephone (505) 393-6161 between 8:00 a.m. and 4:00 p.m., Monday through Friday. Prior to ruling on any proposed Stage 1 Abatement Plan Proposal, the Director of the Oil Conservation Division shall allow at least thirty (30) days after the date of publication of this notice during which written comments or a written request for a hearing may be submitted.

#16981

02104105000 Phillips Pipelii 02532729

Phillips Pipeline 3B10 Adams Building Bartlesville, OK 74004

AFFIDAVIT OF ANTHONY C. WALKER

STATE OF OKLAHOMA)
)SS
COUNTY OF WASHINGTON	
ANTHONY C. WALKER, o	f lawful age, being first duly sworn, deposes and states:
day of November, 1999, I mailed, vi of Publication, State of New Mexico	ve of Phillips Pipe Line Company, do hereby certify that on the 6th a U. S. Postal Service, a true and correct copy of the attached Notice, Energy, Mineral and Natural Resources Department Oil as as set out below, whose addresses are contained on the attachments.
State Land Office - Hobbs District Chris Shuey - Southwest Research & Information Cent Director - State Parks & Recreation Marcia Simmons - KOAT-RV Dr. Jay Sorenson Bob Steele - Land & Mineral Resources Westinghouse Electric Corp. George Vlahos - Sierra Club Lee Wilson & Associates Secretary - New Mexico Environment Department Thomas Kellahin - Kellahin & Kellahin Director - Department of Game & Fish Jackie Jennings - Core Laboratories, Inc. Olson Plunk - Southwestern Public Service Soil and Water Conservation Bureau Environmental Affairs - Public Service Company of Notes and Water Conservation Governor - Pueblo of Laguna State Engineer - Water Resources Division State Director - Bureau of Land Management NM Citizens - Clean Air & Water - John Bartlit William F. Carr - Campbell & Black NM Municipal League Jay Lazarus Director - Water Resources Dept. NM Water Well Association Field Supervisor - US Fish & Wildlife Service Patricia A. D'Andrea	Science Applications, Inc. Dr. Harry Bishara Dirrector - Albuquerque Environmental Health Department John Draper - Montgomery & Andrews Perry Pearce - Burlington Resources Lynn Brandvold - NM Bureau of Mines & Mineral Resources Kay Grotbeck Jeanne Haffen - El Paso Natural Gas Richard P. Chagnon Regional Forester - USFS Regional Office Director - Colorado River Comm of Nevada Gerald R. Zimmerman - Colorado River Board of Calif. Director - Division of Water Quality
Further Affiant sayeth not.	
Subscribed and sworn to before me of	<u> Notary Public</u>

(SEAL)

NOTICE OF PUBLICATION

STATE OF NEW MEXICO ENERGY, MINERALS AND NATURAL RESOURCES DEPARTMENT OIL CONSERVATION DIVISION

Notice is hereby given that pursuant to New Mexico Oil Conservation Division Regulations, the following Stage 1 Abatement Plan Proposal has been submitted to the Director of the Oil Conservation Division, 2040 South Pacheco, Santa Fe, New Mexico 87505, Telephone (505) 827-7131:

Phillips Pipe Line Company, Anthony C. Walker, Project Manager, Telephone (918) 661-3557, 3B11 Adams Bldg., Bartlesville, Oklahoma 79702, has submitted a Stage 1 Abatement Plan Proposal for the East Hobbs Junction Leak Site, located south of Hobbs, New Mexico in Unit N of Section 8, Township 19 South, Range 38 East, NMPM, Lea County, New Mexico. Phillips Pipe Line Company operates a crude oil pipeline at the site. Phase-separated hydrocarbons (PSH) have been observed on the ground water. The Stage 1 Abatement Plan Proposal presents the following subsurface investigation activities: determine site geology and hydrogeology; conduct a registered water well search within a 1 mile radius of the site; install monitoring wells; collect soil samples for field screening and/or laboratory analysis from each boring; collect ground water samples for laboratory analysis from each monitoring well; obtain depth to ground water measurements and calculate the ground water gradient and direction; survey all well locations by a professional land surveyor registered in the State of New Mexico; and prepare a report summarizing field activities and laboratory results.

Any interested person may obtain further information from the Oil Conservation Division and may submit written comments to the Director of the Oil Conservation Division at the address given above. The Stage 1 Abatement Plan Proposal may be viewed at the above address or at the Oil Conservation Division Hobbs District Office, 1625 N. French Drive, Hobbs, New Mexico 88240, Telephone (505) 393-6161 between 8:00 a.m. and 4:00 p.m., Monday through Friday. Prior to ruling on any proposed Stage 1 Abatement Plan Proposal, the Director of the Oil Conservation Division shall allow at least thirty (30) days after the date of publication of this notice during which written comments may be submitted.

State Land Office Hobbs District 3830 North Grimes Suite C Hobbs, NM 88240

Chris Shuey Southwest Research & Information Center P. O. Box 4524 Albuquerque, N.M. 87106

Director State Parks & Recreation Villagra Building Santa Fe, N.M. 87503

Marcia Simmons KOAT-RV 3801 Carlisle NE Albuquerque, N.M. 87108

Dr. Jay Sorenson 2800 Charleston NE Albuqurque, N.M. 87110

Bob Steele Land & Mineral Resources P. O. Box 194 Laguna, N.M. 87026

Westinghouse Electric Corp. Manager - Uranium Resources Div. P. O. Box 355 Pittsburg, P.A. 15230

George Vlahos Sierra Club 212 Tulane SE Albuquerque, N.M. 87106

Lee Wilson & Associates P. O. Box 931 Santa Fe, N.M. 87501

Secretary
New Mexico Environment Department
P. O. Box 26110
Santa Fe, NM 87504

Thomas Kellahin Kellahin & Kellahin P. O. Box 2265 Santa Fe, NM 87501 Director
Department of Game & Fish
Villagra Building
Santa Fe, NM 87503

Jackie Jennings Core Laboratories, Inc. 10703 E. Bethany Drive Aurora, CO 80014

Olson Plunk Southwestern Public Service P. O. Box 1261 Amarillo, TX 79170

Soil and Water Conservation Bureau New Mexico Department of Agriculture Agriculture Programs and Resouces Division Box 30005/APR Las Cruces, New Mexico 88003-8005

Environmental Affairs
Public Service Company
of New Mexico
P. O. Box 2267
Albuquerque, NM 87103

Governor Pueblo of Laguna P. O. Box 194 Laguna, NM 87026

State Engineer Water Resources Division Bataan Building Santa Fe, NM 87503

State Director
Bureau of Land Management
P. O. Box 27115
Santa Fe, NM 87502-0115

NM Citizens Clean Air & Water John Bartlit, Chairman 113 Monte Ray Dr., North Los Alamos, NM 87544

William F. Carr Campbell & Black P. O. Box 2208 Santa Fe, NM 87501 NM Municipal League P. O. Box 846 1229 Paseo De Peralta Santa Fe, NM 87501

Jay Lazarus P. O. Box 5727 Santa Fe, NM 87502

Director Water Resources Dept. p. O. Box 1293 Albuquerque, NM 87103

NM Water Well Association 1205 California NE Albuquerque, NM 87110

Field Supervisor US Fish & Wildlife Service 2105 Osuna Road, Northeast Albuquerque, NM 87113-1001

Patricia A. D'Andrea P. O. Box 6387 Santa Fe, NM 87502

Bruce S. Garber Attorney at Law P. O. Box 0850 Santa Fe, NM 87504-0850

Mike Matush State Land Office Building Santa Fe, NM 87503

Science Applications, Inc. P. O. Box 3344
Boulder, CO 80303

Dr. Harry Bishara P. O. Box 748 Cuba, NM 87013

Director
Albuquerque Environmental
Health Department
P. O. Box 1293
Albuquerque, NM 87103

John Draper Montgomery & Andrews P. O. Box 2307 Santa Fe, NM 87504 Perry Pearce Burlington Resources 300 Galisteo, Suite 101 Santa Fe, NM 87501

Lynn Brandvold NM Bureau of Mines & Mineral Resources NM Institute of Mining & Tech. Socorro, NM 87801

Kay Grotbeck RR 3, Box 109 JK Santa Fe, NM 87505-9532

Jeanne Haffen El Paso Natural Gas P. O. Box 1492 El Paso, TX 79978

Richard P. Chagnon Hydrologist 2825 E. Malvern Drive Tucson, AZ 85716

Regional Forester USFS Regional Office 517 Gold Avenue SW Albuquerque, NM 87102

Director Colorado River Comm of Nevada 555 East Washington Avenue, Suite 3100 Las Vegas, NV 89158

Gerald R. Zimmerman Colorado River Board of Calif. 770 Fairmont Ave., Ste. 100 Glendale, CA 91203-1035

Director Division of Water Quality 288 North 1460 West Salt Lake City, UT 84114

Jack A. Barnett Colorado River Basin Ctrl. Forum 106 West 500 South, Suite 101 Bountiful, UT 84010 Chief Groundwater Bureau Runnels Building Santa Fe, NM 87504

Chief Hazardous Waste Bureau Runnels Building Santa Fe, NM 87504

Thomas W. Merlan, Director 228 East Palace Avenue Villa Rivera Room 101 Santa Fe, NM 87503

Chester Rail 10613 Calle De Elena NW Albuquerque, NM 87048

Ken Marsh Controlled Recovery Inc. P. O. Box 369 Hobbs, NM 88241


Colin Adams
Environmental Counsel
Public Service Company
of New Mexico
414 Silver, Southwest
Albuquerque, NM 87158

Devon E. Jercinovic International Technology Corp. 5301 Central Avenue, N.E. Suite 700 Albuquerque, NM 87108

NM Oil & Gas Association P. O. Box 1864 Santa Fe, New Mexico 87504-1864

Len Oyenque The Tewa Company P.O. Box 1261 San Juan Pueblo, NM 87566

William Turner
New Mexico Trustee for Natural
Resources
c/o American Ground Water
Consultants
610 Gold St. SW, Suite 111
Albuquerque, NM 87102



AFFIDAVIT OF ANTHONY C. WALKER

a

STATE OF OKLAHOMA)	
)SS	
COUNTY OF WASHINGTON)	
	•	
ANTHONY C. WALKER,	of lawful age, being first di	uly swom, deposes and states:
I, Anthony C. Walker, a representa	utive of Phillips Pipe Line C	ompany, do hereby certify that on the 5th
day of November, 1999, I mailed,	via U. S. Postal Service - C	ertified Mail - Return Receipt Requested,
		ate of New Mexico, Energy, Mineral and
Natural Resources Department Oil		
		no persons us ser our cere
Will N. Terry		
Trust et. al.		Hobbs City Manager
P. O. Box 686	George L. New	Bo Thomas
Hobbs, NM 88241	1813 East 8th St.	300 N. Turner
	Odessa, TX 76761	Hobbs, NM 88240
Dee A. Cochran		
P. O. Box 145	Bob Hamlett	William Turner
Hobbs, NM 88241	P. O. Box 814	Natural Resources Trustee
	Hobbs, NM 88241	c/o American Ground Water
Amoco Production		Consultants
200 North Loraine, Suite 1205	Larry Kent Gray	610 Gold St. SW - Suite 111
Midland, TX 79701	3323 Sand Ridge Hobbs, NM 88241	Albuquerque, NM 87102
Mr. Ray Powell, Jr.		Charles De Saillan
State Land Commissioner	Carolyn Luck	Office of the Attorney General
New Mexico State Land Office	P. O. Box 186	Environmental Enforcement Division
310 Old Santa Fe Trail	Hobbs, NM 88240	P. O. Drawer 1508
Santa Fe, NM 87501	,	Santa Fe, NM 87504
	Lea County Commissioner	,
TEXACO, INC.	Dennis Holmberg	
ATTN: Marte D. Lightstone	100 N. Main	
500 Marquette Ave., NW	Suite 4	
Suite 1100	Lovington, NM 88260	
Albuquerque, NM 87102		
Further Affiant sayeth not.		
		Withous (walks
		Anthony C. Walker
		* ·
		3B11 Adams Bldg.
	•	Bartlesville, OK 74004
	a lah	
Subscribed and sworn to before me	on this $\frac{277}{2}$ day of Nover	mber, 1999.
		
		Serene Schornick
A .		Notary Public
· · · · · · · · · · · · · · · · · · ·		

(SEAL)

NOTICE OF PUBLICATION

STATE OF NEW MEXICO : ENERGY, MINERALS AND NATURAL RESOURCES DEPARTMENT OIL CONSERVATION DIVISION

Notice is hereby given that pursuant to New Mexico Oil Conservation Division Regulations, the following Stage 1 Abatement Plan Proposal has been submitted to the Director of the Oil Conservation Division, 2040 South Pacheco, Santa Fe, New Mexico 87505, Telephone (505) 827-7131:

Phillips Pipe Line Company, Anthony C. Walker, Project Manager, Telephone (918) 661-3557, 3B11 Adams Bldg., Bartlesville, Oklahoma 79702, has submitted a Stage 1 Abatement Plan Proposal for the East Hobbs Junction Leak Site, located south of Hobbs, New Mexico in Unit N of Section 8, Township 19 South, Range 38 East, NMPM, Lea County, New Mexico. Phillips Pipe Line Company operates a crude oil pipeline at the site. Phase-separated hydrocarbons (PSH) have been observed on the ground water. The Stage 1 Abatement Plan Proposal presents the following subsurface investigation activities: determine site geology and hydrogeology; conduct a registered water well search within a 1 mile radius of the site; install monitoring wells; collect soil samples for field screening and/or laboratory analysis from each boring; collect ground water samples for laboratory analysis from each monitoring well; obtain depth to ground water measurements and calculate the ground water gradient and direction; survey all well locations by a professional land surveyor registered in the State of New Mexico; and prepare a report summarizing field activities and laboratory results.

Any interested person may obtain further information from the Oil Conservation Division and may submit written comments to the Director of the Oil Conservation Division at the address given above. The Stage 1 Abatement Plan Proposal may be viewed at the above address or at the Oil Conservation Division Hobbs District Office, 1625 N. French Drive, Hobbs, New Mexico 88240, Telephone (505) 393-6161 between 8:00 a.m. and 4:00 p.m., Monday through Friday. Prior to ruling on any proposed Stage 1 Abatement Plan Proposal, the Director of the Oil Conservation Division shall allow at least thirty (30) days after the date of publication of this notice during which written comments may be submitted.

102595-98-B-0229

Domestic Return Receipt

PS Form 3811, December 1994

ur RETURN ADDRESS completed on the reverse side?	■ Print your name and address on the reverse of this form so that we card to you. ■ Attach this form to the front of the mailpiece, or on the back if space permit. ■ Write "Return Receipt Requested" on the mailpiece below the article. ■ The Return Receipt will show to whom the article was delivered and delivered. 3. Article Addressed to: Larry Kent Gray 3323 Sand Ridge Hobbs, NM 88241 5. Received By: (Print Name)	de does not de number. de the date de date de date de date de	1. Addressee's Address 2. Restricted Delivery Consult postmaster for fee. BETEOT Stered Certified	アンドー・ アン・・・・・・・・・・・・・・・・・・・・・・・・・・・・・・・・・・・
s vour	PS Form 3811 , December 1994	2595-98-B-02	29 Domestic Return Receipt	
the reverse sid	SENDER: Complete items 1 and/or 2 for additional services. Complete items 3, and 4a & b. Print your name and address on the reverse of this form so that return this card to you. Attach this form to the front of the mailpiece, or on the back if does not permit. Write "Return Receipt Requested" on the mailpiece below the artic. The Return Receipt will show to whom the article was delivered and delivered.	space	I also wish to receive the following services (for an extra fee): 1. Addressee's Address 2. Restricted Delivery Consult postmaster for fee.	
ADDRESS completed on	3. Article Addressed to: Hobbs City Manager Bo Thomas 300 N. Turner Hobbs, NM 88240	4b. Servi Regist Certifi Expres	GETEOT ice Type lered □ Insured	
YON RETU	5. Signature (Addressee) 8		ssee's Address (Only if requested se is paid) MESTIC RETURN RECEIPT	•
on the reverse side?	SENDER: Complete items 1 and/or 2 for additional services. Complete items 3, and 4a & b. Print your name and address on the reverse of this form so that we return this card to you. Attach this form to the front of the mailpiece, or on the back if spa does not permit. Write "Return Receipt Requested" on the mailpiece below the article not the transfer of the mailpiece was delivered and the delivered.		I also wish to receive the following services (for an extra fee): 1. Addressee's Address 2. Restricted Delivery Consult postmaster for fee. cle Number vice Type	-
N ADDRESS completed on	William Turner Natural Resources Trustee c/o American Ground Water Consultants 610 Gold St. SW - Suite 111 Albuquerque, NM 87102	4b. Service Registration Certification	fied COD Sess Mail Return Receipt for Merchandise of/Delivery	
s your RETURN	5. Signature (Addressee)6. Signature (Agent)PS Form 3811, December 1991 U.S.G.P.O.: 1992-307	and f	essee's Address (Only if requested see is paid)	
_==		ייטטע דונ	MESTIC RETURN RECEIPT	

e	SENDER:		I also wish to receive the	
side?	Complete items 1 and/or 2 for additional services.		following services (for an	
	 Complete items 3, 4a, and 4b. Print your name and address on the reverse of this form so that we 	can return this	extra fee):	
S	card to you.		1. Addressee's Address	ខ
Š	Attach this form to the front of the mailpiece, or on the back if space permit.	does not	1. Addressee's Address	Ξ
ē	■ Write "Return Receipt Requested" on the mailpiece below the article		2. Restricted Delivery	Se
the reverse	The Return Receipt will show to whom the article was delivered and delivered.	the date	Consult postmaster for fee.	Return Receipt Service
o T		do Aminio N	Number :	ĕ
0	3. Article Addressed to:	4a. Article	Anumber CC 1.C J.	ĕ
completed	•	İ		E .
굦.		4b. Service	Type	5
Ë		☐ Register	red Certified	Ē
္ပ	Bob Hamlett	1		
	P. O. Box 814	☐ Express	Maii 🔲 Insured	Ĕ
Щ	Hobbs, NM 88241	☐ Return Re	eceipt for Merchandise COD	Sn
ADDRESS	110003, 14141 0024)	7. Date of)eliver/	ី ច
9		1	18199	=
		111	13(01	Thank you for using
<u>~</u>	5. Received By: (Print Name)		ee's Address (Only if requested	¥
RETURN		and fee i	is paid)	<u>ā</u>
븼	6. Signature: (Addressee or Agent)		Ĭ	=
	o. Signature. (Addressee of Agent)			1
your	X Diffre formlet	İ		
S	PS Form 3811 , December 1994	2595-98-R-0229	Domestic Return Receipt	
_	rs romi 3011, December 1994		Bomestic Hetam Heccipt	Y
	The state of the s	· · · · · · · · · · · · · · · · · · ·		·
_		·		• ' !
side?	SENDER:		I also wish to receive the	. 6
. <u>S</u>	Complete items 1 and/or 2 for additional services. Complete items 3, and 4a & b.		following services (for an extra	
		hat we can	-	<u>.</u>
reverse	return this card to you.		fee):	≧ .
Š	 Attach this form to the front of the mailpiece, or on the back 	c if space	 Addressee's Address 	တို
			·	Ħ
Ĕ	 Write "Return Receipt Requested" on the mailpiece below the a The Return Receipt will show to whom the article was delivered 		2. Restricted Delivery	ē
<u></u>	delivered.	l	Consult postmaster for fee.	8
9	3. Article Addressed to:	4a. Artic	cle Number 3 £ T £ 0 T	Return Receipt Service
Ę			1001001	Ę
릇				. 夏
Ē	,	4b. Serv		æ .
0	Carolyn Luck	│	tered 🗀 insured	
U		_ nogro	tered 🗀 madred	2
S	P. O. Box 186	☐ Certif		2
ESS c	P. O. Box 186 Hobbs, NM 88240	☐ Certif	ied ☐ COD ss Mail ☐ Return Receipt for	2
ORESS o	P. O. Box 186 Hobbs, NM 88240	☐ Certif	ied COD ss Mail Return Receipt for Merchandise	using
DDRESS o	P. O. Box 186 Hobbs, NM 88240	☐ Certif	ied ☐ COD ss Mail ☐ Return Receipt for	for using
ADDRESS completed on the	P. O. Box 186 Hobbs, NM 88240	☐ Certif	ied COD ss Mail Return Receipt for Merchandise	for using
Z	P. O. Box 186 Hobbs, NM 88240	Certif	ied COD ss Mail Return Receipt for Merchandise of Delivery	you for using
Z	P. O. Box 186 Hobbs, NM 88240 5. Signerare (Addressee)	Certif	ied COD ss Mail Return Receipt for Merchandise of Delivery cssee's Address (Only if requested	you for using
Z	5. Signeture (Addressee)	Certif	ied COD ss Mail Return Receipt for Merchandise of Delivery	you for using
Z	P. O. Box 186 Hobbs, NM 88240 5. Signature (Addressee) 6. Signature (Agent)	Certif	ied COD ss Mail Return Receipt for Merchandise of Delivery cssee's Address (Only if requested	you for using
Z	5. Signeture (Addressee)	Certif	ied COD ss Mail Return Receipt for Merchandise of Delivery cssee's Address (Only if requested	you for using
Z	5. Signeture (Addressee) 6. Signature (Agent)	Certif Expre 7. Date 8. Addre	ied COD SS Mail Return Receipt for Merchandise of Delivery SSSee's Address (Only if requested see is paid)	Thank you for using
	5. Signeture (Addressee)	Certif Expre 7. Date 8. Addresend for	ied COD ss Mail Return Receipt for Merchandise of Delivery cssee's Address (Only if requested	Thank you for using
Z	5. Signeture (Addressee) 6. Signature (Agent)	Certif Expre 7. Date 8. Addresend for	ied COD SS Mail Return Receipt for Merchandise of Delivery SSSee's Address (Only if requested see is paid)	Thank you for using
S Is your RETURN	5. Signature (Addressee) 6. Signature (Agent) PS Form 3811, December 1991 & U.S.G.P.O.: 1992-30	Certif Expre 7. Date 8. Addresend for	ied COD SS Mail Return Receipt for Merchandise of Delivery SSSee's Address (Only if requested see is paid)	Thank you for using
S Is your RETURN	5. Signature (Addressee) 6. Signature (Agent) PS Form 3811, December 1991 & U.S.G.P.O.: 1992-30 SENDER:	Certif Expre 7. Date 8. Addresend for	ied COD SS Mail Return Receipt for Merchandise of Delivery SSSee's Address (Only if requested see is paid)	Thank you for using
side? Is your RETURN	5. Signature (Addressee) 6. Signature (Agent) PS Form 3811, December 1991 & U.S.G.P.O.: 1992-30	Certif Expre 7. Date 8. Addre and fe	ied COD ss Mail Return Receipt for Merchandise of Delivery essee's Address (Only if requested see is paid) MESTIC RETURN RECEIPT I also wish to receive the	Thank you for using
side? Is your RETURN	5. Signeture (Addressee) 6. Signature (Agent) PS Form 3811, December 1991 U.S.G.P.O.: 1992-30 SENDER: • Complete items 1 and/or 2 for additional services. • Complete items 3, and 4a & b. • Print your name and address on the reverse of this form so the service of the servi	Certif Expre 7. Date 8. Addre and fe	ied COD ss Mail Return Receipt for Merchandise of Delivery essee's Address (Only if requested see is paid) MESTIC RETURN RECEIPT I also wish to receive the	Thank you for using
side? Is your RETURN	5. Signature (Addressee) 6. Signature (Agent) PS Form 3811, December 1991 & U.S.G.P.O.: 1992-30 SENDER: • Complete items 1 and/or 2 for additional services. • Complete items 3, and 4a & b. • Print your name and address on the reverse of this form so the return this card to you.	Certif Expre 7. Date 8. Addre and fe	ied COD ss Mail Return Receipt for Merchandise of Delivery essee's Address (Only if requested see is paid) MESTIC RETURN RECEIPT I also wish to receive the	Thank you for using
side? Is your RETURN	5. Signature (Addressee) 6. Signature (Agent) PS Form 3811, December 1991 U.S.G.P.O.: 1992-30 SENDER: • Complete items 1 and/or 2 for additional services. • Complete items 3, and 4a & b. • Print your name and address on the reverse of this form so the return this card to you. • Attach this form to the front of the mailpiece, or on the back	Certif Expre 7. Date 8. Addre and fe	ied COD ss Mail Return Receipt for Merchandise of Delivery essee's Address (Only if requested see is paid) MESTIC RETURN RECEIPT I also wish to receive the	Thank you for using
reverse side? Is your RETURN	5. Signature (Addressee) 6. Signature (Agent) PS Form 3811, December 1991 U.S.G.P.O.: 1992-30 SENDER: • Complete items 1 and/or 2 for additional services. • Complete items 3, and 4a & b. • Print your name and address on the reverse of this form so the return this card to you. • Attach this form to the front of the mailpiece, or on the back does not permit.	Certif Expre 7. Date 8. Addre and fe	ied COD ss Mail Return Receipt for Merchandise of Delivery essee's Address (Only if requested see is paid) MESTIC RETURN RECEIPT I also wish to receive the	Thank you for using
the reverse side? Is your RETURN	5. Signature (Addressee) 6. Signature (Agent) PS Form 3811, December 1991 & U.S.G.P.O.: 1992-30 SENDER: • Complete items 1 and/or 2 for additional services. • Complete items 3, and 4a & b. • Print your name and address on the reverse of this form so the return this card to you. • Attach this form to the front of the mailpiece, or on the back does not permit. • Write "Return Receipt Requested" on the mailpiece below the are • The Return Receipt will show to whom the article was delivered	Certif Expre 7. Date 8. Addre and fe and fe certif 107-530 DO	ied COD ss Mail Return Receipt for Merchandise of Delivery essee's Address (Only if requested see is paid) MESTIC RETURN RECEIPT I also wish to receive the	Thank you for using
the reverse side? Is your RETURN	5. Signature (Addressee) 6. Signature (Agent) PS Form 3811, December 1991 U.S.G.P.O.: 1992-30 SENDER: Complete items 1 and/or 2 for additional services. Complete items 3, and 4a & b. Print your name and address on the reverse of this form so the return this card to you. Attach this form to the front of the mailpiece, or on the back does not permit. Write "Return Receipt Requested" on the mailpiece below the are. The Return Receipt will show to whom the article was delivered delivered.	Certif Expre 7. Date 8. Addre and fe and fe and fe certification of the	ied COD ss Mail Return Receipt for Merchandise of Delivery essee's Address (Only if requested see is paid) MESTIC RETURN RECEIPT I also wish to receive the	Thank you for using
the reverse side? Is your RETURN	5. Signature (Addressee) 6. Signature (Agent) PS Form 3811, December 1991 & U.S.G.P.O.: 1992-30 SENDER: • Complete items 1 and/or 2 for additional services. • Complete items 3, and 4a & b. • Print your name and address on the reverse of this form so the return this card to you. • Attach this form to the front of the mailpiece, or on the back does not permit. • Write "Return Receipt Requested" on the mailpiece below the are • The Return Receipt will show to whom the article was delivered	Certif Expre 7. Date 8. Addre and fe and fe and fe certification of the	ied COD ss Mail Return Receipt for Merchandise of Delivery essee's Address (Only if requested see is paid) MESTIC RETURN RECEIPT I also wish to receive the	Thank you for using
the reverse side? Is your RETURN	5. Signature (Addressee) 6. Signature (Agent) PS Form 3811, December 1991 U.S.G.P.O.: 1992-30 SENDER: Complete items 1 and/or 2 for additional services. Complete items 3, and 4a & b. Print your name and address on the reverse of this form so the return this card to you. Attach this form to the front of the mailpiece, or on the back does not permit. Write "Return Receipt Requested" on the mailpiece below the are. The Return Receipt will show to whom the article was delivered delivered.	Certif Expre 7. Date 8. Addre and fe and fe and fe certification of the	ied COD ss Mail Return Receipt for Merchandise of Delivery essee's Address (Only if requested see is paid) MESTIC RETURN RECEIPT I also wish to receive the	Thank you for using
the reverse side? Is your RETURN	5. Signature (Addressee) 6. Signature (Agent) PS Form 3811, December 1991 U.S.G.P.O.: 1992-30 SENDER: • Complete items 1 and/or 2 for additional services. • Complete items 3, and 4a & b. • Print your name and address on the reverse of this form so the return this card to you. • Attach this form to the front of the mailpiece, or on the back does not permit. • Write "Return Receipt Requested" on the mailpiece below the are • The Return Receipt will show to whom the article was delivered delivered. 3. Article Addressed to:	Certif Expre 7. Date 8. Addre and fe and fe and fe and fe 4a. Artic	ied COD ss Mail Return Receipt for Merchandise of Delivery essee's Address (Only if requested see is paid) MESTIC RETURN RECEIPT I also wish to receive the	Thank you for using
the reverse side? Is your RETURN	5. Signature (Addressée) 6. Signature (Agent) PS Form 3811, December 1991 • U.S.G.P.O.: 1992-30 SENDER: • Complete items 1 and/or 2 for additional services. • Complete items 3, and 4a & b. • Print your name and address on the reverse of this form so the return this card to you. • Attach this form to the front of the mailpiece, or on the back does not permit. • Write "Return Receipt Requested" on the mailpiece below the are • The Return Receipt will show to whom the article was delivered delivered. 3. Article Addressed to: Lea County Commissioner	Certif Expre 7. Date 8. Addre and fe and fe and fe and fe 4a. Artic 4b. Servi	Return Receipt for Merchandise of Delivery Sesse's Address (Only if requested the is paid) MESTIC RETURN RECEIPT I also wish to receive the following services (for an extra fee): 1. Addressee's Address 2. Restricted Delivery Consult postmaster for fee.	Return Receipt Service. Thank you for using
the reverse side? Is your RETURN	5. Signature (Addressee) 6. Signature (Agent) PS Form 3811, December 1991 • U.S.G.P.O.: 1992-30 SENDER: • Complete items 1 and/or 2 for additional services. • Complete items 3, and 4a & b. • Print your name and address on the reverse of this form so the return this card to you. • Attach this form to the front of the mailpiece, or on the back does not permit. • Write "Return Receipt Requested" on the mailpiece below the are • The Return Receipt will show to whom the article was delivered delivered. 3. Article Addressed to: Lea County Commissioner Dennis Holmberg	Certif Expre- 7. Date 8. Addre and fe and fe and fe 27-530 DO The control of the	ied COD ss Mail Return Receipt for Merchandise of Delivery ssee's Address (Only if requested be is paid) MESTIC RETURN RECEIPT I also wish to receive the following services (for an extra fee): 1. Addressee's Address 2. Restricted Delivery Consult postmaster for fee. Ile-Number ice Type iered Insured	Return Receipt Service. Thank you for using
the reverse side? Is your RETURN	5. Signature (Addressée) 6. Signature (Agent) PS Form 3811, December 1991 • U.S.G.P.O.: 1992-30 SENDER: • Complete items 1 and/or 2 for additional services. • Complete items 3, and 4a & b. • Print your name and address on the reverse of this form so the return this card to you. • Attach this form to the front of the mailpiece, or on the back does not permit. • Write "Return Receipt Requested" on the mailpiece below the are • The Return Receipt will show to whom the article was delivered delivered. 3. Article Addressed to: Lea County Commissioner	Certifi Expres 7. Date 8. Addres and fe and fe and fe and fe brown beauticle number. and the date 4a. Artic 4b. Servi Regist Certifi	ied	Return Receipt Service. Thank you for using
the reverse side? Is your RETURN	5. Signature (Addressee) 6. Signature (Agent) PS Form 3811, December 1991 • U.S.G.P.O.: 1992-30 SENDER: • Complete items 1 and/or 2 for additional services. • Complete items 3, and 4a & b. • Print your name and address on the reverse of this form so the return this card to you. • Attach this form to the front of the mailpiece, or on the back does not permit. • Write "Return Receipt Requested" on the mailpiece below the are • The Return Receipt will show to whom the article was delivered delivered. 3. Article Addressed to: Lea County Commissioner Dennis Holmberg	Certif Expre- 7. Date 8. Addre and fe and fe and fe 27-530 DO The control of the	Return Receipt for Merchandise of Delivery sesse's Address (Only if requested be is paid) MESTIC RETURN RECEIPT I also wish to receive the following services (for an extra fee): 1. Addressee's Address 2. Restricted Delivery Consult postmaster for fee. Is Number ice Type ice Type ice Type ice Type ice GOD Return Receipt for	Return Receipt Service. Thank you for using
the reverse side? Is your RETURN	5. Signature (Addressee) 6. Signature (Agent) PS Form 3811, December 1991 • U.S.G.P.O.: 1992-30 SENDER: • Complete items 1 and/or 2 for additional services. • Complete items 3, and 4a & b. • Print your name and address on the reverse of this form so the return this card to you. • Attach this form to the front of the mailpiece, or on the back does not permit. • Write "Return Receipt Requested" on the mailpiece below the are • The Return Receipt will show to whom the article was delivered delivered. 3. Article Addressed to: Lea County Commissioner Dennis Holmberg 100 N. Main	Certifi Expre 7. Date 8. Addre and fe	Return Receipt for Merchandise of Delivery Delivery Desse's Address (Only if requested the is paid) MESTIC RETURN RECEIPT I also wish to receive the following services (for an extra fee): 1. Addressee's Address 2. Restricted Delivery Consult postmaster for fee. Ille Number Desired Insured Desired COD See Mail Return Receipt for Merchandise	Return Receipt Service. Thank you for using
the reverse side? Is your RETURN	5. Signature (Addressee) 6. Signature (Agent) PS Form 3811, December 1991 ★ U.S.G.P.O.: 1992-30 SENDER: • Complete items 1 and/or 2 for additional services. • Complete items 3, and 4a & b. • Print your name and address on the reverse of this form so the return this card to you. • Attach this form to the front of the mailpiece, or on the back does not permit. • Write "Return Receipt Requested" on the mailpiece below the are • The Return Receipt will show to whom the article was delivered delivered. 3. Article Addressed to: Lea County Commissioner Dennis Holmberg 100 N. Main Suite 4	Certifi Expre 7. Date 8. Addre and fe	Return Receipt for Merchandise of Delivery sesse's Address (Only if requested be is paid) MESTIC RETURN RECEIPT I also wish to receive the following services (for an extra fee): 1. Addressee's Address 2. Restricted Delivery Consult postmaster for fee. Is Number ice Type ice Type ice Type ice Type ice GOD Return Receipt for	Return Receipt Service. Thank you for using
the reverse side? Is your RETURN	5. Signature (Addressee) 6. Signature (Agent) PS Form 3811, December 1991 ★ U.S.G.P.O.: 1992-30 SENDER: • Complete items 1 and/or 2 for additional services. • Complete items 3, and 4a & b. • Print your name and address on the reverse of this form so the return this card to you. • Attach this form to the front of the mailpiece, or on the back does not permit. • Write "Return Receipt Requested" on the mailpiece below the are • The Return Receipt will show to whom the article was delivered delivered. 3. Article Addressed to: Lea County Commissioner Dennis Holmberg 100 N. Main Suite 4	Certifi Expre 7. Date 8. Addre and fe	Return Receipt for Merchandise of Delivery Delivery Desse's Address (Only if requested the is paid) MESTIC RETURN RECEIPT I also wish to receive the following services (for an extra fee): 1. Addressee's Address 2. Restricted Delivery Consult postmaster for fee. Ille Number Desired Insured Desired COD See Mail Return Receipt for Merchandise	Return Receipt Service. Thank you for using
the reverse side? Is your RETURN	5. Signature (Addressee) 6. Signature (Agent) PS Form 3811, December 1991 ★ U.S.G.P.O.: 1992-30 SENDER: • Complete items 1 and/or 2 for additional services. • Complete items 3, and 4a & b. • Print your name and address on the reverse of this form so the return this card to you. • Attach this form to the front of the mailpiece, or on the back does not permit. • Write "Return Receipt Requested" on the mailpiece below the are • The Return Receipt will show to whom the article was delivered delivered. 3. Article Addressed to: Lea County Commissioner Dennis Holmberg 100 N. Main Suite 4	Certifi Expres 7. Date 6 8. Addres and fe and fe and fe and fe 4a. Artic 4b. Servi Regist Certifi Expres 7. Date 6	Return Receipt for Merchandise of Delivery Dessee's Address (Only if requested per is paid) MESTIC RETURN RECEIPT I also wish to receive the following services (for an extra fee): 1. Addressee's Address 2. Restricted Delivery Consult postmaster for fee. Revumber Ide Number Ide Type Id	Return Receipt Service. Thank you for using
the reverse side? Is your RETURN	5. Signature (Addressee) 6. Signature (Agent) PS Form 3811, December 1991 & U.S.G.P.O.: 1992-30 SENDER: • Complete items 1 and/or 2 for additional services. • Complete items 3, and 4a & b. • Print your name and address on the reverse of this form so the return this card to you. • Attach this form to the front of the mailpiece, or on the back does not permit. • Write "Return Receipt Requested" on the mailpiece below the are 1. The Return Receipt will show to whom the article was delivered delivered. 3. Article Addressed to: Lea County Commissioner Dennis Holmberg 100 N. Main Suite 4 Lovington, NM 88260	Certifi Expres 7. Date 6 8. Addres and fe and fe and fe 4a. Artic 4b. Servi Regist Certifi Expres 7. Date 6	Return Receipt for Merchandise of Delivery Delivery Desse's Address (Only if requested the is paid) MESTIC RETURN RECEIPT I also wish to receive the following services (for an extra fee): 1. Addressee's Address 2. Restricted Delivery Consult postmaster for fee. Ille Number Desired Insured Desired COD See Mail Return Receipt for Merchandise	Return Receipt Service. Thank you for using
the reverse side? Is your RETURN	5. Signature (Addressee) 6. Signature (Agent) PS Form 3811, December 1991 • U.S.G.P.O.: 1992-30 SENDER: • Complete items 1 and/or 2 for additional services. • Complete items 3, and 4a & b. • Print your name and address on the reverse of this form so the return this card to you. • Attach this form to the front of the mailpiece, or on the back does not permit. • Write "Return Receipt Requested" on the mailpiece below the are • The Return Receipt will show to whom the article was delivered delivered. 3. Article Addressed to: Lea County Commissioner Dennis Holmberg 100 N. Main Suite 4 Lovington, NM 88260 5. Signature (Addressee)	Certifi Expres 7. Date 6 8. Addres and fe and fe and fe 4a. Artic 4b. Servi Regist Certifi Expres 7. Date 6	Return Receipt for Merchandise of Delivery sesse's Address (Only if requested be is paid) MESTIC RETURN RECEIPT I also wish to receive the following services (for an extra fee): 1. Addressee's Address 2. Restricted Delivery Consult postmaster for fee. Ile Number ice Type ice	Return Receipt Service. Thank you for using
the reverse side? Is your RETURN	5. Signature (Addressee) 6. Signature (Agent) PS Form 3811, December 1991 & U.S.G.P.O.: 1992-30 SENDER: • Complete items 1 and/or 2 for additional services. • Complete items 3, and 4a & b. • Print your name and address on the reverse of this form so the return this card to you. • Attach this form to the front of the mailpiece, or on the back does not permit. • Write "Return Receipt Requested" on the mailpiece below the are 1. The Return Receipt will show to whom the article was delivered delivered. 3. Article Addressed to: Lea County Commissioner Dennis Holmberg 100 N. Main Suite 4 Lovington, NM 88260	Certifi Expres 7. Date 6 8. Addres and fe and fe and fe 4a. Artic 4b. Servi Regist Certifi Expres 7. Date 6	Return Receipt for Merchandise of Delivery sesse's Address (Only if requested be is paid) MESTIC RETURN RECEIPT I also wish to receive the following services (for an extra fee): 1. Addressee's Address 2. Restricted Delivery Consult postmaster for fee. Ile Number ice Type ice	Thank you for using
the reverse side? Is your RETURN	5. Signature (Addressee) 6. Signature (Agent) PS Form 3811, December 1991 • U.S.G.P.O.: 1992-30 SENDER: • Complete items 1 and/or 2 for additional services. • Complete items 3, and 4a & b. • Print your name and address on the reverse of this form so the return this card to you. • Attach this form to the front of the mailpiece, or on the back does not permit. • Write "Return Receipt Requested" on the mailpiece below the are • The Return Receipt will show to whom the article was delivered delivered. 3. Article Addressed to: Lea County Commissioner Dennis Holmberg 100 N. Main Suite 4 Lovington, NM 88260 5. Signature (Addressee)	Certifi Expres 7. Date 6 8. Addres and fe and fe and fe 4a. Artic 4b. Servi Regist Certifi Expres 7. Date 6	Return Receipt for Merchandise of Delivery sesse's Address (Only if requested be is paid) MESTIC RETURN RECEIPT I also wish to receive the following services (for an extra fee): 1. Addressee's Address 2. Restricted Delivery Consult postmaster for fee. Ile Number ice Type ice	Return Receipt Service. Thank you for using
reverse side? Is your RETURN	5. Signature (Addressee) 6. Signature (Agent) PS Form 3811, December 1991 • U.S.G.P.O.: 1992-30 SENDER: • Complete items 1 and/or 2 for additional services. • Complete items 3, and 4a & b. • Print your name and address on the reverse of this form so the return this card to you. • Attach this form to the front of the mailpiece, or on the back does not permit. • Write "Return Receipt Requested" on the mailpiece below the are • The Return Receipt will show to whom the article was delivered delivered. 3. Article Addressed to: Lea County Commissioner Dennis Holmberg 100 N. Main Suite 4 Lovington, NM 88260 5. Signature (Addressee)	Certifi Expres 7. Date 6 8. Addres and fe and fe and fe and the date 4a. Artic 4b. Servi Regist Certifi Expres 7. Date 6 8. Addres and fe	Return Receipt for Merchandise of Delivery sesse's Address (Only if requested be is paid) MESTIC RETURN RECEIPT I also wish to receive the following services (for an extra fee): 1. Addressee's Address 2. Restricted Delivery Consult postmaster for fee. Ile Number ice Type ice	Return Receipt Service. Thank you for using

·				
de?	SENDER: Complete items 1 and/or 2 for additional services.		I also wish to receive the	ţ
) pis a	Complete items 3, 4a, and 4b. Print your name and address on the reverse of this form so that we	can return this	following services (for an extra fee):	, þ
reverse	card to you. Attach this form to the front of the mailpiece, or on the back if space does not		1. Addressee's Addre	ıss <u>ü</u>
Š	permit.		2. Restricted Delivery	
the	 Write "Return Receipt Requested" on the mailpiece below the articl The Return Receipt will show to whom the article was delivered and 	e number. d the date	Consult postmaster for fee.	0
==	delivered.	1 4 - A 4 - 1 - A		
9	3. Article Addressed to:	4a. Article N	TOTON	T &
ě		2 - 2	16160	<u> </u>
횰		4b. Service	7.6	਼ ਹੈ ਂ
S	Amoco Production	☐ Register		fied <u>a</u>
SS	200 North Loraine, Suite 1205 Midland, TX 79701	Express		ed 🚊
H	Withdrawa, 17 /7/01		ceipt for Merchandise	= 1
- 8		7. Date of D	elivery	ි දී
RETURN ADDRESS completed on	`	·/	1/-/277	Thank you for using Retur
翼	5. Received By: (Print Name)		é's Address' (Only if requeste	∌d ≨ 💃
		and fee is	s раю)	Ē
	6. Signature: (Addressee or Agent)			– 3
your	X (indu Shrant		•	ķ.
<u>8</u>		2595-98-B-0229	Domestic Return Rece	eipt
			,	

				 }
side?	SENDER: Complete items 1 and/or 2 for additional services.		I also wish to receive the	. 1
S	■ Complete items 3, 4a, and 4b.	Ataia	following services (for an	1
reverse	Print your name and address on the reverse of this form so that we card to you.		extra fee):	g
, Š	Attach this form to the front of the mailpiece, or on the back if space permit.	does not	1. Addressee's Addres	2 :
	■ Write "Return Receipt Requested" on the mailpiece below the article ■ The Return Receipt will show to whom the article was delivered and	e number.	2. Restricted Delivery	
the	delivered.		Consult postmaster for fee.	<u>₹</u>
6	3. Article Addressed to:	4a. Article N	umber TCTCAT	Receipt
completed			103132	
퓔	Mr. Ray Powell, Jr.	4b. Service	Type	eturn Heturn
ē	State Land Commissioner	☐ Registere	ed Certif	ied 🏖 🖰
	New Mexico State Land Office	☐ Express	Mail SAN Insure	ed 💆
. <u>ସ</u>	310 Old Santa Fe Trail	☐ Return Red	ceit for Merchandise (5) COD	is :
ADDRESS	Santa Fe, NM 87501	7. Date of D		
A	*			
Æ	5. Received By: (Print Name)	8. Addresse	e's Address (Only it requeste	
긥	Eule a Smith	and fee is		Tan .
BET	6. \$ignature: (Addressee or Agent)		8666-10	F
your	X			
8 y	DC Form 2011 December 1004	595-98-B-0229	Domestic Return Rece	int
	PS Form 3811 , December 1994	.000 00 D-0220	Domestic Herum Hece	η ρ ι ;
,	nd address to the state of the		<u> </u>	
	SENDER:		T	<u> </u>
side?	■ Complete items 1 and/or 2 for additional services.		I also wish to receive the	•
			following services (for an	1
ers	card to you.		extra fee):	ن و
ē	■ Attach this form to the front of the mailpiece, or on the back if spac permit. With Party Resolut Consequence (1)		1. Addressee's Addressee	
ഉ	■ Write "Return Receipt Requested" on the mailpiece below the artic ■ The Return Receipt will show to whom the article was delivered an	le number. d the date	2. Restricted Delivery	, S e
Ĕ	delivered. 3. Article Addressed to:		Consult postmaster for fee	· <u>草</u>
. g	3. Atticle Addressed (o:	4a. Article N	Number	
<u>e</u>			<u>.5-180</u> 1	. Œ
ᅙ	TEXACO, INC.	4b. Service	Туре	
ទ	ATTN: Marte D. Lightstone	Register	ed ☐ Certi	
SS	500 Marquette Ave., NW Suite 1100	☐ Express		
H	Albuquerque, NM 87102	Return Re	ceipt for Merchandise COD	n is
a		7. Date of D	elivery / m n=	قِ —
٧			11-8-79	Thank you for using
图	5. Received By (Frint Name)	8. Addresse	e's Address (Only if requeste	ad 5
H	Jr. Hows	and fee is	s paid)	au
Ē	6. Signature: (Addressee or Agent)	1		두
your <u>BETURN ADDRESS</u> completed on the reverse	X			
ls y	DC 5 2014 D	595-98 B 0220	Domostic Details	ind
	102	595-98-B-0229	Domestic Return Rece	eipt

102595-98-B-0229 Domestic Return Receipt

BARTLESVILLE, OKLAHOMA 74004

Kay Grotbeck
--RR-3, Box-109 JK
Santa Fe, NM 87505-9532

01522E0288

STATE OF NEW MEXICO



ENERGY MINERALS AND NATURAL RESOURCES DEPARTMENT

OIL CONSERVATION DIVISION

2040 S. PACHECO
SANTA FE: NEW, MEXICO 87505

October 26, 1999

CERTIFIED MAIL RETURN RECEIPT NO: Z-274-520-722

Mr Anthony C: Walker
Phillips Pipeline Company
3B11 Adams Bldg:
Bartlesville, Oklahoma 74004

RE: GROUND WATER ABATEMENT PLAN (AP-15)

EAST HOBBS JUNCTION : LEA COUNTY, NEW MEXICO

Dear Mr. Walker

The New Mexico Oil Conservation Division (OCD) has reviewed Phillips Pipeline Company's (PPL) September 15, 1999 "GROUND WATER ABATEMENT PLAN, EAST HOBBS JUNCTION LEAK SITE, PHILLIPS PIPE LINE COMPANY". This document contains PPL's Stage I Abatement Plan Proposal for investigating soil and ground water contamination resulting from a crude oil spill at PPL's East Hobbs Junction Line leak site in Unit N, Section 8, Township 19 South, Range 38 East, NMPM, Lea County, New Mexico.

The OCD has determined that the above referenced Stage 1. Abatement Plan Proposal is administratively complete. Before the OCD can complete a review of the Stage 1 proposal, the OCD requires that:

- 1. PPL issue by November 10, 1999 the attached public notice of the Stage 1 proposal in the Albuquerque Journal, Hobbs News-Sun and the Lovington Daily Leader pursuant to OCD Rule 19.G.(2).
- 2. Prior to issuing the public notice, PPL shall issue written notice of the Stage 1 proposal pursuant to OCD Rule 19.G.(1). Enclosed you will find a 3.5" disk containing a "WordPerfect" listing of "those persons, as identified by the Director, who have requested notification" pursuant to OCD Rule 19.G.(1).(d) and the contact for the New Mexico Trustee for Natural Resources.

Please provide the OCD with proof of notice as soon as possible upon completing issuance of the written and public notice.

If you have any questions; please contact Bill Olson of my staff at (505) 827-7154.

Sincerely,

Roger C. Anderson

Environmental Bureau Chief

xc: Chris Williams, OCD Hobbs District Office

NOTICE OF PUBLICATION

STATE OF NEW MEXICO ENERGY, MINERALS AND NATURAL RESOURCES DEPARTMENT OIL CONSERVATION DIVISION

Notice is hereby given that pursuant to New Mexico Oil Conservation Division Regulations, the following Stage 1 Abatement Plan Proposal has been submitted to the Director of the Oil Conservation Division, 2040 South Pacheco, Santa Fe, New Mexico 87505, Telephone (505) 827-7131:

Phillips Pipe Line Company, Anthony C. Walker, Project Manager, Telephone (918) 661-3557, 3B11 Adams Bldg.; Bartlesville, Oklahoma 79702, has submitted a Stage 1 Abatement Plan Proposal for the East Hobbs Junction Leak Site, located south of Hobbs, New Mexico in Unit N of Section 8, Township 19 South, Range 38 East, NMPM, Lea County, New Mexico. Phillips Pipe Line Company operates a crude oil pipeline at the site. Phase-separated hydrocarbons (PSH) have been observed on the ground water. The Stage 1 Abatement Plan Proposal presents the following subsurface investigation activities: determine site geology and hydrogeology; conduct a registered water well search within a 1 mile radius of the site; install monitoring wells; collect soil samples for field screening and/or laboratory analysis from each boring; collect ground water samples for laboratory analysis from each monitoring well; obtain depth to ground water measurements and calculate the ground water gradient and direction; survey all well locations by a professional land surveyor registered in the State of New Mexico; and prepare a report summarizing field activities and laboratory results.

Any interested person may obtain further information from the Oil Conservation Division and may submit written comments to the Director of the Oil Conservation Division at the address given above. The Stage 1 Abatement Plan Proposal may be viewed at the above address or at the Oil Conservation Division Hobbs District Office, 1625 N. French Drive, Hobbs, New Mexico 88240, Telephone (505) 393-6161 between 8:00 a.m. and 4:00 p.m., Monday through Friday. Prior to ruling on any proposed Stage 1 Abatement Plan Proposal, the Director of the Oil Conservation Division shall allow at least thirty (30) days after the date of publication of this notice during which written comments may be submitted:



May 4, 1999

Spill Update
West Texas Area - New Mexico
Phillips Pipe Line Company

Mr. Roger Anderson New Mexico Oil Conservation Division 2040 S. Pacheco St. Santa Fe, NM 87505

Dear Mr. Anderson:

This letter serves to update the status of a release that occurred on March 23, 1999. In the initial C-141 report, Phillips Pipe Line Company stated that the vertical extent had not yet been determined. Upon further investigation, PPL has determined that groundwater has been impacted at this leak site. PPL reported this observation verbally to Roger Anderson on April 28, 1999.

Three permanent monitoring wells have been installed. An abatement plan will follow upon request from the NMOCD.

If you need more information regarding this notification, please contact me at 918-661-3557.

Sincerely,

Anthony "Tony" C. Walker

Phillips Pipe Line Company

Staff Environmental Representative

Anthony Challer

3 B11 Adams Building

ACW: NMCOTSpillUpdate.doc