District I
1625 N. French Dr., Hobbs, NM 88240
District II
811 S. First St., Artesia, NM 88210
District III
1000 Rio Brazos Road, Aztec, NM 87410
District IV
1220 S. St. Francis Dr., Santa Fe, NM 87505

Responsible Party

State of New Mexico Energy Minerals and Natural Resources Department

Oil Conservation Division 1220 South St. Francis Dr. Santa Fe, NM 87505 Form C-141
Revised August 24, 2018
Submit to appropriate OCD District office

Incident ID	NRM2010143902
District RP	
Facility ID	
Application ID	

Release Notification

Responsible Party

OGRID

Contact Nam	Contact Name Contact Te		elephone			
Contact email Incident #		(assigned by OCD)				
Contact mail	ing address			1		
Latitude				of Release So Longitude _ imal degrees to 5 decin		
Site Name				Site Type		
Date Release	Discovered			API# (if app	licable)	
Unit Letter	Section	Township	Range	Coun	ity	
	Material		Nature and	Volume of I	justification for th	ne volumes provided below)
Crude Oil		Volume Released				overed (bbls)
☐ Produced	roduced Water Volume Released (bbls)				overed (bbls)	
			on of total dissolv vater >10,000 mg/		Yes 1	No
Condensa	ite	Volume Released			Volume Reco	overed (bbls)
Natural G	ias	Volume Released	l (Mcf)		Volume Reco	overed (Mcf)
Other (des	scribe)	Volume/Weight	Released (provide	units)	Volume/Wei	ight Recovered (provide units)
Cause of Rele	ease					

- 73		-		0
$-\nu$	age	~	01	r.
1	uge	4	v_{I}	

Incident ID	NRM2010143902
District RP	
Facility ID	
Application ID	

Was this a major release as defined by 19.15.29.7(A) NMAC? ☐ Yes ☐ No	If YES, for what reason(s) does the responsible party consider this a major release?
If YES, was immediate no	otice given to the OCD? By whom? To whom? When and by what means (phone, email, etc)?
	Initial Response
The responsible p	party must undertake the following actions immediately unless they could create a safety hazard that would result in injury
The impacted area has	sase has been stopped. s been secured to protect human health and the environment.
	ecoverable materials have been removed and managed appropriately.
has begun, please attach a	AC the responsible party may commence remediation immediately after discovery of a release. If remediation a narrative of actions to date. If remedial efforts have been successfully completed or if the release occurred at area (see 19.15.29.11(A)(5)(a) NMAC), please attach all information needed for closure evaluation.
regulations all operators are public health or the environm failed to adequately investiga	rmation given above is true and complete to the best of my knowledge and understand that pursuant to OCD rules and required to report and/or file certain release notifications and perform corrective actions for releases which may endanger nent. The acceptance of a C-141 report by the OCD does not relieve the operator of liability should their operations have atte and remediate contamination that pose a threat to groundwater, surface water, human health or the environment. In f a C-141 report does not relieve the operator of responsibility for compliance with any other federal, state, or local laws
Printed Name:	Title:
Signature: UM	Date:
email:	Telephone:
OCD Only	
Received by: Ramona	Marcus Date: 4/10/2020

Received by OCD: 4/9/2020 10:27:24 AM Form C-141 State of New Mexico Page 3 Oil Conservation Division

	1 48000
Incident ID	NRM2010143902
District RP	
Facility ID	
Application ID	

Site Assessment/Characterization

This information must be provided to the appropriate district office no later than 90 days after the release discovery date.

What is the shallowest depth to groundwater beneath the area affected by the release?	(ft bgs)		
Did this release impact groundwater or surface water?	☐ Yes ☐ No		
Are the lateral extents of the release within 300 feet of a continuously flowing watercourse or any other significant watercourse?	☐ Yes ☐ No		
Are the lateral extents of the release within 200 feet of any lakebed, sinkhole, or playa lake (measured from the ordinary high-water mark)?	☐ Yes ☐ No		
Are the lateral extents of the release within 300 feet of an occupied permanent residence, school, hospital, institution, or church?	☐ Yes ☐ No		
Are the lateral extents of the release within 500 horizontal feet of a spring or a private domestic fresh water well used by less than five households for domestic or stock watering purposes?	☐ Yes ☐ No		
Are the lateral extents of the release within 1000 feet of any other fresh water well or spring?	☐ Yes ☐ No		
Are the lateral extents of the release within incorporated municipal boundaries or within a defined municipal fresh water well field?	☐ Yes ☐ No		
Are the lateral extents of the release within 300 feet of a wetland?	☐ Yes ☐ No		
Are the lateral extents of the release overlying a subsurface mine?	☐ Yes ☐ No		
Are the lateral extents of the release overlying an unstable area such as karst geology?	☐ Yes ☐ No		
Are the lateral extents of the release within a 100-year floodplain?	☐ Yes ☐ No		
Did the release impact areas not on an exploration, development, production, or storage site?	☐ Yes ☐ No		
Attach a comprehensive report (electronic submittals in .pdf format are preferred) demonstrating the lateral and vertical extents of soil contamination associated with the release have been determined. Refer to 19.15.29.11 NMAC for specifics.			
Characterization Report Checklist: Each of the following items must be included in the report.			
Scaled site map showing impacted area, surface features, subsurface features, delineation points, and monitoring wells. Field data Data table of soil contaminant concentration data Depth to water determination Determination of water sources and significant watercourses within ½-mile of the lateral extents of the release Boring or excavation logs Photographs including date and GIS information Topographic/Aerial maps Laboratory data including chain of custody			

If the site characterization report does not include completed efforts at remediation of the release, the report must include a proposed remediation plan. That plan must include the estimated volume of material to be remediated, the proposed remediation technique, proposed sampling plan and methods, anticipated timelines for beginning and completing the remediation. The closure criteria for a release are contained in Table 1 of 19.15.29.12 NMAC, however, use of the table is modified by site- and release-specific parameters.

Received by OCD: 4/9/2020 10:27:24 AM Form C-141 State of New Mexico Page 4 Oil Conservation Division

Incident ID NRM2010143902
District RP
Facility ID
Application ID

I hereby certify that the information given above is true and complete to the regulations all operators are required to report and/or file certain release not public health or the environment. The acceptance of a C-141 report by the Gailed to adequately investigate and remediate contamination that pose a threaddition, OCD acceptance of a C-141 report does not relieve the operator of and/or regulations.	fications and perform corrective actions for releases which may endanger OCD does not relieve the operator of liability should their operations have eat to groundwater, surface water, human health or the environment. In
Printed Name:	
Printed Name: Signature:	Date:
email:	Telephone:
OCD Only	
Received by: Ramona Marcus	Date:4/10/2020

Received by OCD: 4/9/2020 10:27:24 AM Form C-141 State of New Mexico Page 6 Oil Conservation Division

	Page 5 of	8
Incident ID	NRM2010143902	
District RP		
Facility ID		
Application ID		

Closure


The responsible party must attach information demonstrating they have complied with all applicable closure requirements and any conditions or directives of the OCD. This demonstration should be in the form of a comprehensive report (electronic submittals in .pdf format are preferred) including a scaled site map, sampling diagrams, relevant field notes, photographs of any excavation prior to backfilling, laboratory data including chain of custody documents of final sampling, and a narrative of the remedial activities. Refer to 19.15.29.12 NMAC.


Closure Report Attachment Checklist: Each of the following items must be included in the closure report.

A scaled site and sampling diagram as described in 19.15.29.11 NMAC		
Photographs of the remediated site prior to backfill or photos of the liner integrity if applicable (Note: appropriate OCD District office must be notified 2 days prior to liner inspection)		
☐ Laboratory analyses of final sampling (Note: appropriate ODC	C District office must be notified 2 days prior to final sampling)	
☐ Description of remediation activities		
and regulations all operators are required to report and/or file certain may endanger public health or the environment. The acceptance of	nediate contamination that pose a threat to groundwater, surface water, a C-141 report does not relieve the operator of responsibility for tions. The responsible party acknowledges they must substantially neditions that existed prior to the release or their final land use in CD when reclamation and re-vegetation are complete. Title:	
	Telephone.	
OCD Only		
Received by: Ramona Marcus	Date: 4/10/2020	
	of liability should their operations have failed to adequately investigate and water, human health, or the environment nor does not relieve the responsible or regulations.	
Closure Approved by:	Date:	
Printed Name:	Title:	


Remuda 500 Tank Battery

Spill Date: 3/28/2020





NRM2010143902





Location:	Remuda 500 Tank Battery		
Spill Date:	3/28/2020		
	Area 1		
Approximate A	rea =	224.50	cu. ft.
VOLUME OF LEAK			
Total Produced	Water =	40.00	bbls

TOTAL VOLUME OF LEAK		
Total Produced Water =	40.00 bbls	
TOTAL VOLUME RECOVERED		
Total Produced Water =	40.00 bbls	