Form 3160-3 (June 2015)

FORM APPROVED OMB No. 1004-0137 Expires: January 31, 2018

UNITED STATES
DEPARTMENT OF THE INTERIOR
RUREAU OF LAND MANAGEMENT

5. Lease Serial No.

BUREAU OF LAND MANA	AGEMENT		INIVINIVIU405444		
APPLICATION FOR PERMIT TO D	RILL OR REENTER		6. If Indian, Allotee	or Tribe Nan	ne
1a. Type of work:	EENTER		7. If Unit or CA Agre	ement, Nam	ne and No.
1b. Type of Well: ✓ Oil Well ☐ Gas Well ☐ Ot	ther				
	ngle Zone Multiple Zone		8. Lease Name and V		
re. Type of Completion. Trydraune Placturing	igle Zolle		ALEUTIAN 10-3 FE	ID COM	
			714H		
Name of Operator     DEVON ENERGY PRODUCTION COMPANY LP			9. API Well No. 30 015 475	58	
3a. Address	3b. Phone No. (include area co	ode)	10. Field and Pool, o	r Explorator	y
333 West Sheridan Avenue, Oklahoma City, OK 73102	(800) 583-3866		WC 015G 08 S233	102C/WOL	FCAMP
4. Location of Well (Report location clearly and in accordance w	with any State requirements.*)		11. Sec., T. R. M. or		vey or Area
At surface SESE / 315 FSL / 460 FEL / LAT 32.312198	9 / LONG -103.7571257		SEC 10/T23S/R31E	E/NMP	
At proposed prod. zone $$ LOT 1 / 20 FNL / 430 FEL / LAT	32.3406814 / LONG -103.75	85522			
14. Distance in miles and direction from nearest town or post office	ce*		12. County or Parish	<b>I</b>	. State
15 D' 4 C 19	16 N. 6 . 1	17.6	EDDY	NN	<u>′1</u>
15. Distance from proposed* location to nearest 315 feet	16. No of acres in lease		ng Unit dedicated to th	is well	
property or lease line, ft. (Also to nearest drig. unit line, if any)	1320	320.0			
18. Distance from proposed location*	19. Proposed Depth	20. BLM	BIA Bond No. in file		
to nearest well, drilling, completed, applied for, on this lease, ft.	11730 feet / 21966 feet	FED: NN	MB000801		
21. Elevations (Show whether DF, KDB, RT, GL, etc.)	22. Approximate date work wi	ll start*	23. Estimated duration	on	
3420 feet	06/26/2021		45 days		
	24. Attachments				
The following, completed in accordance with the requirements of (as applicable)	Onshore Oil and Gas Order No	. 1, and the I	Hydraulic Fracturing ru	ile per 43 CF	R 3162.3-3
Well plat certified by a registered surveyor.	4. Bond to cover	the operation	ns unless covered by an	existing bon	d on file (see
2. A Drilling Plan.	Item 20 above)	<i>'</i>			
<ol><li>A Surface Use Plan (if the location is on National Forest Syster SUPO must be filed with the appropriate Forest Service Office)</li></ol>			rmation and/or plans as	may be reque	ested by the
501 O must be fired with the appropriate Polest Service Office	BLM.	specific info	mation and/or plans as	may be reque	sted by the
25. Signature	Name (Printed/Typed)			Date	
(Electronic Submission)	JENNY HARMS / Ph:	(800) 583-3	8866	06/25/2020	)
Title					
Regulatory Compliance Professional				<b>D</b> :	
Approved by (Signature) (Electronic Submission)	Name (Printed/Typed) Cody Layton / Ph: (575	S) 234 E0E0		Date 09/29/2020	)
Title	Office	7, 204-0909			<u>'</u>
Assistant Field Manager Lands & Minerals	Carlsbad Field Office				

Application approval does not warrant or certify that the applicant holds legal or equitable title to those rights in the subject lease which would entitle the applicant to conduct operations thereon.

Conditions of approval, if any, are attached.

Title 18 U.S.C. Section 1001 and Title 43 U.S.C. Section 1212, make it a crime for any person knowingly and willfully to make to any department or agency of the United States any false, fictitious or fraudulent statements or representations as to any matter within its jurisdiction.

Oil base muds are not to be used until fresh water zones are cased and cemented providing isolation from the oil or diesel. This includes synthetic oils. Oil based mud, drilling fluids and solids must be contained in a steel closed loop system

• Will require a directional survey with the C-104

(Continued on page 2)

Once the well is spud, to prevent ground water contamination through whole or partial conduits from the surface, the operator shall drill without interruption through the fresh water zone or zones and shall immediately set in cement the water protection string

KP 10/9/2020 GEO Review

\*(Instructions on page 2)

**Approval Date: 09/29/2020** 

District I

1625 N. French Dr., Hobbs, NM 88240 Phone: (575) 393-6161 Fax: (575) 393-0720

District II

811 S. First St., Artesia, NM 88210 Phone: (575) 748-1283 Fax: (575) 748-9720

<u>District III</u> 1000 Rio Brazos Road, Aztec, NM 87410

Phone: (505) 334-6178 Fax: (505) 334-6170 <u>District IV</u>

1220 S. St. Francis Dr., Santa Fe, NM 87505 Phone: (505) 476-3460 Fax: (505) 476-3462

#### State of New Mexico

# Energy, Minerals & Natural Resources Department OIL CONSERVATION DIVISION

1220 South St. Francis Dr. Santa Fe, NM 87505

Form C-102
Revised August 1, 2011
Submit one copy to appropriate
District Office

☐ AMENDED REPORT

#### WELL LOCATION AND ACREAGE DEDICATION PLAT

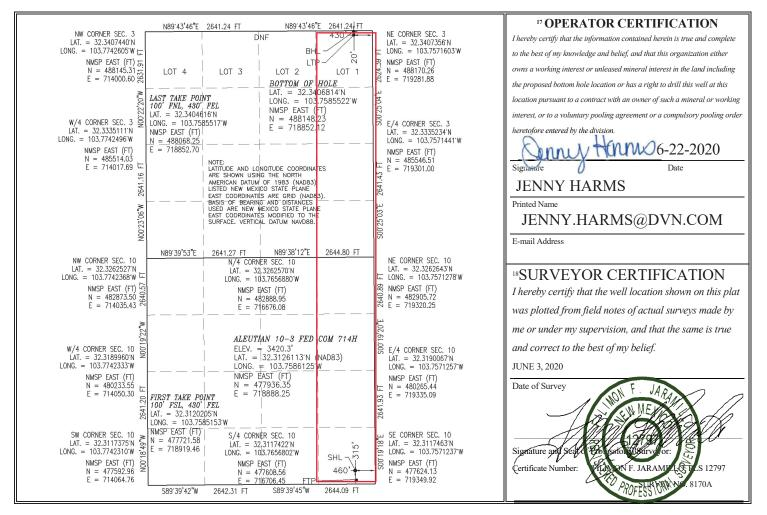
<sup>1</sup> API Number 30 015 47558		Pool Code 98123	WC 015 G08 S233102C Wolfcam	p			
<sup>4</sup> Property Code 323063	·		operty Name N 10-3 FED COM	<sup>6</sup> Well Number 714H			
<sup>7</sup> OGRID No.		8 OI	perator Name	<sup>9</sup> Elevation			
6137	DEV	DEVON ENERGY PRODUCTION COMPANY, L.P.					

#### Surface Location

UL or lot no.	Section	1 ownsnip	Kange	Lot Ian	Feet from the	North/South line	Feet from the	East/West line	County
P	10	23 S	31 E		315	SOUTH	460	EAST	EDDY
	•	•	пB	ottom H	ole Location	If Different Fro	om Surface		
UL or lot no.	Section	Township	Range	Lot Idn	Feet from the	North/South line	Feet from the	East/West line	County
1	3	23 S	31 E		20	NORTH	430	EAST	EDDY

1	3	23 S	31 E		20	NORTH	430	EAST	EDDY
12 Dedicated Acres	<sup>13</sup> Joint	or Infill	<sup>14</sup> Consolidatio	n Code			15 Order No.		
319.45									

No allowable will be assigned to this completion until all interests have been consolidated or a non-standard unit has been approved by the division.



ntent	X	As Drill	ed											
API#			]											
Ope	rator Nan	ne:	1			Prop	erty Na	ame:						Well Number
DEV	ON ENE	RGY PRO	DUCTION	ı co.,	L.P.	P. ALEUTIAN 10-3 FED COM								714H
	off Point (		Dange	Lot	Foot		From N	/c	Leat		Fron	> F /\A/	County	
UL P	10	Township 23S	Range 31E	Lot	Feet 50 FSL		From N	/3	Feet 430	FEL	From	n E/W	County EDDY	
Latitu 32.	<sup>de</sup> 311883(	00			Longitu -103	<sup>ide</sup> 3.7585	2000						NAD 83	
irst T UL <b>P</b>	Section	t (FTP)  Township 23S	Range <b>31E</b>	Lot	Feet <b>100</b>		From N	/S <b>H</b>	Feet <b>430</b>		From	n E/W	County <b>EDDY</b>	
Latitu			JIL	<u> </u>	Longitu	ıde	.7585				LAS		NAD 83	
UL	Section 3	Township 23S	Range <b>31E</b>	Lot 1	Feet <b>100</b>	From <b>NO</b> I	n N/S RTH	Feet <b>430</b>	5	From <b>EAS</b>	E/W	Count <b>EDD</b>	Y Y	
Latitu	de	<sup>233</sup> 404616	216	1	Longitu	ıde	3.758			EAS		NAD	83	
		defining w nfill well?	ell for the	Horizo	-	acing U	nit?		YES	]				
f infil			ride API i		_	erator	Name	and	l well	numb	er fo	r Defii	ning well	for Horizontal
Oper	rator Nan	ne:	<u> </u>			Prop	erty Na	ame:						Well Number

District I
1625 N. French Dr., Hobbs, NM 88240
District II
811 S. First St., Artesia, NM 88210
District III
1000 Rio Brazos Road, Aztec, NM 87410
District IV
1220 S. St. Francis Dr., Santa Fe, NM 87505

# State of New Mexico Energy, Minerals and Natural Resources Department

Submit Original to Appropriate District Office

Oil Conservation Division 1220 South St. Francis Dr. Santa Fe, NM 87505

#### GAS CAPTURE PLAN

Date: June 8, 2020	
⊠ Original	Devon & OGRID No.: <u>Devon Energy Production Co., L.P.</u> 6137
☐ Amended - Reason for Amendment:	

This Gas Capture Plan outlines actions to be taken by the Devon to reduce well/production facility flaring/venting for new completion (new drill, recomplete to new zone, re-frac) activity.

Note: Form C-129 must be submitted and approved prior to exceeding 60 days allowed by Rule (Subsection A of 19.15.18.12 NMAC).

#### Well(s)/Production Facility - Name of facility

The well(s) that will be located at the production facility are shown in the table below.

Well Name	API		SHL	FOOTAG	ES		Expected MCF/D	Flared or Vented	COMMENTS
Aleutian 10-3 Fed Com 614H		10-23S-31E	490	FEL	315	FSL			GALAPAGOS 14 CTB 2
Aleutian 10-3 Fed Com 714H		10-23S-31E	460	FEL	315	FSL			GALAPAGOS 14 CTB 2
Aleutian 10-3 Fed Com 334H		10-23S-31E	430	FEL	315	FSL			GALAPAGOS 14 CTB 2
Aleutian 10-3 Fed Com 613H		10-23S-31E	1747	FEL	640	FSL			ALEUTIAN 10 CTB 3
Aleutian 10-3 Fed Com 713H		10-23S-31E	1717	FEL	640	FSL			ALEUTIAN 10 CTB 3
Aleutian 10-3 Fed Com 333H		10-23S-31E	1687	FEL	640	FSL			ALEUTIAN 10 CTB 3
Aleutian 10-3 Fed Com 612H		10-23S-31E	1859	FWL	325	FSL			ALEUTIAN 10 CTB 3
Aleutian 10-3 Fed Com 712H		10-23S-31E	1889	FWL	325	FSL			ALEUTIAN 10 CTB 3
Aleutian 10-3 Fed Com 332H		10-23S-31E	1919	FWL	325	FSL			ALEUTIAN 10 CTB 3
Aleutian 10-3 Fed Com 611H		10-23S-31E	730	FWL	375	FSL			ALEUTIAN 10 CTB 3
Aleutian 10-3 Fed Com 711H		10-23S-31E	760	FWL	375	FSL			ALEUTIAN 10 CTB 3
Aleutian 10-3 Fed Com 331H		10-23S-31E	790	FWL	375	FSL			ALEUTIAN 10 CTB 3

#### **Gathering System and Pipeline Notification**

Well(s) will be connected to a production facility after flowback operations are complete, if DCP system is in place. The gas produced from production facility is dedicated to <u>DCP</u> and will be connected to <u>DCP</u> low/high pressure gathering system located in Lea County, New Mexico. It will require 0' of pipeline to connect the facility to low/high pressure gathering system. <u>Devon</u> provides (periodically) to <u>DCP</u> a drilling, completion and estimated first production date for wells that are scheduled to be drilled in the foreseeable future. In addition, <u>Devon</u> and <u>DCP</u> have periodic conference calls to discuss changes to drilling and completion schedules. Gas from these wells will be processed at <u>DCP</u> Processing Plant located in the reference table. The actual flow of the gas will be based on compression operating parameters and gathering system pressures.

Flowback Strategy: After the fracture treatment/completion operations, well(s) will be produced to temporary production tanks and gas will be flared or vented. During flowback, the fluids and sand content will be monitored. When the produced fluids contain minimal sand, the wells will be turned to production facilities. Gas sales should start as soon as the wells start flowing through the production facilities, unless there are operational issues on <u>DCP</u> system at that time. Based on current information, it is <u>Devon's</u> belief the system can take this gas upon completion of the well(s).

Safety requirements during cleanout operations from the use of underbalanced air cleanout systems may necessitate that sand and non-pipeline quality gas be vented and/or flared rather than sold on a temporary basis.

#### Alternatives to Reduce Flaring

Below are alternatives considered from a conceptual standpoint to reduce the amount of gas flared.

- Power Generation On lease
  - o Only a portion of gas is consumed operating the generator, remainder of gas will be flared
- Compressed Natural Gas On lease
  - Gas flared would be minimal, but might be uneconomical to operate when gas volume declines
- NGL Removal On lease
  - o Plants are expensive, residue gas is still flared, and uneconomical to operate when gas volume declines

#### **Reference Table:**

DCP Plant locations Artesia Sec. 7, T18S, R28E, Eunice Sec. 5, T21S, R36E Linam Sec. 6, T19S, R37E Zia II Sec. 19, T19S, R32E

# **WCDSC Permian NM**

Eddy County (NAD 83 NM Eastern) Sec 10-T23S-R31E Aleutian 10-3 Fed Com 714H

Wellbore #1

Plan: Permit Plan 1

# **Standard Planning Report - Geographic**

23 June, 2020

Database: EDM r5000.141\_Prod US Company: WCDSC Permian NM

Eddy County (NAD 83 NM Eastern)

Project: Site:

Sec 10-T23S-R31E

Well: Aleutian 10-3 Fed Com 714H

Wellbore: Wellbore #1 Design: Permit Plan 1 Local Co-ordinate Reference:

TVD Reference: MD Reference: North Reference:

**Survey Calculation Method:** 

Well Aleutian 10-3 Fed Com 714H

RKB @ 3446.80ft RKB @ 3446.80ft

Grid

Minimum Curvature

Project Eddy County (NAD 83 NM Eastern)

US State Plane 1983 Map System: Geo Datum:

North American Datum 1983 Map Zone: New Mexico Eastern Zone

System Datum:

Mean Sea Level

Site Sec 10-T23S-R31E

Northing: 488,145.31 usft Site Position: Latitude: 32.340744 -103.774261 714,000.60 usft Longitude: Мар Easting: From: Position Uncertainty: 0.00 ft Slot Radius: 13-3/16 " 0.30 **Grid Convergence:** 

Well Aleutian 10-3 Fed Com 714H **Well Position** +N/-S 0.00 ft Northing: 477,936.35 usft Latitude: 32.312611 +E/-W 0.00 ft Easting: 718,888.25 usft Longitude: -103.758613 0.50 ft Wellhead Elevation: Ground Level: **Position Uncertainty** 3,420.30 ft

Wellbore Wellbore #1 Magnetics **Model Name** Sample Date Declination Dip Angle Field Strength (°) (°) (nT) IGRF2015 6/8/2020 6.72 60.08 47,664.92668770

Design	Permit Plan 1					
Audit Notes:						
Version:		Phase:	PROTOTYPE	Tie On Depth:	0.00	
Vertical Section:		Depth From (TVD) (ft)	+N/-S (ft)	+E/-W (ft)	Direction (°)	
		0.00	0.00	0.00	359.79	

Date 6/23/2020 **Plan Survey Tool Program** 

> **Depth From** Depth To

Survey (Wellbore) (ft) (ft)

**Tool Name** Remarks

0.00 21,966.14 Permit Plan 1 (Wellbore #1) MWD+HDGM

OWSG MWD + HDGM

Plan Sections										
Measured Depth (ft)	Inclination (°)	Azimuth (°)	Vertical Depth (ft)	+N/-S (ft)	+E/-W (ft)	Dogleg Rate (°/100usft)	Build Rate (°/100usft)	Turn Rate (°/100usft)	TFO (°)	Target
0.00	0.00	0.00	0.00	0.00	0.00	0.00	0.00	0.00	0.00	
3,500.00	0.00	0.00	3,500.00	0.00	0.00	0.00	0.00	0.00	0.00	
3,714.26	2.14	173.54	3,714.21	-3.98	0.45	1.00	1.00	0.00	173.54	
10,669.11	2.14	173.54	10,664.19	-262.35	29.70	0.00	0.00	0.00	0.00	
10,811.95	0.00	0.00	10,807.00	-265.00	30.00	1.50	-1.50	0.00	180.00	
11,161.99	0.00	0.00	11,157.04	-265.00	30.00	0.00	0.00	0.00	0.00	
12,061.99	90.00	359.64	11,730.00	307.95	26.38	10.00	10.00	0.00	359.64 F	PBHL - Aleutian 10-3
21,966.14	90.00	359.64	11,730.00	10,211.90	-36.13	0.00	0.00	0.00	0.00 F	PBHL - Aleutian 10-3

Database: EDM r5000.141\_Prod US Company: WCDSC Permian NM

Project: Eddy County (NAD 83 NM Eastern)

Site: Sec 10-T23S-R31E

Well: Aleutian 10-3 Fed Com 714H

Wellbore: Wellbore #1

Design: Permit Plan 1

Local Co-ordinate Reference:

TVD Reference: MD Reference: North Reference:

**Survey Calculation Method:** 

Well Aleutian 10-3 Fed Com 714H

RKB @ 3446.80ft RKB @ 3446.80ft

Grid

Planned Survey	1								
Measured Depth (ft)	Inclination (°)	Azimuth (°)	Vertical Depth (ft)	+N/-S (ft)	+E/-W (ft)	Map Northing (usft)	Map Easting (usft)	Latitude	Longitude
0.00	0.00	0.00	0.00	0.00	0.00	477,936.35	718,888.25	32.312611	-103.758613
100.00	0.00	0.00	100.00	0.00	0.00	477,936.35	718,888.25	32.312611	-103.758613
200.00	0.00	0.00	200.00	0.00	0.00	477,936.35	718,888.25	32.312611	-103.758613
300.00	0.00	0.00	300.00	0.00	0.00	477,936.35	718,888.25	32.312611	-103.758613
400.00	0.00	0.00	400.00	0.00	0.00	477,936.35	718,888.25	32.312611	-103.758613
500.00	0.00	0.00	500.00	0.00	0.00	477,936.35	718,888.25	32.312611	-103.758613
600.00	0.00	0.00	600.00	0.00	0.00	477,936.35	718,888.25	32.312611	-103.758613
700.00	0.00	0.00	700.00	0.00	0.00	477,936.35	718,888.25	32.312611	-103.758613
800.00	0.00	0.00	800.00	0.00	0.00	477,936.35	718,888.25	32.312611	-103.758613
900.00	0.00	0.00	900.00	0.00	0.00	477,936.35	718,888.25	32.312611	-103.758613
1,000.00	0.00	0.00	1,000.00	0.00	0.00	477,936.35	718,888.25	32.312611	-103.758613
1,100.00	0.00	0.00	1,100.00	0.00	0.00	477,936.35	718,888.25	32.312611	-103.758613
1,200.00	0.00	0.00	1,200.00	0.00	0.00	477,936.35	718,888.25	32.312611	-103.758613
1,300.00		0.00	1,300.00	0.00	0.00	477,936.35	718,888.25	32.312611	-103.758613
1,400.00	0.00	0.00	1,400.00	0.00	0.00	477,936.35	718,888.25	32.312611	-103.758613
1,500.00	0.00	0.00	1,500.00	0.00	0.00	477,936.35	718,888.25	32.312611	-103.758613
1,600.00		0.00	1,600.00	0.00	0.00	477,936.35	718,888.25	32.312611	-103.758613
1,700.00	0.00	0.00	1,700.00	0.00	0.00	477,936.35	718,888.25	32.312611	-103.758613
1,800.00	0.00	0.00	1,800.00	0.00	0.00	477,936.35	718,888.25	32.312611	-103.758613
1,900.00	0.00	0.00	1,900.00	0.00	0.00	477,936.35	718,888.25	32.312611	-103.758613
2,000.00	0.00	0.00	2,000.00	0.00	0.00	477,936.35	718,888.25	32.312611	-103.758613
2,100.00		0.00	2,100.00	0.00	0.00	477,936.35	718,888.25	32.312611	-103.758613
2,200.00	0.00	0.00	2,200.00	0.00	0.00	477,936.35	718,888.25	32.312611	-103.758613
2,300.00	0.00	0.00	2,300.00	0.00	0.00	477,936.35	718,888.25	32.312611	-103.758613
2,400.00	0.00	0.00	2,400.00	0.00	0.00	477,936.35	718,888.25	32.312611	-103.758613
2,500.00	0.00	0.00	2,500.00	0.00	0.00	477,936.35	718,888.25	32.312611	-103.758613
2,600.00	0.00	0.00	2,600.00	0.00	0.00	477,936.35	718,888.25	32.312611	-103.758613
2,700.00		0.00	2,700.00	0.00 0.00	0.00 0.00	477,936.35	718,888.25	32.312611	-103.758613
2,800.00	0.00	0.00 0.00	2,800.00 2,900.00	0.00	0.00	477,936.35	718,888.25	32.312611	-103.758613 -103.758613
2,900.00 3,000.00	0.00	0.00	3,000.00	0.00	0.00	477,936.35 477,936.35	718,888.25 718,888.25	32.312611 32.312611	-103.758613
3,100.00	0.00	0.00	3,100.00	0.00	0.00	477,936.35	718,888.25	32.312611	-103.758613
3,200.00		0.00	3,200.00	0.00	0.00	477,936.35	718,888.25	32.312611	-103.758613
3,300.00	0.00	0.00	3,300.00	0.00	0.00	477,936.35	718,888.25	32.312611	-103.758613
3,400.00	0.00	0.00	3,400.00	0.00	0.00	477,936.35	718,888.25	32.312611	-103.758613
3,500.00	0.00	0.00	3,500.00	0.00	0.00	477,936.35	718,888.25	32.312611	-103.758613
3,600.00	1.00	173.54	3,600.00	-0.87	0.10	477,935.48	718,888.34	32.312609	-103.758613
3,700.00		173.54	3,699.96	-3.47	0.10	477,932.88	718,888.64	32.312602	-103.758612
3,714.26	2.14	173.54	3,714.21	-3.98	0.45	477,932.37	718,888.70	32.312600	-103.758611
3,800.00	2.14	173.54	3,799.89	-7.17	0.81	477,929.19	718,889.06	32.312592	-103.758610
3,900.00		173.54	3,899.82	-10.88	1.23	477,925.47	718,889.48	32.312581	-103.758609
4,000.00		173.54	3,999.75	-14.60	1.65	477,921.76	718,889.90	32.312571	-103.758608
4,100.00		173.54	4,099.68	-18.31	2.07	477,918.04	718,890.32	32.312561	-103.758606
4,200.00		173.54	4,199.61	-22.03	2.49	477,914.33	718,890.74	32.312551	-103.758605
4,300.00		173.54	4,299.54	-25.74	2.91	477,910.61	718,891.16	32.312541	-103.758604
4,400.00		173.54	4,399.47	-29.45	3.33	477,906.90	718,891.58	32.312530	-103.758603
4,500.00		173.54	4,499.40	-33.17	3.76	477,903.18	718,892.00	32.312520	-103.758601
4,600.00		173.54	4,599.33	-36.88	4.18	477,899.47	718,892.42	32.312510	-103.758600
4,700.00		173.54	4,699.26	-40.60	4.60	477,895.75	718,892.84	32.312500	-103.758599
4,800.00		173.54	4,799.19	-44.31	5.02	477,892.04	718,893.26	32.312489	-103.758597
4,900.00		173.54	4,899.12	-48.03	5.44	477,888.32	718,893.68	32.312479	-103.758596
5,000.00		173.54	4,999.05	-51.74	5.86	477,884.61	718,894.10	32.312469	-103.758595
5,100.00		173.54	5,098.98	-55.46	6.28	477,880.89	718,894.52	32.312459	-103.758593
5,200.00		173.54	5,198.91	-59.17	6.70	477,877.18	718,894.95	32.312449	-103.758592
5,300.00	2.14	173.54	5,298.84	-62.89	7.12	477,873.46	718,895.37	32.312438	-103.758591

Database: EDM r5000.141\_Prod US Company: WCDSC Permian NM

Project: Eddy County (NAD 83 NM Eastern)

Site: Sec 10-T23S-R31E

Well: Aleutian 10-3 Fed Com 714H

Wellbore: Wellbore #1

Design: Permit Plan 1

Local Co-ordinate Reference:

TVD Reference:
MD Reference:
North Reference:

Survey Calculation Method:

Well Aleutian 10-3 Fed Com 714H

RKB @ 3446.80ft RKB @ 3446.80ft

Grid

Measured   Depth   Inclination   Azimut   Depth   +Ni-S   (ft) (ft) (ft) (ft) (ft) (ft) (ft) (ft)	Planned Survey	/								
5,500.00         2,14         173,54         5,498,70         -70,32         7,96         477,866.03         718,896.63         32,312408         -103,758588           5,600.00         2,14         173,54         5,598.63         -74,03         8,38         477,856.23         718,896.63         32,312408         -103,7585868           5,000.00         2,14         173,54         5,598.49         -81,46         9,22         477,854.89         718,897.47         32,312387         -103,7585864           5,900.00         2,14         173,54         5,998.49         -81,46         9,22         477,854.89         718,897.47         32,312387         -103,7585684           6,000.00         2,14         173,54         5,998.35         -88.89         10,06         477,847.46         718,898.31         32,312367         -103,7585680           6,000.00         2,14         173,54         6,098.28         -92.61         10.48         477,843.74         718,898.37         32,312366         -103,7585680           6,200.00         2,14         173,54         6,298.21         -96.32         10.90         477,843.74         718,899.57         32,312336         -103,758578           6,400.00         2,14         173,54         6,299.76	Depth			Depth			Northing	Easting	Latitude	Longitude
5,600.00         2,14         173,54         5,598.63         -74.03         8,38         477,862.92         718,896.63         32,312408         -103,758586           5,700.00         2,14         173,54         5,698.56         -77,75         8,80         477,858.69         718,897.47         32,312387         -103,758586           5,900.00         2,14         173,54         5,998.42         -85,18         9,64         477,851.17         718,897.47         32,312377         -103,758586           6,000.00         2,14         173,54         5,998.55         -88.89         10,06         477,847.47         718,898.31         32,312377         -103,758582           6,100.00         2,14         173,54         6,098.28         -92.61         10.48         477,843.74         718,898.31         32,312346         -103,758578           6,300.00         2,14         173,54         6,998.21         -92.61         10.48         477,843.74         718,899.57         32,312346         -103,758578           6,500.00         2,14         173,54         6,998.01         -103,75         11,75         477,832.60         718,899.57         32,312346         -103,758575           6,500.00         2,14         173,54         6,998.01	5,400.00	2.14	173.54	5,398.77		7.54	477,869.75	718,895.79	32.312428	-103.758590
5,700,00         2,14         173,54         5,698,66         -77,75         8,80         477,858,80         718,897,67         32,312398         -103,758586           5,900,00         2,14         173,54         5,998,49         -85,18         9,64         477,851,17         718,897,89         32,312387         -103,758583           6,000,00         2,14         173,54         5,998,35         -88,89         10,06         477,847,46         718,898,31         32,312367         -103,7585862           6,000,00         2,14         173,54         6,998,28         -92,61         10,48         477,847,46         718,898,33         32,312367         -103,758578           6,200,00         2,14         173,54         6,998,21         -96,32         10,90         477,840,03         718,899,15         32,312346         -103,758578           6,300,00         2,14         173,54         6,998,14         -100,04         11,33         477,836,31         718,899,91         32,312336         -103,758578           6,500,00         2,14         173,54         6,980,00         -107,47         12,17         477,828,88         718,900,41         32,312366         -103,758578           6,500,00         2,14         173,54         6,980,00	5,500.00	2.14	173.54	5,498.70	-70.32	7.96	477,866.03	718,896.21	32.312418	-103.758588
5,800.00         2,14         173,54         5,798,49         -81,46         9,22         477,854,89         718,897,47         32,312387         -103,758588           6,000.00         2,14         173,54         5,998,35         -88,89         10,06         477,847,46         718,897,89         32,312367         -103,758582           6,100,00         2,14         173,54         6,998,28         -92,61         10,48         477,847,46         718,898,33         32,312367         -103,758550           6,200,00         2,14         173,54         6,998,28         -92,61         10,48         477,843,74         718,899,37         32,312356         -103,758578           6,300,00         2,14         173,54         6,989,14         -100,04         11,33         477,836,31         718,899,57         32,312366         -103,758578           6,400,00         2,14         173,54         6,989,00         -107,47         12,17         477,828,88         718,890,99         32,312366         -103,758578           6,600,00         2,14         173,54         6,597,93         -111,18         12,59         477,825,17         718,900,83         32,312286         -103,758578           6,800,00         2,14         173,54         6,897,72	5,600.00	2.14	173.54	5,598.63	-74.03	8.38	477,862.32	718,896.63	32.312408	-103.758587
5,900.00         2,14         173,54         5,898,42         -85,18         9,64         477,851,17         718,897,89         32,312377         -103,7585832         6,000.00         2,14         173,54         5,998,35         -88,89         10.06         477,847,46         718,898,33         32,312367         -103,7585802         6,000.00         2,14         173,54         6,098,28         -92,61         10.48         477,843,74         718,899,73         32,312367         -103,7585502         6,200,00         2,14         173,54         6,198,21         -96,32         10.90         477,840,03         718,899,15         32,312336         -103,758578         6,400,00         2,14         173,54         6,398,10         -103,75         11,75         477,832,60         718,899,15         32,312336         -103,758578         6,500,00         2,14         173,54         6,498,00         -107,47         12,17         477,825,88         718,900,41         32,312336         -103,758576         6,600,00         2,14         173,54         6,699,00         10,07,47         12,17         477,825,88         718,900,41         32,312366         -103,758576         6,600,00         2,14         173,54         6,697,39         -111,18         12,59         477,825,17         718,900,43         32,312236	5,700.00	2.14	173.54	5,698.56	-77.75	8.80	477,858.60		32.312398	-103.758586
6,000.00	5,800.00	2.14	173.54	5,798.49			477,854.89	718,897.47	32.312387	-103.758584
6,100.00 2.14 173.54 6,098.28 -92.61 10.48 477,843.74 718,898.73 32.312357 -103.758580 6,200.00 2.14 173.54 6,198.21 -96.32 10.90 477,840.03 718,899.15 32.312346 -103.758578 6,400.00 2.14 173.54 6,298.14 -100.04 11.33 477,836.31 718,899.57 32.312336 -103.758578 6,400.00 2.14 173.54 6,398.07 -103.75 11.75 477,838.61 718,899.99 32.312326 -103.758578 6,500.00 2.14 173.54 6,498.00 -107.47 12.17 477,828.88 718,900.41 32.312316 -103.758578 6,700.00 2.14 173.54 6,597.93 -111.18 12.59 477,825.17 718,900.83 32.312236 -103.758574 6,700.00 2.14 173.54 6,597.93 -111.61 13.43 477,812.145 718,901.25 32.312295 -103.758574 6,800.00 2.14 173.54 6,897.79 -118.61 13.43 477,817.74 718,901.67 32.312285 -103.758574 6,900.00 2.14 173.54 6,897.72 -122.33 13.85 477,814.02 718,902.09 32.312275 -103.758570 7,000.00 2.14 173.54 6,897.75 -122.76 14.69 477,814.02 718,902.09 32.312275 -103.758570 7,000.00 2.14 173.54 6,897.75 -122.76 14.69 477,802.88 718,903.36 32.312265 -103.758569 7,100.00 2.14 173.54 7,197.51 -133.47 15.11 477,802.88 718,903.36 32.312244 -103.758566 7,300.00 2.14 173.54 7,297.44 -137.19 15.53 477,799.16 718,903.78 32.312244 -103.758566 7,400.00 2.14 173.54 7,297.44 -137.19 15.55 477,799.16 718,903.78 32.312224 -103.758566 7,600.00 2.14 173.54 7,597.23 -140.90 15.95 477,799.16 718,903.63 32.312244 -103.758566 7,600.00 2.14 173.54 7,597.23 -140.90 15.95 477,799.16 718,903.63 32.312224 -103.758566 7,600.00 2.14 173.54 7,597.23 -140.90 15.95 477,799.16 718,903.63 32.312224 -103.758566 7,600.00 2.14 173.54 7,697.16 -152.05 17.21 477,780.28 718,905.04 32.31223 -103.758566 7,600.00 2.14 173.54 7,697.16 -152.05 17.21 477,780.28 718,905.04 32.312234 -103.758566 7,600.00 2.14 173.54 7,697.16 -152.05 17.21 477,760.76 718,905.04 32.312234 -103.758566 7,900.00 2.14 173.54 7,697.16 -152.05 17.21 477,760.76 718,905.04 32.312214 -103.758565 8,000.00 2.14 173.54 8,966.65 -163.19 18.47 477,776.57 718,905.86 32.312173 -103.758556 8,000.00 2.14 173.54 8,966.65 -163.19 18.90 477,765.70 718,905.84 32.312113 -103.758556 8,000.00 2.14 173.54 8,9	5,900.00	2.14		5,898.42		9.64	477,851.17	718,897.89	32.312377	-103.758583
6,200.00         2.14         173.54         6,198.21         -96.32         10.90         477,840.03         718,899.15         32.312346         -103.758579           6,300.00         2.14         173.54         6,298.14         -100.04         11.33         477,832.60         718,899.57         32.312336         -103.758577           6,500.00         2.14         173.54         6,989.00         -107.47         12.17         477,828.68         718,900.41         32.312316         -103.758575           6,600.00         2.14         173.54         6,989.03         -111.18         12.59         477,825.17         718,900.83         32.312306         -103.758573           6,600.00         2.14         173.54         6,697.93         -111.18         12.59         477,825.17         718,900.83         32.312306         -103.758573           6,800.00         2.14         173.54         6,697.69         -103.14         13.43         477,871.74         718,901.67         32.312285         -103.758573           6,800.00         2.14         173.54         6,897.65         -126.04         14.27         477,810.31         718,902.09         32.312275         -103.7585670           7,000.00         2.14         173.54         7,997.58 <td>6,000.00</td> <td>2.14</td> <td>173.54</td> <td>5,998.35</td> <td>-88.89</td> <td>10.06</td> <td>477,847.46</td> <td>718,898.31</td> <td>32.312367</td> <td>-103.758582</td>	6,000.00	2.14	173.54	5,998.35	-88.89	10.06	477,847.46	718,898.31	32.312367	-103.758582
6,300.00         2.14         173.54         6,298.14         -100.04         11.33         477,836.31         718,899.57         32.312336         -103.758578           6,400.00         2.14         173.54         6,398.07         -103.75         11.75         477,832.60         718,899.99         32.312326         -103.758576           6,500.00         2.14         173.54         6,498.00         -107.47         12.17         477,828.88         718,900.41         32.312316         -103.758576           6,600.00         2.14         173.54         6,697.86         -114.90         13.01         477,821.45         718,900.83         32.312295         -103.758573           6,700.00         2.14         173.54         6,697.86         -114.90         13.01         477,821.45         718,901.25         32.312295         -103.758573           6,800.00         2.14         173.54         6,697.69         -126.04         14.27         477,811.74         718,901.67         32.312285         -103.758569           7,000.00         2.14         173.54         6,997.65         -126.04         14.27         477,810.31         718,902.69         32.312256         -103.758568           7,000.00         2.14         173.54         7,197.51 <td>6,100.00</td> <td></td> <td></td> <td>6,098.28</td> <td></td> <td>10.48</td> <td>477,843.74</td> <td>718,898.73</td> <td>32.312357</td> <td>  I</td>	6,100.00			6,098.28		10.48	477,843.74	718,898.73	32.312357	I
6,400.00         2.14         173.54         6,398.07         -103.75         11.75         477,832.60         718,899.99         32.312326         -103.758577           6,500.00         2.14         173.54         6,980.00         -107.47         12.17         477,828.88         718,900.83         32.312306         -103.758575           6,600.00         2.14         173.54         6,597.93         -111.18         12.59         477,825.17         718,900.83         32.312306         -103.758573           6,800.00         2.14         173.54         6,597.79         -118.61         13.43         477,817.74         718,901.25         32.312295         -103.758573           6,800.00         2.14         173.54         6,897.72         -122.33         13.85         477,814.02         718,902.09         32.312275         -103.758570           7,000.00         2.14         173.54         6,997.65         -126.04         14.27         477,810.31         718,902.52         32.312256         -103.758569           7,100.00         2.14         173.54         7,997.65         -129.76         14.69         477,802.89         718,902.94         32.312244         -103.758569           7,200.00         2.14         173.54         7,997.44 <td>· ·</td> <td></td> <td></td> <td></td> <td></td> <td></td> <td></td> <td></td> <td></td> <td></td>	· ·									
6,500.00         2.14         173.54         6,498.00         -107.47         12.17         477,828.88         718,900.41         32.312316         -103.758575         6,600.00         2.14         173.54         6,597.93         -111.18         12.59         477,825.17         718,900.83         32.312306         -103.758574         6,700.00         2.14         173.54         6,697.86         -114.90         13.01         477,821.45         718,901.25         32.312285         -103.758574         6,800.00         2.14         173.54         6,697.79         -118.61         13.43         477,817.74         718,901.67         32.312285         -103.758570         7,000.00         2.14         173.54         6,897.72         -122.33         13.85         477,814.02         718,902.09         32.312265         -103.758570         7,000.00         2.14         173.54         6,997.65         -126.04         14.27         477,810.31         718,902.52         32.312265         -103.7585670         7,000.00         2.14         173.54         7,097.58         -129.76         14.69         477,806.59         718,902.94         32.312246         -103.758569         7,000.00         2.14         173.54         7,197.51         -133.47         15.11         477,802.88         718,903.36         32.312244	6,300.00						477,836.31		32.312336	-103.758578
6,600.00         2.14         173.54         6,597.93         -111.18         12.59         477,825.17         718,900.83         32.312306         -103.758574           6,700.00         2.14         173.54         6,697.86         -114.90         13.01         477,821.45         718,901.25         32.312295         -103.758573           6,800.00         2.14         173.54         6,897.79         -118.61         13.43         477,817.74         718,901.67         32.312285         -103.758574           6,900.00         2.14         173.54         6,897.72         -122.33         13.85         477,814.02         718,902.09         32.312265         -103.758569           7,000.00         2.14         173.54         6,997.65         -126.04         14.27         477,810.31         718,902.52         32.312265         -103.758569           7,100.00         2.14         173.54         7,997.58         -129.76         14.69         477,806.59         718,902.94         32.312244         -103.758568           7,200.00         2.14         173.54         7,197.51         -133.47         15.11         477,802.88         718,903.36         32.312244         -103.758568           7,400.00         2.14         173.54         7,397.37 <td></td> <td></td> <td></td> <td>,</td> <td></td> <td></td> <td></td> <td></td> <td>32.312326</td> <td>-103.758577</td>				,					32.312326	-103.758577
6,700.00         2.14         173.54         6,697.86         -114.90         13.01         477,821.45         718,901.25         32.312295         -103.758573           6,800.00         2.14         173.54         6,797.79         -118.61         13.43         477,817.74         718,901.67         32.312285         -103.758573           7,000.00         2.14         173.54         6,897.72         -122.33         13.85         477,810.31         718,902.09         32.312265         -103.758570           7,000.00         2.14         173.54         6,997.65         -126.04         14.27         477,810.31         718,902.09         32.312256         -103.758568           7,100.00         2.14         173.54         7,097.58         -129.76         14.69         477,806.59         718,902.94         32.312244         -103.758568           7,200.00         2.14         173.54         7,197.61         -133.47         15.11         477,806.59         718,903.36         32.312244         -103.758568           7,400.00         2.14         173.54         7,197.61         -133.47         15.11         477,802.88         718,903.78         32.312244         -103.758566           7,500.00         2.14         173.54         7,497.30 <td></td>										
6,800.00         2.14         173.54         6,797.79         -118.61         13.43         477,817.74         718,901.67         32.312285         -103.758571           6,900.00         2.14         173.54         6,897.72         -122.33         13.85         477,814.02         718,902.09         32.312275         -103.758570           7,000.00         2.14         173.54         6,997.65         -126.04         14.27         477,816.31         718,902.92         32.312255         -103.758568           7,000.00         2.14         173.54         7,097.58         -129.76         14.69         477,806.59         718,902.94         32.312254         -103.758568           7,200.00         2.14         173.54         7,197.51         -133.47         15.11         477,802.88         718,902.94         32.312244         -103.758566           7,300.00         2.14         173.54         7,297.44         -137.19         15.53         477,799.16         718,903.78         32.312234         -103.758566           7,400.00         2.14         173.54         7,397.37         -140.90         15.95         477,795.45         718,904.62         32.312244         -103.758566           7,600.00         2.14         173.54         7,697.16 <td>· ·</td> <td></td> <td></td> <td></td> <td></td> <td></td> <td></td> <td></td> <td></td> <td></td>	· ·									
6,900.00         2.14         173.54         6,897.72         -122.33         13.85         477,814.02         718,902.09         32.312275         -103.758570           7,000.00         2.14         173.54         6,997.65         -126.04         14.27         477,810.31         718,902.52         32.312265         -103.758569           7,100.00         2.14         173.54         7,097.58         -129.76         14.69         477,806.59         718,902.94         32.312254         -103.758568           7,200.00         2.14         173.54         7,197.51         -133.47         15.11         477,802.88         718,903.36         32.312244         -103.758566           7,300.00         2.14         173.54         7,297.44         -137.19         15.53         477,799.16         718,903.78         32.312224         -103.758566           7,400.00         2.14         173.54         7,297.44         -137.19         15.53         477,795.45         718,904.20         32.312224         -103.758566           7,500.00         2.14         173.54         7,497.30         -144.62         16.37         477,791.73         718,904.62         32.312214         -103.758561           7,500.00         2.14         173.54         7,697.16 <td></td>										
7,000.00         2.14         173.54         6,997.65         -126.04         14.27         477,810.31         718,902.52         32.312265         -103.758568           7,100.00         2.14         173.54         7,097.58         -129.76         14.69         477,806.59         718,902.94         32.312254         -103.758568           7,200.00         2.14         173.54         7,197.51         -133.47         15.11         477,802.88         718,903.36         32.312244         -103.758566           7,300.00         2.14         173.54         7,297.44         -137.19         15.53         477,799.16         718,903.78         32.312224         -103.758565           7,400.00         2.14         173.54         7,397.37         -140.90         15.95         477,791.73         718,904.62         32.312214         -103.758562           7,600.00         2.14         173.54         7,597.23         -148.33         16.79         477,788.02         718,905.04         32.312203         -103.758561           7,700.00         2.14         173.54         7,697.16         -152.05         17.21         477,784.30         718,905.46         32.312193         -103.758556           7,900.00         2.14         173.54         7,697.09 <td>· ·</td> <td></td> <td></td> <td></td> <td></td> <td></td> <td></td> <td></td> <td></td> <td></td>	· ·									
7,100.00         2.14         173.54         7,097.58         -129.76         14.69         477,806.59         718,902.94         32.312254         -103.758568           7,200.00         2.14         173.54         7,197.51         -133.47         15.11         477,802.88         718,903.36         32.312244         -103.758566           7,300.00         2.14         173.54         7,297.44         -137.19         15.53         477,799.16         718,903.78         32.312234         -103.758565           7,400.00         2.14         173.54         7,397.37         -140.90         15.95         477,795.45         718,904.20         32.312224         -103.758564           7,500.00         2.14         173.54         7,597.23         -144.62         16.37         477,791.73         718,904.62         32.312214         -103.758562           7,600.00         2.14         173.54         7,597.23         -148.33         16.79         477,788.02         718,905.04         32.312193         -103.758560           7,800.00         2.14         173.54         7,697.09         -155.76         17.63         477,780.59         718,905.88         32.312183         -103.758558           7,900.00         2.14         173.54         7,897.02 <td></td> <td></td> <td></td> <td></td> <td></td> <td></td> <td>,</td> <td></td> <td></td> <td></td>							,			
7,200.00         2.14         173.54         7,197.51         -133.47         15.11         477,802.88         718,903.36         32.312244         -103.758566           7,300.00         2.14         173.54         7,297.44         -137.19         15.53         477,799.16         718,903.78         32.312234         -103.758565           7,400.00         2.14         173.54         7,397.37         -140.90         15.95         477,795.45         718,904.20         32.312224         -103.758564           7,500.00         2.14         173.54         7,497.30         -144.62         16.37         477,791.73         718,904.62         32.312214         -103.758561           7,600.00         2.14         173.54         7,597.23         -148.33         16.79         477,788.02         718,905.04         32.312203         -103.758561           7,700.00         2.14         173.54         7,697.16         -152.05         17.21         477,784.30         718,905.46         32.312193         -103.758561           7,800.00         2.14         173.54         7,897.02         -159.48         18.05         477,776.87         718,905.88         32.312183         -103.758556           7,900.00         2.14         173.54         7,996.95 <td></td>										
7,300.00         2.14         173.54         7,297.44         -137.19         15.53         477,799.16         718,903.78         32.312234         -103.758565           7,400.00         2.14         173.54         7,397.37         -140.90         15.95         477,795.45         718,904.20         32.312224         -103.758564           7,500.00         2.14         173.54         7,497.30         -144.62         16.37         477,791.73         718,904.62         32.312214         -103.758562           7,600.00         2.14         173.54         7,597.23         -148.33         16.79         477,788.02         718,905.04         32.312203         -103.758561           7,700.00         2.14         173.54         7,697.16         -152.05         17.21         477,788.02         718,905.46         32.312193         -103.758560           7,800.00         2.14         173.54         7,897.09         -155.76         17.63         477,786.59         718,905.88         32.312183         -103.758558           7,900.00         2.14         173.54         7,897.02         -159.48         18.05         477,768.7         718,906.30         32.312173         -103.758558           8,000.00         2.14         173.54         8,996.88							,			I
7,400.00         2.14         173.54         7,397.37         -140.90         15.95         477,795.45         718,904.20         32.312224         -103.758564           7,500.00         2.14         173.54         7,497.30         -144.62         16.37         477,791.73         718,904.62         32.312214         -103.758562           7,600.00         2.14         173.54         7,597.23         -148.33         16.79         477,788.02         718,905.04         32.312203         -103.758561           7,700.00         2.14         173.54         7,697.16         -152.05         17.21         477,784.30         718,905.46         32.312193         -103.758560           7,800.00         2.14         173.54         7,697.10         -155.76         17.63         477,780.59         718,905.46         32.312183         -103.758556           7,900.00         2.14         173.54         7,897.02         -159.48         18.05         477,776.87         718,906.30         32.312173         -103.758556           8,000.00         2.14         173.54         7,996.95         -163.19         18.47         477,776.87         718,906.30         32.312163         -103.758556           8,100.00         2.14         173.54         8,096.88 <td></td> <td></td> <td></td> <td></td> <td></td> <td></td> <td></td> <td>-,</td> <td></td> <td></td>								-,		
7,500.00         2.14         173.54         7,497.30         -144.62         16.37         477,791.73         718,904.62         32.312214         -103.758562           7,600.00         2.14         173.54         7,597.23         -148.33         16.79         477,788.02         718,905.04         32.312203         -103.758561           7,700.00         2.14         173.54         7,697.16         -152.05         17.21         477,784.30         718,905.46         32.312193         -103.758560           7,800.00         2.14         173.54         7,797.09         -155.76         17.63         477,780.59         718,905.88         32.312183         -103.758558           7,900.00         2.14         173.54         7,897.02         -159.48         18.05         477,776.87         718,906.30         32.312173         -103.758558           8,000.00         2.14         173.54         7,996.95         -163.19         18.47         477,773.16         718,906.72         32.312163         -103.758556           8,100.00         2.14         173.54         8,096.88         -166.91         18.90         477,769.44         718,907.14         32.312142         -103.758555           8,200.00         2.14         173.54         8,196.81 <td></td>										
7,600.00         2.14         173.54         7,597.23         -148.33         16.79         477,788.02         718,905.04         32.312203         -103.758561           7,700.00         2.14         173.54         7,697.16         -152.05         17.21         477,784.30         718,905.46         32.312193         -103.758560           7,800.00         2.14         173.54         7,797.09         -155.76         17.63         477,780.59         718,905.88         32.312183         -103.758558           7,900.00         2.14         173.54         7,897.02         -159.48         18.05         477,776.87         718,906.30         32.312173         -103.758557           8,000.00         2.14         173.54         7,996.95         -163.19         18.47         477,773.16         718,906.72         32.312163         -103.758556           8,100.00         2.14         173.54         8,096.88         -166.91         18.90         477,769.44         718,907.14         32.312142         -103.758555           8,200.00         2.14         173.54         8,196.81         -170.62         19.32         477,765.73         718,907.56         32.312142         -103.758553           8,300.00         2.14         173.54         8,296.74 <td></td> <td></td> <td></td> <td></td> <td></td> <td></td> <td>,</td> <td></td> <td></td> <td>  I</td>							,			I
7,700.00         2.14         173.54         7,697.16         -152.05         17.21         477,784.30         718,905.46         32.312193         -103.758560           7,800.00         2.14         173.54         7,797.09         -155.76         17.63         477,780.59         718,905.88         32.312183         -103.758558           7,900.00         2.14         173.54         7,897.02         -159.48         18.05         477,776.87         718,906.30         32.312173         -103.758557           8,000.00         2.14         173.54         7,996.95         -163.19         18.47         477,773.16         718,906.72         32.312163         -103.758556           8,100.00         2.14         173.54         8,096.88         -166.91         18.90         477,769.44         718,907.14         32.312152         -103.758555           8,200.00         2.14         173.54         8,196.81         -170.62         19.32         477,765.73         718,907.56         32.312142         -103.758553           8,300.00         2.14         173.54         8,296.74         -174.34         19.74         477,762.01         718,907.98         32.312132         -103.758552           8,400.00         2.14         173.54         8,496.60 <td></td>										
7,800.00         2.14         173.54         7,797.09         -155.76         17.63         477,780.59         718,905.88         32.312183         -103.758558           7,900.00         2.14         173.54         7,897.02         -159.48         18.05         477,776.87         718,906.30         32.312173         -103.758557           8,000.00         2.14         173.54         7,996.95         -163.19         18.47         477,773.16         718,906.72         32.312163         -103.758556           8,100.00         2.14         173.54         8,096.88         -166.91         18.90         477,769.44         718,907.14         32.312152         -103.758555           8,200.00         2.14         173.54         8,196.81         -170.62         19.32         477,765.73         718,907.56         32.312142         -103.758553           8,300.00         2.14         173.54         8,296.74         -174.34         19.74         477,762.01         718,907.98         32.312132         -103.758552           8,400.00         2.14         173.54         8,396.67         -178.05         20.16         477,758.30         718,908.40         32.312112         -103.758551           8,500.00         2.14         173.54         8,496.60 <td></td> <td></td> <td></td> <td></td> <td></td> <td></td> <td>,</td> <td></td> <td></td> <td></td>							,			
7,900.00         2.14         173.54         7,897.02         -159.48         18.05         477,776.87         718,906.30         32.312173         -103.758557           8,000.00         2.14         173.54         7,996.95         -163.19         18.47         477,773.16         718,906.72         32.312163         -103.758556           8,100.00         2.14         173.54         8,096.88         -166.91         18.90         477,769.44         718,907.14         32.312152         -103.758555           8,200.00         2.14         173.54         8,196.81         -170.62         19.32         477,765.73         718,907.56         32.312142         -103.758553           8,300.00         2.14         173.54         8,296.74         -174.34         19.74         477,762.01         718,907.98         32.312132         -103.758552           8,400.00         2.14         173.54         8,396.67         -178.05         20.16         477,758.30         718,908.40         32.312122         -103.758551           8,500.00         2.14         173.54         8,496.60         -181.77         20.58         477,754.58         718,908.82         32.312111         -103.758549           8,600.00         2.14         173.54         8,596.53 <td></td> <td></td> <td></td> <td></td> <td></td> <td></td> <td>,</td> <td></td> <td></td> <td></td>							,			
8,000.00       2.14       173.54       7,996.95       -163.19       18.47       477,773.16       718,906.72       32.312163       -103.758556         8,100.00       2.14       173.54       8,096.88       -166.91       18.90       477,769.44       718,907.14       32.312152       -103.758555         8,200.00       2.14       173.54       8,196.81       -170.62       19.32       477,765.73       718,907.56       32.312142       -103.758553         8,300.00       2.14       173.54       8,296.74       -174.34       19.74       477,762.01       718,907.98       32.312132       -103.758552         8,400.00       2.14       173.54       8,396.67       -178.05       20.16       477,758.30       718,908.40       32.312122       -103.758551         8,500.00       2.14       173.54       8,496.60       -181.77       20.58       477,754.58       718,908.82       32.312111       -103.758549         8,600.00       2.14       173.54       8,596.53       -185.48       21.00       477,750.87       718,909.66       32.312001       -103.758547										
8,100.00       2.14       173.54       8,096.88       -166.91       18.90       477,769.44       718,907.14       32.312152       -103.758555         8,200.00       2.14       173.54       8,196.81       -170.62       19.32       477,765.73       718,907.56       32.312142       -103.758553         8,300.00       2.14       173.54       8,296.74       -174.34       19.74       477,762.01       718,907.98       32.312132       -103.758552         8,400.00       2.14       173.54       8,396.67       -178.05       20.16       477,758.30       718,908.40       32.312122       -103.758551         8,500.00       2.14       173.54       8,496.60       -181.77       20.58       477,754.58       718,908.82       32.312111       -103.758549         8,600.00       2.14       173.54       8,596.53       -185.48       21.00       477,750.87       718,909.24       32.312101       -103.758548         8,700.00       2.14       173.54       8,696.46       -189.20       21.42       477,747.16       718,909.66       32.312091       -103.758547										
8,200.00       2.14       173.54       8,196.81       -170.62       19.32       477,765.73       718,907.56       32.312142       -103.758553         8,300.00       2.14       173.54       8,296.74       -174.34       19.74       477,762.01       718,907.98       32.312132       -103.758552         8,400.00       2.14       173.54       8,396.67       -178.05       20.16       477,758.30       718,908.40       32.312122       -103.758551         8,500.00       2.14       173.54       8,496.60       -181.77       20.58       477,754.58       718,908.82       32.312111       -103.758549         8,600.00       2.14       173.54       8,596.53       -185.48       21.00       477,750.87       718,909.24       32.312101       -103.758548         8,700.00       2.14       173.54       8,696.46       -189.20       21.42       477,747.16       718,909.66       32.312091       -103.758547				,						
8,300.00       2.14       173.54       8,296.74       -174.34       19.74       477,762.01       718,907.98       32.312132       -103.758552         8,400.00       2.14       173.54       8,396.67       -178.05       20.16       477,758.30       718,908.40       32.312122       -103.758551         8,500.00       2.14       173.54       8,496.60       -181.77       20.58       477,754.58       718,908.82       32.312111       -103.758549         8,600.00       2.14       173.54       8,596.53       -185.48       21.00       477,750.87       718,909.24       32.312101       -103.758548         8,700.00       2.14       173.54       8,696.46       -189.20       21.42       477,747.16       718,909.66       32.312091       -103.758547										
8,400.00       2.14       173.54       8,396.67       -178.05       20.16       477,758.30       718,908.40       32.312122       -103.758551         8,500.00       2.14       173.54       8,496.60       -181.77       20.58       477,754.58       718,908.82       32.312111       -103.758549         8,600.00       2.14       173.54       8,596.53       -185.48       21.00       477,750.87       718,909.24       32.312101       -103.758548         8,700.00       2.14       173.54       8,696.46       -189.20       21.42       477,747.16       718,909.66       32.312091       -103.758547								,		
8,500.00     2.14     173.54     8,496.60     -181.77     20.58     477,754.58     718,908.82     32.312111     -103.758549       8,600.00     2.14     173.54     8,596.53     -185.48     21.00     477,750.87     718,909.24     32.312101     -103.758548       8,700.00     2.14     173.54     8,696.46     -189.20     21.42     477,747.16     718,909.66     32.312091     -103.758547				,						
8,600.00     2.14     173.54     8,596.53     -185.48     21.00     477,750.87     718,909.24     32.312101     -103.758548       8,700.00     2.14     173.54     8,696.46     -189.20     21.42     477,747.16     718,909.66     32.312091     -103.758547										
8,700.00 2.14 173.54 8,696.46 -189.20 21.42 477,747.16 718,909.66 32.312091 -103.758547										
I U UND DD 23 44 472 E4 U 70E 20 402 04 24 477 742 44 740 040 00 22 242004 402 750 545 5	8,800.00		173.54	8,796.39	-109.20 -192.91	21.42	477,747.16	718,910.08	32.312081	-103.758545
8,900.00 2.14 173.54 8,896.32 -196.63 22.26 477,739.73 718,910.51 32.312071 -103.758544				,						
9,000.00 2.14 173.54 8,996.25 -200.34 22.68 477,736.01 718,910.93 32.312060 -103.758543								,		
9,100.00 2.14 173.54 9,996.19 -204.06 23.10 477,732.30 718,911.35 32.312050 -103.758542										
9,200.00 2.14 173.54 9,196.12 -207.77 23.52 477,728.58 718,911.77 32.312040 -103.758540										I
9,300.00 2.14 173.54 9,190.12 -201.17 23.52 477,720.30 710,911.77 32.312040 -103.758539										
9,400.00 2.14 173.54 9,395.98 -215.20 24.36 477,721.15 718,912.61 32.312019 -103.758538										I
9,500.00 2.14 173.54 9,495.91 -218.92 24.78 477,717.44 718,913.03 32.312009 -103.758536										I
9,600.00 2.14 173.54 9,595.84 -222.63 25.20 477,713.72 718,913.45 32.311999 -103.758535										
9,700.00 2.14 173.54 9,695.77 -226.35 25.62 477,710.01 718,913.87 32.311989 -103.758534										
9,800.00 2.14 173.54 9,795.70 -230.06 26.04 477,706.29 718,914.29 32.311979 -103.758533							,			
9,900.00 2.14 173.54 9,895.63 -233.77 26.47 477,702.58 718,914.71 32.311968 -103.758531										
10,000.00 2.14 173.54 9,995.56 -237.49 26.89 477,698.86 718,915.13 32.311958 -103.758530										
10,100.00 2.14 173.54 10,095.49 -241.20 27.31 477,695.15 718,915.55 32.311948 -103.758529										
10,200.00 2.14 173.54 10,195.42 -244.92 27.73 477,691.43 718,915.97 32.311938 -103.758527										
10,200.00 2.14 173.54 10,195.42 -244.92 27.73 477,697.43 716,915.97 32.511956 -105.736527 10,300.00 2.14 173.54 10,295.35 -248.63 28.15 477,687.72 718,916.39 32.311928 -103.758526	,			,				,		
10,400.00 2.14 173.54 10,395.28 -252.35 28.57 477,684.00 718,916.81 32.311917 -103.758525										
10,500.00 2.14 173.54 10,495.21 -256.06 28.99 477,680.29 718,917.23 32.311907 -103.758523	,									
10,500.00 2.14 173.54 10,595.14 -259.78 29.41 477,676.57 718,917.65 32.311897 -103.758522								,		I
10,669.11 2.14 173.54 10,664.19 -262.35 29.70 477,674.00 718,917.95 32.311890 -103.758521										
10,700.00 1.68 173.54 10,695.07 -263.37 29.82 477,672.98 718,918.06 32.311887 -103.758521										

Database: EDM r5000.141\_Prod US Company: WCDSC Permian NM

Project: Eddy County (NAD 83 NM Eastern)

Site: Sec 10-T23S-R31E

Well: Aleutian 10-3 Fed Com 714H

Wellbore: Wellbore #1

Design: Permit Plan 1

Local Co-ordinate Reference:

TVD Reference:
MD Reference:
North Reference:

**Survey Calculation Method:** 

Well Aleutian 10-3 Fed Com 714H

RKB @ 3446.80ft RKB @ 3446.80ft

Grid

Planned Survey									
Measured Depth (ft)	Inclination (°)	Azimuth (°)	Vertical Depth (ft)	+N/-S (ft)	+E/-W (ft)	Map Northing (usft)	Map Easting (usft)	Latitude	Longitude
10,800.00	0.18	173.54	10,795.05	-264.98	30.00	477,671.37	718,918.24	32.311883	-103.758520
10,811.95	0.00	0.00	10,807.00	-265.00	30.00	477,671.35	718,918.25	32.311883	-103.758520
10,900.00	0.00	0.00	10,895.05	-265.00	30.00	477,671.35	718,918.25	32.311883	-103.758520
11,000.00	0.00	0.00	10,995.05	-265.00	30.00	477,671.35	718,918.25	32.311883	-103.758520
11,100.00	0.00	0.00	11,095.05	-265.00	30.00	477,671.35	718,918.25	32.311883	-103.758520
11,161.99	0.00	0.00	11,157.04	-265.00	30.00	477,671.35	718,918.25	32.311883	-103.758520
11,162.00	0.00	359.64	11,157.05	-265.00	30.00	477,671.35	718,918.25	32.311883	-103.758520
KOP @ 1	11162' MD, 50'	FSL, 430' FE	L						
11,200.00	3.80	359.64	11,195.03	-263.74	29.99	477,672.61	718,918.24	32.311886	-103.758520
11,300.00	13.80	359.64	11,293.72	-248.46	29.90	477,687.89	718,918.14	32.311928	-103.758520
11,400.00	23.80	359.64	11,388.27	-216.27	29.69	477,720.08	718,917.94	32.312016	-103.758520
11,403.00	24.10	359.64	11,391.01	-215.05	29.68	477,721.30	718,917.93	32.312020	-103.758520
FTP @ 1	1403' MD, 100	' FSL, 430' FI	ΞL						
11,500.00	33.80	359.64	11,475.79	-168.16	29.39	477,768.20	718,917.63	32.312149	-103.758521
11,600.00	43.80	359.64	11,553.62	-105.57	28.99	477,830.78	718,917.24	32.312321	-103.758521
11,700.00	53.80	359.64	11,619.40	-30.43	28.52	477,905.92	718,916.77	32.312527	-103.758521
11,800.00	63.80	359.64	11,671.14	55.00	27.98	477,991.35	718,916.23	32.312762	-103.758521
11,900.00	73.80	359.64	11,707.25	148.11	27.39	478,084.46	718,915.64	32.313018	-103.758522
12,000.00	83.80	359.64	11,726.65	246.08	26.77	478,182.43	718,915.02	32.313287	-103.758522
12,061.99	90.00	359.64	11,730.00	307.95	26.38	478,244.30	718,914.63	32.313457	-103.758522
12,100.00	90.00	359.64	11,730.00	345.96	26.14	478,282.31	718,914.39	32.313562	-103.758522
12,200.00	90.00	359.64	11,730.00	445.96	25.51	478,382.31	718,913.76	32.313837	-103.758522
12,300.00	90.00	359.64	11,730.00	545.96	24.88	478,482.31	718,913.13	32.314112	-103.758523
12,400.00	90.00	359.64	11,730.00	645.95	24.25	478,582.30	718,912.50	32.314387	-103.758523
12,500.00	90.00	359.64	11,730.00	745.95	23.62	478,682.30	718,911.86	32.314661	-103.758523
12,600.00	90.00	359.64	11,730.00	845.95	22.99	478,782.30	718,911.23	32.314936	-103.758524
12,700.00	90.00	359.64	11,730.00	945.95	22.36	478,882.30	718,910.60	32.315211	-103.758524
12,760.00	90.00	359.64	11,730.00	1,005.95	21.98	478,942.29	718,910.22	32.315376	-103.758524
Cross NI	M077046 @ 12	2760' MD, 132	1' FSL, 430' FE	L					
12,800.00	90.00	359.64	11,730.00	1,045.95	21.73	478,982.29	718,909.97	32.315486	-103.758524
12,900.00	90.00	359.64	11,730.00	1,145.94	21.09	479,082.29	718,909.34	32.315761	-103.758525
13,000.00	90.00	359.64	11,730.00	1,245.94	20.46	479,182.29	718,908.71	32.316036	-103.758525
13,100.00	90.00	359.64	11,730.00	1,345.94	19.83	479,282.29	718,908.08	32.316311	-103.758525
13,200.00	90.00	359.64	11,730.00	1,445.94	19.20	479,382.29	718,907.45	32.316586	-103.758526
13,300.00	90.00	359.64	11,730.00	1,545.94	18.57	479,482.28	718,906.82	32.316860	-103.758526
13,400.00	90.00	359.64	11,730.00	1,645.93	17.94	479,582.28	718,906.18	32.317135	-103.758526
13,500.00	90.00	359.64	11,730.00	1,745.93	17.31	479,682.28	718,905.55	32.317410	-103.758526
13,600.00	90.00	359.64	11,730.00	1,845.93	16.68	479,782.28	718,904.92	32.317685	-103.758527
13,700.00	90.00	359.64	11,730.00	1,945.93	16.04	479,882.27	718,904.29	32.317960	-103.758527
13,800.00	90.00	359.64	11,730.00	2,045.93	15.41	479,982.27	718,903.66	32.318235	-103.758527
13,900.00	90.00	359.64	11,730.00	2,145.92	14.78	480,082.27	718,903.03	32.318510	-103.758528
14,000.00	90.00	359.64	11,730.00	2,245.92	14.15	480,182.27	718,902.40	32.318785	-103.758528
14,081.00	90.00	359.64	11,730.00	2,326.92	13.64	480,263.27	718,901.89	32.319007	-103.758528
Cross NI	M121955 @ 14	4081' MD, 264	1' FNL, 430' F	EL					
14,100.00	90.00	359.64	11,730.00	2,345.92	13.52	480,282.27	718,901.77	32.319059	-103.758528
14,200.00	90.00	359.64	11,730.00	2,445.92	12.89	480,382.26	718,901.13	32.319334	-103.758529
14,300.00	90.00	359.64	11,730.00	2,545.92	12.26	480,482.26	718,900.50	32.319609	-103.758529
14,400.00	90.00	359.64	11,730.00	2,645.91	11.63	480,582.26	718,899.87	32.319884	-103.758529
14,500.00	90.00	359.64	11,730.00	2,745.91	11.00	480,682.26	718,899.24	32.320159	-103.758530
14,600.00	90.00	359.64	11,730.00	2,845.91	10.36	480,782.25	718,898.61	32.320434	-103.758530
14,700.00	90.00	359.64	11,730.00	2,945.91	9.73	480,882.25	718,897.98	32.320709	-103.758530
14,800.00	90.00	359.64	11,730.00	3,045.91	9.10	480,982.25	718,897.35	32.320984	-103.758530
14,900.00	90.00	359.64	11,730.00	3,145.90	8.47	481,082.25	718,896.72	32.321258	-103.758531
15,000.00	90.00	359.64	11,730.00	3,245.90	7.84	481,182.25	718,896.09	32.321533	-103.758531

Database: EDM r5000.141\_Prod US WCDSC Permian NM Company:

Project: Eddy County (NAD 83 NM Eastern)

Sec 10-T23S-R31E Site:

Well: Aleutian 10-3 Fed Com 714H Wellbore #1 Wellbore:

Design: Permit Plan 1 Local Co-ordinate Reference:

TVD Reference: MD Reference: North Reference:

**Survey Calculation Method:** 

Well Aleutian 10-3 Fed Com 714H

RKB @ 3446.80ft RKB @ 3446.80ft

Grid

Measured Vertical Map Map  Depth Inclination Azimuth Depth +N/-S +E/-W Northing Easting  (ft) (°) (°) (ft) (ft) (ft) (usft) (usft) Latitude	
	Longitude
15,100.00 90.00 359.64 11,730.00 3,345.90 7.21 481,282.24 718,895.45 32.32 <sup>-</sup>	1808 -103.758531
15,200.00 90.00 359.64 11,730.00 3,445.90 6.58 481,382.24 718,894.82 32.32	2083 -103.758532
15,300.00 90.00 359.64 11,730.00 3,545.90 5.95 481,482.24 718,894.19 32.32	2358 -103.758532
15,400.00 90.00 359.64 11,730.00 3,645.89 5.31 481,582.24 718,893.56 32.32	2633 -103.758532
15,500.00 90.00 359.64 11,730.00 3,745.89 4.68 481,682.23 718,892.93 32.32	2908 -103.758533
15,600.00 90.00 359.64 11,730.00 3,845.89 4.05 481,782.23 718,892.30 32.32	3183 -103.758533
15,700.00 90.00 359.64 11,730.00 3,945.89 3.42 481,882.23 718,891.67 32.32	3457 -103.758533
15,800.00 90.00 359.64 11,730.00 4,045.89 2.79 481,982.23 718,891.04 32.32	3732 -103.758534
15,900.00 90.00 359.64 11,730.00 4,145.88 2.16 482,082.23 718,890.40 32.32 <sup>4</sup>	4007 -103.758534
16,000.00 90.00 359.64 11,730.00 4,245.88 1.53 482,182.22 718,889.77 32.32 <sub>4</sub>	
16,100.00 90.00 359.64 11,730.00 4,345.88 0.90 482,282.22 718,889.14 32.32 <sub>4</sub>	4557 -103.758534
16,200.00 90.00 359.64 11,730.00 4,445.88 0.26 482,382.22 718,888.51 32.32 <sub>4</sub>	
16,300.00 90.00 359.64 11,730.00 4,545.88 -0.37 482,482.22 718,887.88 32.32	
16,400.00 90.00 359.64 11,730.00 4,645.87 -1.00 482,582.22 718,887.25 32.32 <sup>1</sup>	
16,500.00 90.00 359.64 11,730.00 4,745.87 -1.63 482,682.21 718,886.62 32.32	
16,600.00 90.00 359.64 11,730.00 4,845.87 -2.26 482,782.21 718,885.99 32.32 <sup>1</sup>	
16,700.00 90.00 359.64 11,730.00 4,945.87 -2.89 482,882.21 718,885.36 32.320	
16,722.00 90.00 359.64 11,730.00 4,967.87 -3.03 482,904.21 718,885.22 32.320	6267 -103.758536
Cross section @ 16722' MD, 0' FSL, 430' FEL	
16,800.00 90.00 359.64 11,730.00 5,045.87 -3.52 482,982.21 718,884.72 32.320	
16,900.00 90.00 359.64 11,730.00 5,145.86 -4.15 483,082.20 718,884.09 32.320	
17,000.00 90.00 359.64 11,730.00 5,245.86 -4.78 483,182.20 718,883.46 32.32	
17,100.00 90.00 359.64 11,730.00 5,345.86 -5.42 483,282.20 718,882.83 32.32	
17,200.00 90.00 359.64 11,730.00 5,445.86 -6.05 483,382.20 718,882.20 32.32	
17,300.00 90.00 359.64 11,730.00 5,545.86 -6.68 483,482.20 718,881.57 32.32°	
17,400.00 90.00 359.64 11,730.00 5,645.85 -7.31 483,582.19 718,880.94 32.32	
17,500.00 90.00 359.64 11,730.00 5,745.85 -7.94 483,682.19 718,880.31 32.326	
17,600.00 90.00 359.64 11,730.00 5,845.85 -8.57 483,782.19 718,879.67 32.326	
17,700.00 90.00 359.64 11,730.00 5,945.85 -9.20 483,882.19 718,879.04 32.326	
17,800.00 90.00 359.64 11,730.00 6,045.85 -9.83 483,982.18 718,878.41 32.329	
17,900.00 90.00 359.64 11,730.00 6,145.84 -10.47 484,082.18 718,877.78 32.329	
18,000.00 90.00 359.64 11,730.00 6,245.84 -11.10 484,182.18 718,877.15 32.329	
18,100.00 90.00 359.64 11,730.00 6,345.84 -11.73 484,282.18 718,876.52 32.33(	
18,200.00 90.00 359.64 11,730.00 6,445.84 -12.36 484,382.18 718,875.89 32.33(	
18,300.00 90.00 359.64 11,730.00 6,545.84 -12.99 484,482.17 718,875.26 32.331	
18,400.00 90.00 359.64 11,730.00 6,645.83 -13.62 484,582.17 718,874.62 32.33(	
18,500.00 90.00 359.64 11,730.00 6,745.83 -14.25 484,682.17 718,873.99 32.33	
18,600.00 90.00 359.64 11,730.00 6,845.83 -14.88 484,782.17 718,873.36 32.33 18,700.00 90.00 359.64 11,730.00 6,945.83 -15.51 484,882.16 718,872.73 32.33	
18,800.00 90.00 359.64 11,730.00 6,945.83 -15.51 484,882.16 718,872.73 32.33 18,800.00 90.00 359.64 11,730.00 7,045.83 -16.15 484,982.16 718,872.10 32.33	
18,900.00 90.00 359.64 11,730.00 7,045.65 -10.15 464,962.16 718,672.10 52.55 18,900.00 90.00 359.64 11,730.00 7,145.82 -16.78 485,082.16 718,871.47 32.33	
19,000.00 90.00 359.64 11,730.00 7,145.82 -17.41 485,182.16 718,870.84 32.33	
19,100.00 90.00 359.64 11,730.00 7,245.82 -18.04 485,282.16 718,870.21 32.33	
19,200.00 90.00 359.64 11,730.00 7,445.82 -18.67 485,382.15 718,869.58 32.33	
19,300.00 90.00 359.64 11,730.00 7,445.82 -10.07 465,362.15 716,669.56 52.55.	
19,400.00 90.00 359.64 11,730.00 7,645.81 -19.93 485,582.15 718,868.31 32.33	
19,500.00 90.00 359.64 11,730.00 7,045.61 -19.93 465,362.15 716,066.51 32.33	
19,600.00 90.00 359.64 11,730.00 7,745.81 -21.20 485,782.15 718,867.05 32.334	
19,700.00 90.00 359.64 11,730.00 7,945.81 -21.83 485,882.14 718,866.42 32.334	
19,800.00 90.00 359.64 11,730.00 8,045.81 -22.46 485,982.14 718,865.79 32.334	
19,900.00 90.00 359.64 11,730.00 8,145.80 -23.09 486,082.14 718,865.16 32.33	
20,000.00 90.00 359.64 11,730.00 8,245.80 -23.72 486,182.14 718,864.53 32.33	
20,100.00 90.00 359.64 11,730.00 8,345.80 -24.35 486,282.13 718,863.89 32.33	
20,200.00 90.00 359.64 11,730.00 8,445.80 -24.98 486,382.13 718,863.26 32.33	

Database: EDM r5000.141\_Prod US Company: WCDSC Permian NM

Project: Eddy County (NAD 83 NM Eastern)

Site: Sec 10-T23S-R31E

Well: Aleutian 10-3 Fed Com 714H

Wellbore: Wellbore #1

Design: Permit Plan 1

Local Co-ordinate Reference:

TVD Reference: MD Reference: North Reference:

Survey Calculation Method:

Well Aleutian 10-3 Fed Com 714H

RKB @ 3446.80ft RKB @ 3446.80ft

Grid

Planned Survey									
Measured Depth (ft)	Inclination (°)	Azimuth (°)	Vertical Depth (ft)	+N/-S (ft)	+E/-W (ft)	Map Northing (usft)	Map Easting (usft)	Latitude	Longitude
20,300.00	90.00	359.64	11,730.00	8,545.80	-25.61	486,482.13	718,862.63	32.336102	-103.758547
20,400.00	90.00	359.64	11,730.00	8,645.79	-26.24	486,582.13	718,862.00	32.336377	-103.758548
20,500.00	90.00	359.64	11,730.00	8,745.79	-26.88	486,682.13	718,861.37	32.336651	-103.758548
20,600.00	90.00	359.64	11,730.00	8,845.79	-27.51	486,782.12	718,860.74	32.336926	-103.758548
20,700.00	90.00	359.64	11,730.00	8,945.79	-28.14	486,882.12	718,860.11	32.337201	-103.758549
20,800.00	90.00	359.64	11,730.00	9,045.79	-28.77	486,982.12	718,859.48	32.337476	-103.758549
20,900.00	90.00	359.64	11,730.00	9,145.78	-29.40	487,082.12	718,858.85	32.337751	-103.758549
21,000.00	90.00	359.64	11,730.00	9,245.78	-30.03	487,182.11	718,858.21	32.338026	-103.758549
21,100.00	90.00	359.64	11,730.00	9,345.78	-30.66	487,282.11	718,857.58	32.338301	-103.758550
21,200.00	90.00	359.64	11,730.00	9,445.78	-31.29	487,382.11	718,856.95	32.338576	-103.758550
21,300.00	90.00	359.64	11,730.00	9,545.78	-31.93	487,482.11	718,856.32	32.338850	-103.758550
21,400.00	90.00	359.64	11,730.00	9,645.77	-32.56	487,582.11	718,855.69	32.339125	-103.758551
21,500.00	90.00	359.64	11,730.00	9,745.77	-33.19	487,682.10	718,855.06	32.339400	-103.758551
21,600.00	90.00	359.64	11,730.00	9,845.77	-33.82	487,782.10	718,854.43	32.339675	-103.758551
21,700.00	90.00	359.64	11,730.00	9,945.77	-34.45	487,882.10	718,853.80	32.339950	-103.758552
21,800.00	90.00	359.64	11,730.00	10,045.77	-35.08	487,982.10	718,853.16	32.340225	-103.758552
21,886.00	90.00	359.64	11,730.00	10,131.76	-35.62	488,068.10	718,852.62	32.340461	-103.758552
LTP @ 21	1886' MD, 100	' FNL, 430' FI	EL						
21,900.00	90.00	359.64	11,730.00	10,145.76	-35.71	488,082.09	718,852.53	32.340500	-103.758552
21,966.13	90.00	359.64	11,730.00	10,211.89	-36.13	488,148.22	718,852.12	32.340682	-103.758552
PBHL; 20	)' FNL, 430' F	EL							
21,966.14	90.00	359.64	11,730.00	10,211.90	-36.13	488,148.23	718,852.12	32.340682	-103.758552

Design Targets									
Target Name - hit/miss target - Shape	Dip Angle (°)	Dip Dir. (°)	TVD (ft)	+N/-S (ft)	+E/-W (ft)	Northing (usft)	Easting (usft)	Latitude	Longitude
PBHL - Aleutian 10-3 Fe - plan misses target of - Point	0.00 center by 1021	0.00 11.96ft at 0.0	0.00 Oft MD (0.00	10,211.90 ) TVD, 0.00 N	-36.13 , 0.00 E)	488,148.23	718,852.12	32.340682	-103.758552

Plan Annotations				
Measured	Vertical	Local Coord	dinates	
Depth	Depth	+N/-S	+E/-W	
(ft)	(ft)	(ft)	(ft)	Comment
11,162.00	11,157.05	-265.00	30.00	KOP @ 11162' MD, 50' FSL, 430' FEL
11,403.00	11,391.01	-215.05	29.68	FTP @ 11403' MD, 100' FSL, 430' FEL
12,760.00	11,730.00	1,005.95	21.98	Cross NM077046 @ 12760' MD, 1321' FSL, 430' FEL
14,081.00	11,730.00	2,326.92	13.64	Cross NM121955 @ 14081' MD, 2641' FNL, 430' FEL
16,722.00	11,730.00	4,967.87	-3.03	Cross section @ 16722' MD, 0' FSL, 430' FEL
21,886.00	11,730.00	10,131.76	-35.62	LTP @ 21886' MD, 100' FNL, 430' FEL
21,966.13	11,730.00	10,211.89	-36.13	PBHL; 20' FNL, 430' FEL

# PECOS DISTRICT DRILLING CONDITIONS OF APPROVAL

OPERATOR'S NAME:
LEASE NO.:
NMNM0405444
Section 10, T.23 S., R.31 E., NMPM
COUNTY: Eddy County, New Mexico

WELL NAME & NO.: Aleutian 10-3 Fed Com 614H
SURFACE HOLE FOOTAGE: 315'/S & 490'/E
BOTTOM HOLE FOOTAGE 20'/N & 990'/E

WELL NAME & NO.: Aleutian 10-3 Fed Com 714H
SURFACE HOLE FOOTAGE: 315'/S & 460'/E
BOTTOM HOLE FOOTAGE 20'/N & 430'/E

COA

H2S	Yes	□ No	
Potash	None	☐ Secretary	☑ R-111-P
Cave/Karst Potential	Low	☐ Medium	☐ High
Cave/Karst Potential	Critical		
Variance	None	☑ Flex Hose	Other
Wellhead	Conventional	Multibowl	☐ Both
Other	✓ 4 String Area	☐ Capitan Reef	□WIPP
Other	Fluid Filled	▼ Cement Squeeze	☐ Pilot Hole
Special Requirements	☐ Water Disposal	<b>☑</b> COM	□ Unit

#### A. HYDROGEN SULFIDE

A Hydrogen Sulfide (H2S) Drilling Plan shall be activated 500 feet prior to drilling into the **Salado** formation. As a result, the Hydrogen Sulfide area must meet Onshore Order 6 requirements, which includes equipment and personnel/public protection items. If Hydrogen Sulfide is encountered, please provide measured values and formations to the BLM.

#### B. CASING

- 1. The 13-3/8 inch surface casing shall be set at approximately 725 feet (a minimum of 70 feet (Eddy County) into the Rustler Anhydrite and above the salt) and cemented to the surface.
  - a. If cement does not circulate to the surface, the appropriate BLM office shall be notified and a temperature survey utilizing an electronic type temperature

- survey with surface log readout will be used or a cement bond log shall be run to verify the top of the cement. Temperature survey will be run a minimum of six hours after pumping cement and ideally between 8-10 hours after completing the cement job.
- b. Wait on cement (WOC) time for a primary cement job will be a minimum of **24 hours in the Potash Area** or 500 pounds compressive strength, whichever is greater. (This is to include the lead cement)
- c. Wait on cement (WOC) time for a remedial job will be a minimum of 4 hours after bringing cement to surface or 500 pounds compressive strength, whichever is greater.
- d. If cement falls back, remedial cementing will be done prior to drilling out that string.
- 2. The minimum required fill of cement behind the 10-3/4 inch intermediate casing shall be set at approximately 4350 feet is:
  - Cement to surface. If cement does not circulate see B.1.a, c-d above. Wait on cement (WOC) time for a primary cement job is to include the lead cement slurry due to cave/karst or potash.

    Cement excess is less than 25%, more cement might be required.
  - ❖ In <u>R111 Potash Areas</u> if cement does not circulate to surface on the first two salt protection casing strings, the cement on the 3rd casing string must come to surface.

Intermediate casing must be kept fluid filled to meet BLM minimum collapse requirement.

- 3. The minimum required fill of cement behind the 8-5/8 inch intermediate casing is:
  - Cement to surface. If cement does not circulate see B.1.a, c-d above.
     Wait on cement (WOC) time for a primary cement job is to include the lead cement slurry due to cave/karst or potash.
     Cement excess is less than 25%, more cement might be required.

Operator has proposed to pump down 10-3/4" X 8-5/8" annulus. Operator must run a CBL from TD of the 8-5/8" casing to surface. Submit results to BLM.

- 4. The minimum required fill of cement behind the 5-1/2 inch production casing is:
  - Cement should tie-back at least 500 feet into previous casing string.
     Operator shall provide method of verification.
     Cement excess is less than 25%, more cement might be required.

#### C. PRESSURE CONTROL

- 1. Variance approved to use flex line from BOP to choke manifold. Manufacturer's specification to be readily available. No external damage to flex line. Flex line to be installed as straight as possible (no hard bends).'
- 2. Operator has proposed a multi-bowl wellhead assembly. This assembly will only be tested when installed on the surface casing. Minimum working pressure of the blowout preventer (BOP) and related equipment (BOPE) required for drilling below the surface casing shoe shall be **5000 (5M)** psi.
  - a. Wellhead shall be installed by manufacturer's representatives, submit documentation with subsequent sundry.
  - b. If the welding is performed by a third party, the manufacturer's representative shall monitor the temperature to verify that it does not exceed the maximum temperature of the seal.
  - c. Manufacturer representative shall install the test plug for the initial BOP test.
  - d. If the cement does not circulate and one inch operations would have been possible with a standard wellhead, the well head shall be cut off, cementing operations performed and another wellhead installed.
  - e. Whenever any seal subject to test pressure is broken, all the tests in OOGO2.III.A.2.i must be followed.

# D. SPECIAL REQUIREMENT (S)

# **Communitization Agreement**

- The operator will submit a Communitization Agreement to the Santa Fe Office, 301 Dinosaur Trail Santa Fe, New Mexico 87508, at least 90 days before the anticipated date of first production from a well subject to a spacing order issued by the New Mexico Oil Conservation Division. The Communitization Agreement will include the signatures of all working interest owners in all Federal and Indian leases subject to the Communitization Agreement (i.e., operating rights owners and lessees of record), or certification that the operator has obtained the written signatures of all such owners and will make those signatures available to the BLM immediately upon request.
- If the operator does not comply with this condition of approval, the BLM may take enforcement actions that include, but are not limited to, those specified in 43 CFR 3163.1.
- In addition, the well sign shall include the surface and bottom hole lease numbers. When the Communitization Agreement number is known, it shall also be on the sign.

Page 3 of 8

# **GENERAL REQUIREMENTS**

The BLM is to be notified in advance for a representative to witness:

- a. Spudding well (minimum of 24 hours)
- b. Setting and/or Cementing of all casing strings (minimum of 4 hours)
- c. BOPE tests (minimum of 4 hours)
  - Eddy County
    Call the Carlsbad Field Office, 620 East Greene St., Carlsbad, NM 88220, (575) 361-2822
  - Lea County
     Call the Hobbs Field Station, 414 West Taylor, Hobbs NM 88240, (575)
     393-3612
- 1. Unless the production casing has been run and cemented or the well has been properly plugged, the drilling rig shall not be removed from over the hole without prior approval.
  - a. In the event the operator has proposed to drill multiple wells utilizing a skid/walking rig. Operator shall secure the wellbore on the current well, after installing and testing the wellhead, by installing a blind flange of like pressure rating to the wellhead and a pressure gauge that can be monitored while drilling is performed on the other well(s).
  - b. When the operator proposes to set surface casing with Spudder Rig
    - Notify the BLM when moving in and removing the Spudder Rig.
    - Notify the BLM when moving in the 2<sup>nd</sup> Rig. Rig to be moved in within 90 days of notification that Spudder Rig has left the location.
    - BOP/BOPE test to be conducted per Onshore Oil and Gas Order No. 2 as soon as 2nd Rig is rigged up on well.
- 2. Floor controls are required for 3M or Greater systems. These controls will be on the rig floor, unobstructed, readily accessible to the driller and will be operational at all times during drilling and/or completion activities. Rig floor is defined as the area immediately around the rotary table; the area immediately above the substructure on which the draw works are located, this does not include the dog house or stairway area.
- 3. The record of the drilling rate along with the GR/N well log run from TD to surface (horizontal well vertical portion of hole) shall be submitted to the BLM office as well as all other logs run on the borehole 30 days from completion. If available, a digital copy of the logs is to be submitted in addition to the paper copies. The Rustler top and top and bottom of Salt are to be recorded on the Completion Report.

#### A. CASING

- 1. Changes to the approved APD casing program need prior approval if the items substituted are of lesser grade or different casing size or are Non-API. The Operator can exchange the components of the proposal with that of superior strength (i.e. changing from J-55 to N-80, or from 36# to 40#). Changes to the approved cement program need prior approval if the altered cement plan has less volume or strength or if the changes are substantial (i.e. Multistage tool, ECP, etc.). The initial wellhead installed on the well will remain on the well with spools used as needed.
- 2. Wait on cement (WOC) for Potash Areas: After cementing but before commencing any tests, the casing string shall stand cemented under pressure until both of the following conditions have been met: 1) cement reaches a minimum compressive strength of 500 psi for all cement blends, 2) until cement has been in place at least 24 hours. WOC time will be recorded in the driller's log. The casing intergrity test can be done (prior to the cement setting up) immediately after bumping the plug.
- 3. Wait on cement (WOC) for Water Basin: After cementing but before commencing any tests, the casing string shall stand cemented under pressure until both of the following conditions have been met: 1) cement reaches a minimum compressive strength of 500 psi at the shoe, 2) until cement has been in place at least 8 hours. WOC time will be recorded in the driller's log. See individual casing strings for details regarding lead cement slurry requirements. The casing intergrity test can be done (prior to the cement setting up) immediately after bumping the plug.
- 4. Provide compressive strengths including hours to reach required 500 pounds compressive strength prior to cementing each casing string. Have well specific cement details onsite prior to pumping the cement for each casing string.
- 5. No pea gravel permitted for remedial or fall back remedial without prior authorization from the BLM engineer.
- 6. On that portion of any well approved for a 5M BOPE system or greater, a pressure integrity test of each casing shoe shall be performed. Formation at the shoe shall be tested to a minimum of the mud weight equivalent anticipated to control the formation pressure to the next casing depth or at total depth of the well. This test shall be performed before drilling more than 20 feet of new hole.
- 7. If hardband drill pipe is rotated inside casing, returns will be monitored for metal. If metal is found in samples, drill pipe will be pulled and rubber protectors which have a larger diameter than the tool joints of the drill pipe will be installed prior to continuing drilling operations.
- 8. Whenever a casing string is cemented in the R-111-P potash area, the NMOCD requirements shall be followed.
- B. PRESSURE CONTROL

- 1. All blowout preventer (BOP) and related equipment (BOPE) shall comply with well control requirements as described in Onshore Oil and Gas Order No. 2 and API RP 53 Sec. 17.
- 2. If a variance is approved for a flexible hose to be installed from the BOP to the choke manifold, the following requirements apply: The flex line must meet the requirements of API 16C. Check condition of flexible line from BOP to choke manifold, replace if exterior is damaged or if line fails test. Line to be as straight as possible with no hard bends and is to be anchored according to Manufacturer's requirements. The flexible hose can be exchanged with a hose of equal size and equal or greater pressure rating. Anchor requirements, specification sheet and hydrostatic pressure test certification matching the hose in service, to be onsite for review. These documents shall be posted in the company man's trailer and on the rig floor.
- 3. 5M or higher system requires an HCR valve, remote kill line and annular to match. The remote kill line is to be installed prior to testing the system and tested to stack pressure.
- 4. If the operator has proposed a multi-bowl wellhead assembly in the APD. The following requirements must be met:
  - a. Wellhead shall be installed by manufacturer's representatives, submit documentation with subsequent sundry.
  - b. If the welding is performed by a third party, the manufacturer's representative shall monitor the temperature to verify that it does not exceed the maximum temperature of the seal.
  - c. Manufacturer representative shall install the test plug for the initial BOP test.
  - d. Whenever any seal subject to test pressure is broken, all the tests in OOGO2.III.A.2.i must be followed.
  - e. If the cement does not circulate and one inch operations would have been possible with a standard wellhead, the well head shall be cut off, cementing operations performed and another wellhead installed.
- 5. The appropriate BLM office shall be notified a minimum of 4 hours in advance for a representative to witness the tests.
  - a. In a water basin, for all casing strings utilizing slips, these are to be set as soon as the crew and rig are ready and any fallback cement remediation has been done. The casing cut-off and BOP installation can be initiated four hours after installing the slips, which will be approximately six hours after bumping the plug. For those casing strings not using slips, the minimum wait time before cut-off is eight hours after bumping the plug. BOP/BOPE testing can begin after cut-off or once cement reaches 500 psi compressive strength (including lead when specified), whichever is greater. However, if the float does not

- hold, cut-off cannot be initiated until cement reaches 500 psi compressive strength (including lead when specified).
- b. In potash areas, for all casing strings utilizing slips, these are to be set as soon as the crew and rig are ready and any fallback cement remediation has been done. For all casing strings, casing cut-off and BOP installation can be initiated at twelve hours after bumping the plug. However, **no tests** shall commence until the cement has had a minimum of 24 hours setup time, except the casing pressure test can be initiated immediately after bumping the plug (only applies to single stage cement jobs).
- c. The tests shall be done by an independent service company utilizing a test plug not a cup or J-packer. The operator also has the option of utilizing an independent tester to test without a plug (i.e. against the casing) pursuant to Onshore Order 2 with the pressure not to exceed 70% of the burst rating for the casing. Any test against the casing must meet the WOC time for water basin (8 hours) or potash (24 hours) or 500 pounds compressive strength, whichever is greater, prior to initiating the test (see casing segment as lead cement may be critical item).
- d. The test shall be run on a 5000 psi chart for a 2-3M BOP/BOP, on a 10000 psi chart for a 5M BOP/BOPE and on a 15000 psi chart for a 10M BOP/BOPE. If a linear chart is used, it shall be a one hour chart. A circular chart shall have a maximum 2 hour clock. If a twelve hour or twenty-four hour chart is used, tester shall make a notation that it is run with a two hour clock.
- e. The results of the test shall be reported to the appropriate BLM office.
- f. All tests are required to be recorded on a calibrated test chart. A copy of the BOP/BOPE test chart and a copy of independent service company test will be submitted to the appropriate BLM office.
- g. The BOP/BOPE test shall include a low pressure test from 250 to 300 psi. The test will be held for a minimum of 10 minutes if test is done with a test plug and 30 minutes without a test plug. This test shall be performed prior to the test at full stack pressure.
- h. BOP/BOPE must be tested by an independent service company within 500 feet of the top of the Wolfcamp formation if the time between the setting of the intermediate casing and reaching this depth exceeds 20 days. This test does not exclude the test prior to drilling out the casing shoe as per Onshore Order No. 2.

#### C. DRILLING MUD

Mud system monitoring equipment, with derrick floor indicators and visual and audio alarms, shall be operating before drilling into the Wolfcamp formation, and shall be used until production casing is run and cemented.

# D. WASTE MATERIAL AND FLUIDS

All waste (i.e. drilling fluids, trash, salts, chemicals, sewage, gray water, etc.) created as a result of drilling operations and completion operations shall be safely contained and disposed of properly at a waste disposal facility. No waste material or fluid shall be disposed of on the well location or surrounding area.

Porto-johns and trash containers will be on-location during fracturing operations or any other crew-intensive operations.

Page 8 of 8



Devon Energy Center 333 West Sheridan Avenue Oklahoma City, Oklahoma 73102-5015

# Hydrogen Sulfide (H<sub>2</sub>S) Contingency Plan

For

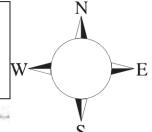
Aleutian 10-3 Fed Com 714H

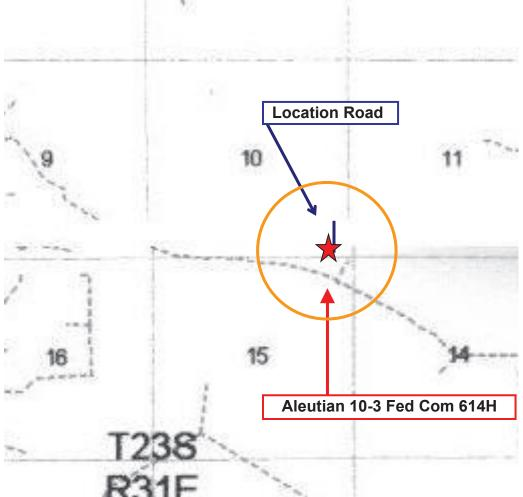
Sec-10 T-23S R-31E 315 FSL & 460' FEL LAT. = 32.3126113' N (NAD83) LONG = 103.7586125' W

**Eddy County NM** 

# Aleutian 10-3 Fed Com 714H

This is an open drilling site.  $H_2S$  monitoring equipment and emergency response equipment will be used within 500' of zones known to contain  $H_2S$ , including warning signs, wind indicators and  $H_2S$  monitor.





Assumed 100 ppm ROE = 3000' (Radius of Exposure)
100 ppm H2S concentration shall trigger activation of this plan.

# **Escape**

Crews shall escape upwind of escaping gas in the event of an emergency release of gas. Escape can be facilitated from the location entrance road. Crews should then block the entrance to the location from the lease road so as not to allow anyone traversing into a hazardous area. The blockade should be at a safe distance outside of the ROE. There are no homes or buildings in or near the ROE.

**Assumed 100 ppm ROE = 3000'** 

# 100 ppm H<sub>2</sub>S concentration shall trigger activation of this plan.

# **Emergency Procedures**

In the event of a release of gas containing H<sub>2</sub>S, the first responder(s) must

- Isolate the area and prevent entry by other persons into the 100 ppm ROE.
- Evacuate any public places encompassed by the 100 ppm ROE.
- Be equipped with H<sub>2</sub>S monitors and air packs in order to control the release.
- Use the "buddy system" to ensure no injuries occur during the response
- Take precautions to avoid personal injury during this operation.
- Contact operator and/or local officials to aid in operation. See list of phone numbers attached.
- Have received training in the
  - Detection of H₂S, and
  - Measures for protection against the gas,
  - Equipment used for protection and emergency response.

# **Ignition of Gas Source**

Should control of the well be considered lost and ignition considered, take care to protect against exposure to Sulfur Dioxide (SO<sub>2</sub>). Intentional ignition must be coordinated with the NMOCD and local officials. Additionally the NM State Police may become involved. NM State Police shall be the Incident Command on scene of any major release. Take care to protect downwind whenever there is an ignition of the gas

#### Characteristics of H<sub>2</sub>S and SO<sub>2</sub>

Common Name	Chemical Formula	Specific Gravity	Threshold Limit	Hazardous Limit	Lethal Concentration
Hydrogen Sulfide	H <sub>2</sub> S	1.189 Air = 1	10 ppm	100 ppm/hr	600 ppm
Sulfur Dioxide	SO <sub>2</sub>	2.21 Air = 1	2 ppm	N/A	1000 ppm

# **Contacting Authorities**

Devon Energy Corp. personnel must liaison with local and state agencies to ensure a proper response to a major release. Additionally, the OCD must be notified of the release as soon as possible but no later than 4 hours. Agencies will ask for information such as type and volume of release, wind direction, location of release, etc. Be prepared with all information available. The following call list of essential and potential responders has been prepared for use during a release. Devon Energy Corp. Company response must be in coordination with the State of New Mexico's 'Hazardous Materials Emergency Response Plan' (HMER)

# **Hydrogen Sulfide Drilling Operation Plan**

# I. HYDROGEN SULFIDE (H<sub>2</sub>S) TRAINING

All personnel, whether regularly assigned, contracted, or employed on an unscheduled basis, will receive training from a qualified instructor in the following areas prior to commencing drilling operations on this well:

- 1. The hazards and characteristics of hydrogen sulfide (H<sub>2</sub>S)
- 2. The proper use and maintenance of personal protective equipment and life support systems.
- 3. The proper use of H<sub>2</sub>S detectors, alarms, warning systems, briefing areas, evacuation procedures, and prevailing winds.
- 4. The proper techniques for first aid and rescue procedures.

In addition, supervisory personnel will be trained in the following areas:

- 1. The effects of H<sub>2</sub>S metal components. If high tensile tubulars are to be used, personnel will be trained in their special maintenance requirements.
- 2. Corrective action and shut-in procedures when drilling or reworking a well and blowout prevention and well control procedures.
- 3. The contents and requirements of the H<sub>2</sub>S Drilling Operations Plan and Public Protection Plan.

There will be an initial training session just prior to encountering a known or probable H<sub>2</sub>S zone (within 3 days or 500 feet) and weekly H<sub>2</sub>S and well control drills for all personnel in each crew. The initial training session shall include a review of the site specific H<sub>2</sub>S Drilling Operations Plan and the Public Protection Plan.

#### II. HYDROGEN SULFIDE TRAINING

Note: All H<sub>2</sub>S safety equipment and systems will be installed, tested, and operational when drilling reaches a depth of 500 feet above, or three days prior to penetrating the first zone containing or reasonably expected to contain H<sub>2</sub>S.

# 1. Well Control Equipment

- A. Flare line
- B. Choke manifold Remotely Operated
- C. Blind rams and pipe rams to accommodate all pipe sizes with properly sized closing unit
- D. Auxiliary equipment may include if applicable: annular preventer and rotating head.
- E. Mud/Gas Separator

# 2. Protective equipment for essential personnel:

30-minute SCBA units located at briefing areas, as indicated on well site diagram, with escape units available in the top doghouse. As it may be difficult to communicate audibly while wearing these units, hand signals shall be utilized.

# 3. H<sub>2</sub>S detection and monitoring equipment:

Portable H<sub>2</sub>S monitors positioned on location for best coverage and response. These units have warning lights which activate when H<sub>2</sub>S levels reach 10 ppm and audible sirens which activate at 15 ppm. Sensor locations:

- Bell nipple
- Possum Belly/Shale shaker
- Rig floor
- Choke manifold
- Cellar

# Visual warning systems:

- A. Wind direction indicators as shown on well site diagram
- B. Caution/ Danger signs shall be posted on roads providing direct access to locations. Signs will be painted a high visibility yellow with black lettering of sufficient size to be reasonable distance from the immediate location. Bilingual signs will be used when appropriate.

# 4. Mud program:

The mud program has been designed to minimize the volume of H<sub>2</sub>S circulated to surface. Proper mud weight, safe drilling practices and the use of H<sub>2</sub>S scavengers will minimize hazards when penetrating H<sub>2</sub>S bearing zones.

# 5. Metallurgy:

- A. All drill strings, casings, tubing, wellhead, blowout preventer, drilling spool, kill lines, choke manifold lines, and valves shall be H<sub>2</sub>S trim.
- B. All elastomers used for packing and seals shall be H<sub>2</sub>S trim.

#### 6. Communication:

- A. Company personnel have/use cellular telephones in the field.
- B. Land line (telephone) communications at Office

# 7. Well testing:

- A. Drill stem testing will be performed with a minimum number of personnel in the immediate vicinity, which are necessary to safety and adequately conduct the test. The drill stem testing will be conducted during daylight hours and formation fluids will not be flowed to the surface. All drill-stem-testing operations conducted in an H<sub>2</sub>S environment will use the closed chamber method of testing.
- B. There will be no drill stem testing.

Drilling Su	pervisor – Basin – Mark Kramer	405-823-4796
EHS Profe	essional – Laura Wright	405-439-8129
_		
Agency	Call List	
<u>Lea</u>	Hobbs	
County	Lea County Communication Authority	393-3981
<u>(575)</u>	State Police	392-5588
	City Police	397-9265
	Sheriff's Office	393-2515
	Ambulance	911
	Fire Department	397-9308
	LEPC (Local Emergency Planning Committee)	393-2870
	NMOCD	393-6161
	US Bureau of Land Management	393-3612
Eddy	Carlsbad	
<u>County</u>	State Police	885-3137
(575 <u>)</u>	City Police	885-211 <sup>2</sup>
,	Sheriff's Office	887-755
	Ambulance	911
	Fire Department	885-3125
	LEPC (Local Emergency Planning Committee)	887-3798
	US Bureau of Land Management	887-6544
	NM Emergency Response Commission (Santa Fe)	(505) 476-9600
	24 HR	(505) 476 3000
	National Emergency Response Center	(800) 424-8802
	National Pollution Control Center: Direct	(703) 872-6000
	For Oil Spills	(800) 280-7118
	·	(000) 200-7110
	Emergency Services Wild Well Control	(204) 704 4700
		(281) 784-4700
	Cudd Pressure Control (915) 699-0139	(915) 563-3356
	Halliburton	(575) 746-2757
	B. J. Services	(575) 746-3569
Give	Native Air – Emergency Helicopter – Hobbs (TX & NM)	(800) 642-7828
GPS	Flight For Life - Lubbock, TX	(806) 743-9911
position:	Aerocare - Lubbock, TX	(806) 747-8923
	Med Flight Air Amb - Albuquerque, NM	(575) 842-4433
	Lifeguard Air Med Svc. Albuquerque, NM	(800) 222-1222
	Poison Control (24/7)	(575) 272-3115
	Oil & Gas Pipeline 24 Hour Service	(800) 364-4366

Prepared in conjunction with Dave Small