Form 3160-3 (June 2015)

## UNITED STATES DEPARTMENT OF THE INTERIOR

FORM APPROVED
OMB No. 1004-0137
Expires: January 31, 201

5. Lease Serial No.

BUREAU OF LAND MANA	NMNM100558					
APPLICATION FOR PERMIT TO DE	RILL OR	REENTER		6. If Indian, Allotee o	or Tribe N	ame
1a. Type of work:  DRILL  RE  1b. Type of Well:  Oil Well  Gas Well  Oth	ENTER ner			7. If Unit or CA Agree		ame and No.
	gle Zone	Multiple Zone		8. Lease Name and V ROSEMARY 10 FE		
Name of Operator     EOG RESOURCES INCORPORATED				9. API Well No. 30 01	5 4767	5
	3b. Phone N (713) 651-7	o. (include area code 7000	e)	10. Field and Pool, o PERMIAN/PURPLE	_	-
4. Location of Well (Report location clearly and in accordance we At surface NESE / 2450 FSL / 707 FEL / LAT 32.05667  At proposed prod. zone SESE / 230 FSL / 990 FEL / LAT	7 / LONG -1	103.862737	17	11. Sec., T. R. M. or SEC 10/T26S/R30E		Survey or Area
14. Distance in miles and direction from nearest town or post office		7 20110 100.0001		12. County or Parish EDDY		13. State
15. Distance from proposed* location to nearest property or lease line, ft. (Also to nearest drig. unit line, if any)	16. No of ac	eres in lease	17. Spacin 960.0	ng.Unit dedicated to th	is well	
18. Distance from proposed location* to nearest well, drilling, completed	19. Proposed	d Depth / 18645 feet	20, BLM/ FED: NM	BIA Bond No. in file		
	22. Approxi: 10/15/2020	mate date work will	start*	23. Estimated duration 25 days	on	
	24. Attac	hments				
The following, completed in accordance with the requirements of (as applicable)	Onshore Oil	and Gas Order No. 1	, and the H	Iydraulic Fracturing ru	ile per 43	CFR 3162.3-3
<ol> <li>Well plat certified by a registered surveyor.</li> <li>A Drilling Plan.</li> <li>A Surface Use Plan (if the location is on National Forest System SUPO must be filed with the appropriate Forest Service Office).</li> </ol>		Item 20 above). 5. Operator certific	ation.	s unless covered by an mation and/or plans as a		·
25. Signature (Electronic Submission)		(Printed/Typed) TRASCHER / Ph:	(713) 651		Date 04/22/20	)20
Title Regulatory Specialist	<u>'</u>			'		
Approved by (Signature) (Electronic Submission)		(Printed/Typed) Layton / Ph: (575)	234-5959		Date 09/25/20	)20
Title Assistant Field Manager Lands & Minerals	Office Carlsb	pad Field Office				
	1 11 1 1	25 2 2 3 3 3 3 3 3 3 3 3 3 3				1 17.1 11

Application approval does not warrant or certify that the applicant holds legal or equitable title to those rights in the subject lease which would entitle the applicant to conduct operations thereon.

Conditions of approval, if any, are attached.

Title 18 U.S.C. Section 1001 and Title 43 U.S.C. Section 1212, make it a crime for any person knowingly and willfully to make to any department or agency of the United States any false, fictitious or fraudulent statements or representations as to any matter within its jurisdiction.

Oil base muds are not to be used until fresh water zones are cased and cemented providing isolation from the oil or diesel. This includes synthetic oils. Oil based mud, drilling fluids and solids must be contained in a ste

Will require a directional survey with the C-104

(Continued on page 2)

PPROVED WITH CONDITION

Once the well is spud, to prevent ground water contamination through whole or partial conduits from the surface, the operator shall drill without interruption through the fresh water zone or zones and shall immediately set in cement the water protection string

KP 11/13/2020 GEO Review

\*(Instructions on page 2)

**Approval Date: 09/25/2020** Entered - KMS NMOCD DISTRICT I
1625 N. French Dr., Hobbs, NM 88240
Phone: (575) 393-616 I Fax: (575) 393-0720
DISTRICT II
811 S. Firat St., Artesia, NM 88210
Phone: (575) 748-1283 Fax: (575) 748-9720
DISTRICT III
1000 Rio Braros Rd., Aztec, NM 87410
Phone: (505) 334-6178 Fax: (505) 334-6170
DISTRICT IV
1220 S. St. Francis Dr., Santa Fe, NM 87505
Phone: (505) 476-3406 Fax: (505) 476-3462

# State of New Mexico Energy, Minerals & Natural Resources Department OIL CONSERVATION DIVISION 1220 South St. Francis Dr. Santa Fe, New Mexico 87505

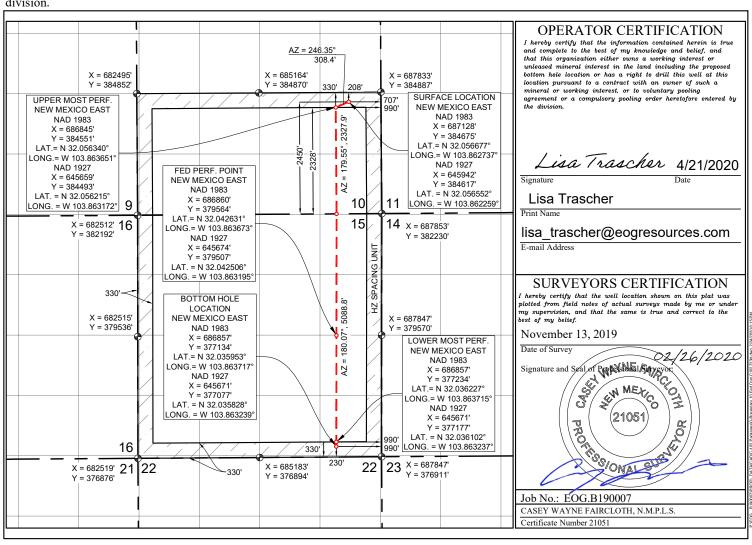
Form C-102
Revised August 1, 2011
Submit one copy to appropriate
District Office

☐ AMENDED REPORT

#### WELL LOCATION AND ACREAGE DEDICATION PLAT

A	PI Number			Pool Code Pool Name						
30-015- 4	7676		9822	0	Pui	rple Sage; Wolfd	amp (Gas)			
Property C	ode		•		Property Name			Well Nu	mber	
329793				ROS	SEMARY 10 F	ED COM		723H		
OGRID N	lo.				Operator Name			Elevat	ion	
7377				EO	G RESOURCE	ES, INC.		315	7'	
	Surface Location									
UL or lot no.	Section	Township	Range	Lot Idn	Feet from the	North/South line	Feet from the	East/West line	County	
1	10	26 S	30 E		2450	SOUTH	707	EAST	EDDY	
		•	Bott	om Hole I	Location If Diff	erent From Surfac	ee			
UL or lot no.	Section	Township	Range	Lot Idn	Feet from the	North/South line	Feet from the	East/West line	County	
Р	15	26 S	30 E		230	SOUTH	EAST	EDDY		
Dedicated Acres	Joint or	Infill	Consolidated Co	de Orde	r No.	•	•	•	•	
960.00										

No allowable will be assigned to this completion until all interests have been consolidated or a non-standard unit has been approved by the division.



Inten	t	As Dril	led										
API#	<b>†</b>												
Operator Name:						Prop	perty N	ame	:				Well Number
Kick (	Off Point	(KOP)											
UL	Section	Township	Range	Lot	Feet		From N	I/S	Feet	F	rom E/W	County	
Latit	<u>l</u> ude				Longitu	ude						NAD	
First T	Take Poir	nt (FTP)	Range	Lot	Feet		From N	ı/s	Feet	F	rom E/W	/ County	
Latit			age		Longitu	ıde						NAD	
Latit					Longite							10,15	
Last 1	Гake Poin	t (LTP)											
UL	Section	Township	Range	Lot	Feet	Fror	m N/S	Feet		From E/	W Cou	inty	
Latit	ude				Longitu	ıde		I			NAI	)	
											<u> </u>		
Is this	s well the	defining v	vell for th	ne Hori	zontal Տլ	pacing	g Unit?			]			
Is this	s well an	infill well?											
	ll is yes p ng Unit.	lease provi	ide API if	availal	ole, Ope	rator I	Name	and v	vell nı	umber f	or Defir	ning well f	or Horizontal
API#	ŧ												
Ope	rator Nai	me:	1			Prop	perty N	ame					Well Number

#### **Additional Operator Remarks**

#### **Location of Well**

0. SHL: NESE / 2450 FSL / 707 FEL / TWSP: 26S / RANGE: 30E / SECTION: 10 / LAT: 32.056677 / LONG: -103.862737 ( TVD: 0 feet, MD: 0 feet ) PPP: NESE / 330 FSL / 990 FEL / TWSP: 26S / RANGE: 30E / SECTION: 10 / LAT: 32.05634 / LONG: -103.863651 ( TVD: 11097 feet, MD: 11222 feet )  $BHL: SESE / 230 \; FSL / \; 990 \; FEL / \; TWSP: \; 26S / \; RANGE: \; 30E / \; SECTION: \; 15 / \; LAT: \; 32.035953 / \; LONG: \; -103.863717 \; (\; TVD: \; 11140 \; feet, \; MD: \; 18645 \; feet \; )$ 

#### **BLM Point of Contact**

Name: Tanja Baca

Title: Land Law Examiner Phone: (575) 234-5940 Email: tabaca@blm.gov



(Form 3160-3, page 3)

**Approval Date: 09/25/2020** 

# PECOS DISTRICT DRILLING CONDITIONS OF APPROVAL

OPERATOR'S NAME: | EOG RESOURCES, INC.

LEASE NO.: | NMNM100558

WELL NAME & NO.: ROSEMARY 10 FED COM 702H - 735H

LOCATION: | Section 10, T.26 S., R.30 E., NMPM

**COUNTY:** | **EDDY County, New Mexico** 

COA

H2S	O Yes	• No	
Potash	None	<ul><li>Secretary</li></ul>	© R-111-P
Cave/Karst Potential	O Low	• Medium	O High
Variance	O None	• Flex Hose	Other
Wellhead	Conventional	• Multibowl	OBoth
Other	☐4 String Area	☐ Capitan Reef	□WIPP
Other	☐ Fluid Filled		☐ Pilot Hole
Special Requirements	☐ Water Disposal	<b>☑</b> COM	□ Unit

#### A. Hydrogen Sulfide

1. Hydrogen Sulfide (H2S) monitors shall be installed prior to drilling out the surface shoe. If H2S is detected in concentrations greater than 100 ppm, the Hydrogen Sulfide area shall meet Onshore Order 6 requirements, which includes equipment and personnel/public protection items. If Hydrogen Sulfide is encountered, provide measured values and formations to the BLM.

#### **B. CASING**

#### Primary Casing Design

- 1. The 9-5/8 inch surface casing shall be set at approximately 990 feet (a minimum of 70 feet (Eddy County) into the Rustler Anhydrite and above the salt) and cemented to the surface.
  - a. If cement does not circulate to the surface, the appropriate BLM office shall be notified and a temperature survey utilizing an electronic type temperature survey with surface log readout will be used or a cement bond log shall be run to verify the top of the cement. Temperature survey will be run a minimum of six hours after pumping cement and ideally between 8-10 hours after completing the cement job.
  - b. Wait on cement (WOC) time for a primary cement job will be a minimum of **8** hours or 500 pounds compressive strength, whichever is greater. (This is to

- include the lead cement)
- c. Wait on cement (WOC) time for a remedial job will be a minimum of 4 hours after bringing cement to surface or 500 pounds compressive strength, whichever is greater.
- d. If cement falls back, remedial cementing will be done prior to drilling out that string.
- 2. The minimum required fill of cement behind the **7-5/8** inch intermediate casing is:

Operator has proposed to cement in two stages by conventionally cementing the first stage and performing a bradenhead squeeze on the second stage.

#### First Stage

• Operator will cement to **5,695** feet with intent to reach the top of Brushy Canyon.

#### **Second Stage**

• Operator will perform bradenhead squeeze. Cement to surface. If cement does not circulate see B.1.a, c-d above.

Operator has proposed to pump down 9-5/8" X 7-5/8" annulus. <u>Operator must run Echo-meter to verify fluid top and the volume of displacement fluid above the cement slurry in the annulus.</u>

- ❖ In <u>Medium/High Cave/Karst Areas</u> if cement does not circulate to surface on the first two casing strings, the cement on the 3rd casing string must come to surface.
- 3. The minimum required fill of cement behind the 5-1/2 inch production casing is:
  - Cement should tie-back at least **200 feet** into previous casing string. Operator shall provide method of verification.

#### **Alternate Casing Design**

- 4. The 13-3/8 inch surface casing shall be set at approximately 990 feet (a minimum of 70 feet (Eddy County) into the Rustler Anhydrite and above the salt) and cemented to the surface.
  - a. If cement does not circulate to the surface, the appropriate BLM office shall be notified and a temperature survey utilizing an electronic type temperature survey with surface log readout will be used or a cement bond log shall be run to verify the top of the cement. Temperature survey will be run a minimum of six hours after pumping cement and ideally between 8-10 hours after completing the cement job.
  - b. Wait on cement (WOC) time for a primary cement job will be a minimum of 8

- **hours** or 500 pounds compressive strength, whichever is greater. (This is to include the lead cement)
- c. Wait on cement (WOC) time for a remedial job will be a minimum of 4 hours after bringing cement to surface or 500 pounds compressive strength, whichever is greater.
- d. If cement falls back, remedial cementing will be done prior to drilling out that string.
- 5. The minimum required fill of cement behind the **9-5/8** inch first intermediate casing is:
  - Cement to surface. If cement does not circulate see B.1.a, c-d above.
- 6. The minimum required fill of cement behind the **7-5/8** inch second intermediate casing is:

Operator has proposed to cement in two stages by conventionally cementing the first stage and performing a bradenhead squeeze on the second stage.

#### First Stage

• Operator will cement to **5,695** feet with intent to reach the top of Brushy Canyon.

#### **Second Stage**

- Operator will perform bradenhead squeeze. Cement should tie-back at least 200 feet into previous casing string. Operator shall provide method of verification.
- ❖ In <u>Medium/High Cave/Karst Areas</u> if cement does not circulate to surface on the first two casing strings, the cement on the 3rd casing string must come to surface.

Operator has proposed to pump down 9-5/8" X 7-5/8" annulus. Operator must run Echo-meter to verify fluid top and the volume of displacement fluid above the cement slurry in the annulus.

- 7. The minimum required fill of cement behind the 5-1/2 inch production casing is:
  - Cement should tie-back at least **200 feet** into previous casing string. Operator shall provide method of verification.

#### C. PRESSURE CONTROL

- 1. Variance approved to use flex line from BOP to choke manifold. Manufacturer's specification to be readily available. No external damage to flex line. Flex line to be installed as straight as possible (no hard bends).'
- 2. Operator has proposed a multi-bowl wellhead assembly. This assembly will only be tested when installed on the surface casing. Minimum working pressure of the blowout preventer (BOP) and related equipment (BOPE) required for drilling below the surface casing shoe shall be 10,000 (10M) psi. Variance is approved to use a 5000 (5M) Annular which shall be tested to 5000 (5M) psi.
  - a. Wellhead shall be installed by manufacturer's representatives, submit documentation with subsequent sundry.
  - b. If the welding is performed by a third party, the manufacturer's representative shall monitor the temperature to verify that it does not exceed the maximum temperature of the seal.
  - c. Manufacturer representative shall install the test plug for the initial BOP test.
  - d. If the cement does not circulate and one inch operations would have been possible with a standard wellhead, the well head shall be cut off, cementing operations performed and another wellhead installed.
  - e. Whenever any seal subject to test pressure is broken, all the tests in OOGO2.III.A.2.i must be followed.

#### D. SPECIAL REQUIREMENT (S)

#### **Communitization Agreement**

- The operator will submit a Communitization Agreement to the Santa Fe Office, 301 Dinosaur Trail Santa Fe, New Mexico 87508, at least 90 days before the anticipated date of first production from a well subject to a spacing order issued by the New Mexico Oil Conservation Division. The Communitization Agreement will include the signatures of all working interest owners in all Federal and Indian leases subject to the Communitization Agreement (i.e., operating rights owners and lessees of record), or certification that the operator has obtained the written signatures of all such owners and will make those signatures available to the BLM immediately upon request.
- If the operator does not comply with this condition of approval, the BLM may take enforcement actions that include, but are not limited to, those specified in 43 CFR 3163.1.
- In addition, the well sign shall include the surface and bottom hole lease numbers. When the Communitization Agreement number is known, it shall also be on the sign.

#### JJP09102020

Page 4 of 9

#### **GENERAL REQUIREMENTS**

The BLM is to be notified in advance for a representative to witness:

- a. Spudding well (minimum of 24 hours)
- b. Setting and/or Cementing of all casing strings (minimum of 4 hours)
- c. BOPE tests (minimum of 4 hours)
  - \( \text{Chaves and Roosevelt Counties} \)
     \( \text{Call the Roswell Field Office, 2909 West Second St., Roswell NM 88201.} \)
     \( \text{During office hours call (575) 627-0272.} \)
     \( \text{After office hours call (575)} \)
- 1. Unless the production casing has been run and cemented or the well has been properly plugged, the drilling rig shall not be removed from over the hole without prior approval.
  - a. In the event the operator has proposed to drill multiple wells utilizing a skid/walking rig. Operator shall secure the wellbore on the current well, after installing and testing the wellhead, by installing a blind flange of like pressure rating to the wellhead and a pressure gauge that can be monitored while drilling is performed on the other well(s).
  - b. When the operator proposes to set surface casing with Spudder Rig
    - Notify the BLM when moving in and removing the Spudder Rig.
    - Notify the BLM when moving in the 2<sup>nd</sup> Rig. Rig to be moved in within 90 days of notification that Spudder Rig has left the location.
    - BOP/BOPE test to be conducted per Onshore Oil and Gas Order No. 2 as soon as 2nd Rig is rigged up on well.
- 2. Floor controls are required for 3M or Greater systems. These controls will be on the rig floor, unobstructed, readily accessible to the driller and will be operational at all times during drilling and/or completion activities. Rig floor is defined as the area immediately around the rotary table; the area immediately above the substructure on which the draw works are located, this does not include the dog house or stairway area.

3. The record of the drilling rate along with the GR/N well log run from TD to surface (horizontal well – vertical portion of hole) shall be submitted to the BLM office as well as all other logs run on the borehole 30 days from completion. If available, a digital copy of the logs is to be submitted in addition to the paper copies. The Rustler top and top and bottom of Salt are to be recorded on the Completion Report.

#### A. CASING

- 1. Changes to the approved APD casing program need prior approval if the items substituted are of lesser grade or different casing size or are Non-API. The Operator can exchange the components of the proposal with that of superior strength (i.e. changing from J-55 to N-80, or from 36# to 40#). Changes to the approved cement program need prior approval if the altered cement plan has less volume or strength or if the changes are substantial (i.e. Multistage tool, ECP, etc.). The initial wellhead installed on the well will remain on the well with spools used as needed.
- 2. Wait on cement (WOC) for Potash Areas: After cementing but before commencing any tests, the casing string shall stand cemented under pressure until both of the following conditions have been met: 1) cement reaches a minimum compressive strength of 500 psi for all cement blends, 2) until cement has been in place at least 24 hours. WOC time will be recorded in the driller's log. The casing intergrity test can be done (prior to the cement setting up) immediately after bumping the plug.
- 3. Wait on cement (WOC) for Water Basin: After cementing but before commencing any tests, the casing string shall stand cemented under pressure until both of the following conditions have been met: 1) cement reaches a minimum compressive strength of 500 psi at the shoe, 2) until cement has been in place at least 8 hours. WOC time will be recorded in the driller's log. See individual casing strings for details regarding lead cement slurry requirements. The casing intergrity test can be done (prior to the cement setting up) immediately after bumping the plug.
- 4. Provide compressive strengths including hours to reach required 500 pounds compressive strength prior to cementing each casing string. Have well specific cement details onsite prior to pumping the cement for each casing string.
- 5. No pea gravel permitted for remedial or fall back remedial without prior authorization from the BLM engineer.
- 6. On that portion of any well approved for a 5M BOPE system or greater, a pressure integrity test of each casing shoe shall be performed. Formation at the shoe shall be tested to a minimum of the mud weight equivalent anticipated to control the formation pressure to the next casing depth or at total depth of the well. This test shall be performed before drilling more than 20 feet of new hole.
- 7. If hardband drill pipe is rotated inside casing, returns will be monitored for metal. If metal is found in samples, drill pipe will be pulled and rubber protectors which have a

- larger diameter than the tool joints of the drill pipe will be installed prior to continuing drilling operations.
- 8. Whenever a casing string is cemented in the R-111-P potash area, the NMOCD requirements shall be followed.

#### B. PRESSURE CONTROL

- 1. All blowout preventer (BOP) and related equipment (BOPE) shall comply with well control requirements as described in Onshore Oil and Gas Order No. 2 and API RP 53 Sec. 17.
- 2. If a variance is approved for a flexible hose to be installed from the BOP to the choke manifold, the following requirements apply: Check condition of flexible line from BOP to choke manifold, replace if exterior is damaged or if line fails test. Line to be as straight as possible with no hard bends and is to be anchored according to Manufacturer's requirements. The flexible hose can be exchanged with a hose of equal size and equal or greater pressure rating. Anchor requirements, specification sheet and hydrostatic pressure test certification matching the hose in service, to be onsite for review. These documents shall be posted in the company man's trailer and on the rig floor.
- 3. 5M or higher system requires an HCR valve, remote kill line and annular to match. The remote kill line is to be installed prior to testing the system and tested to stack pressure.
- 4. If the operator has proposed a multi-bowl wellhead assembly in the APD. The following requirements must be met:
  - a. Wellhead shall be installed by manufacturer's representatives, submit documentation with subsequent sundry.
  - b. If the welding is performed by a third party, the manufacturer's representative shall monitor the temperature to verify that it does not exceed the maximum temperature of the seal.
  - c. Manufacturer representative shall install the test plug for the initial BOP test.
  - d. Whenever any seal subject to test pressure is broken, all the tests in OOGO2.III.A.2.i must be followed.
  - e. If the cement does not circulate and one inch operations would have been possible with a standard wellhead, the well head shall be cut off, cementing operations performed and another wellhead installed.
- 5. The appropriate BLM office shall be notified a minimum of 4 hours in advance for a representative to witness the tests.
  - a. In a water basin, for all casing strings utilizing slips, these are to be set as soon as the crew and rig are ready and any fallback cement remediation has been

done. The casing cut-off and BOP installation can be initiated four hours after installing the slips, which will be approximately six hours after bumping the plug. For those casing strings not using slips, the minimum wait time before cut-off is eight hours after bumping the plug. BOP/BOPE testing can begin after cut-off or once cement reaches 500 psi compressive strength (including lead when specified), whichever is greater. However, if the float does not hold, cut-off cannot be initiated until cement reaches 500 psi compressive strength (including lead when specified).

- b. In potash areas, for all casing strings utilizing slips, these are to be set as soon as the crew and rig are ready and any fallback cement remediation has been done. For all casing strings, casing cut-off and BOP installation can be initiated at twelve hours after bumping the plug. However, **no tests** shall commence until the cement has had a minimum of 24 hours setup time.
- c. The tests shall be done by an independent service company utilizing a test plug not a cup or J-packer. The operator also has the option of utilizing an independent tester to test without a plug (i.e. against the casing) pursuant to Onshore Order 2 with the pressure not to exceed 70% of the burst rating for the casing. Any test against the casing must meet the WOC time for water basin (8 hours) or potash (24 hours) or 500 pounds compressive strength, whichever is greater, prior to initiating the test (see casing segment as lead cement may be critical item).
- d. The test shall be run on a 5000 psi chart for a 2-3M BOP/BOP, on a 10000 psi chart for a 5M BOP/BOPE and on a 15000 psi chart for a 10M BOP/BOPE. If a linear chart is used, it shall be a one hour chart. A circular chart shall have a maximum 2 hour clock. If a twelve hour or twenty-four hour chart is used, tester shall make a notation that it is run with a two hour clock.
- e. The results of the test shall be reported to the appropriate BLM office.
- f. All tests are required to be recorded on a calibrated test chart. A copy of the BOP/BOPE test chart and a copy of independent service company test will be submitted to the appropriate BLM office.
- g. The BOP/BOPE test shall include a low pressure test from 250 to 300 psi. The test will be held for a minimum of 10 minutes if test is done with a test plug and 30 minutes without a test plug. This test shall be performed prior to the test at full stack pressure.
- h. BOP/BOPE must be tested by an independent service company within 500 feet of the top of the Wolfcamp formation if the time between the setting of the intermediate casing and reaching this depth exceeds 20 days. This test does not exclude the test prior to drilling out the casing shoe as per Onshore Order No. 2.

#### C. DRILLING MUD

Mud system monitoring equipment, with derrick floor indicators and visual and audio alarms, shall be operating before drilling into the Wolfcamp formation, and shall be used until production casing is run and cemented.

#### D. WASTE MATERIAL AND FLUIDS

All waste (i.e. drilling fluids, trash, salts, chemicals, sewage, gray water, etc.) created as a result of drilling operations and completion operations shall be safely contained and disposed of properly at a waste disposal facility. No waste material or fluid shall be disposed of on the well location or surrounding area.

Porto-johns and trash containers will be on-location during fracturing operations or any other crew-intensive operations.

Page 9 of 9

#### 1. GEOLOGIC NAME OF SURFACE FORMATION:

Permian

#### 2. ESTIMATED TOPS OF IMPORTANT GEOLOGICAL MARKERS:

Rustler	859'
Tamarisk Anhydrite	935'
Top of Salt	1,244'
Base of Salt	3,482'
Lamar	3,614'
Bell Canyon	3,643'
Cherry Canyon	4,405'
Brushy Canyon	5,682'
Bone Spring Lime	7,483'
Leonard	7,576
1 <sup>st</sup> Bone Spring Sand	8,424'
2 <sup>nd</sup> Bone Spring Shale	8,705
2 <sup>nd</sup> Bone Spring Sand	9,070'
3 <sup>rd</sup> Bone Spring Carb	9,682'
3 <sup>rd</sup> Bone Spring Sand	10,351'
Wolfcamp	10,744
TD	11,140'

#### 3. ESTIMATED DEPTHS OF ANTICIPATED FRESH WATER, OIL OR GAS:

Upper Permian Sands	0-400'	Fresh Water
Cherry Canyon	4,405'	Oil
Brushy Canyon	5,682'	Oil
1st Bone Spring Sand	8,424'	Oil
2 <sup>nd</sup> Bone Spring Shale	8,705'	Oil
2 <sup>nd</sup> Bone Spring Sand	9,070'	Oil
3 <sup>rd</sup> Bone Spring Carb	9,682'	Oil
3 <sup>rd</sup> Bone Spring Sand	10,351'	Oil
Wolfcamp	10,744'	Oil

No other Formations are expected to give up oil, gas or fresh water in measurable quantities. Surface fresh water sands will be protected by setting 9.625" casing at 990' and circulating cement back to surface.

#### 4. CASING PROGRAM - NEW

Hole		Csg				DF <sub>min</sub>	DF <sub>min</sub>	DF <sub>min</sub>
Size	Interval	OD	Weight	Grade	Conn	Collapse	Burst	Tension
12.25"	0' – 990'	9.625"	40#	J-55	LTC	1.125	1.25	1.60
8.75"	0'-9,810'	7.625"	29.7#	HCP-110	FXL	1.125	1.25	1.60
6.75"	0'-9,310'	5.5"	20#	P-110EC	DWC/C-IS	1.125	1.25	1.60
					MS			
6.75"	9,310'-9,810'	5.5"	20#	P-110EC	VAM SFC	1.125	1.25	1.60
6.75"	9,810' – 18,645'	5.5"	20#	P-110EC	DWC/C-IS	1.125	1.25	1.60
					MS			

Variance is requested to waive the centralizer requirements for the 7-5/8" FJ casing in the 8-3/4" hole size. An expansion additive will be utilized, in the cement slurry, for the entire length of the 8-3/4" hole interval to maximize cement bond and zonal isolation.

Variance is also requested to waive any centralizer requirements for the 5-1/2" FJ casing in the 6-3/4" hole size. An expansion additive will be utilized, in the cement slurry, for the entire length of the 6-3/4" hole interval to maximize cement bond and zonal isolation.

Variance is also requested to waive the annular clearance requirements for the 5-1/2" casing by 7-5/8" casing annulus to the proposed top of cement.

EOG requests permission to allow deviation from the 0.422" annulus clearance requirement from Onshore Order #2 under the following conditions:

- Annular clearance to meet or exceed 0.422" between intermediate casing ID and production casing coupling only on the first 500' overlap between both casing strings.
- Annular clearance less than 0.422" is acceptable for the curve and lateral portions of the production open hole section.

EOG Resources also requests approval to implement Casing Design B (pg. 8-9). BLM will be notified of elected design at spud.

#### **Cementing Program:**

	No.	Wt.	Yld	
Depth	Sacks	ppg	Ft <sup>3</sup> /sk	Slurry Description
990'	850	13.5	1.73	Lead: Class C + 4.0% Bentonite Gel + 0.5% CaCl <sub>2</sub> + 0.25
9-5/8"				lb/sk Cello-Flake (TOC @ Surface)
	100	14.8	1.34	Tail: Class C + 0.6% FL-62 + 0.25 lb/sk Cello-Flake + 0.2%
				Sodium Metasilicate (TOC @ 790')
9,810'	520	14.2	1.11	1st Stage (Tail): Class C + 0.6% Halad-9 + 0.45% HR-601 +
7-5/8"				3% Microbond (TOC @ 5,550')
	1,000	12.7	2.30	2 <sup>nd</sup> Stage (Bradenhead squeeze): Class C + 3% Salt + 1%
				PreMag-M + 6% Bentonite Gel (TOC @ surface)
18,645'	780	14.2	1.31	Lead: Class H + 0.4% Halad-344 + 0.35% HR-601 + 3%
5-1/2"				Microbond (TOC @ 9,310')

Additive	Purpose
Bentonite Gel	Lightweight/Lost circulation prevention
Calcium Chloride	Accelerator
Cello-flake	Lost circulation prevention
Sodium Metasilicate	Accelerator
MagOx	Expansive agent
Pre-Mag-M	Expansive agent
Sodium Chloride	Accelerator
FL-62	Fluid loss control
Halad-344	Fluid loss control
Halad-9	Fluid loss control
HR-601	Retarder
Microbond	Expansive Agent

EOG requests to pump a two stage cement job on the 7-5/8" intermediate casing string with the first stage being pumped conventionally with the calculated top of cement at the Brushy Canyon (5,682') and the second stage performed as a bradenhead squeeze with planned cement from the Brushy Canyon to surface. If necessary, a top out consisting of 1,000 sacks of Class C cement + 3% Salt + 1% PreMag-M + 6% Bentonite Gel (2.30 yld, 12.91 ppg) will be executed as a contingency. The final cement top will be verified by Echo-meter.

EOG will include the Echo-meter verified fluid top and the volume of displacement fluid above the cement slurry in the annulus in all post-drill sundries on wells utilizing this cement program.

EOG will report to the BLM the volume of fluid (limited to 5 bbls) used to flush intermediate casing valves following backside cementing procedures.

Note: Cement volumes based on bit size plus at least 25% excess in the open hole plus 10% excess in the cased-hole overlap section.

#### 5. MINIMUM SPECIFICATIONS FOR PRESSURE CONTROL:

Variance is requested to use a co-flex line between the BOP and choke manifold (instead of using a 4" OD steel line).

The minimum blowout preventer equipment (BOPE) shown in Exhibit #1 will consist of a single ram, mud cross and double ram-type (10,000 psi WP) preventer and an annular preventer (5,000-psi WP). Both units will be hydraulically operated and the ram-type will be equipped with blind rams on bottom and drill pipe rams on top.

Variance is requested to use a 5,000 psi annular BOP with the 10,000 psi BOP stack.

Pipe rams and blind rams will be operationally checked on each trip out of the hole. These checks will be noted on the daily tour sheets.

A hydraulically operated choke will be installed prior to drilling out of the intermediate casing shoe.

#### 6. TYPES AND CHARACTERISTICS OF THE PROPOSED MUD SYSTEM:

During this procedure we plan to use a Closed-Loop System and haul contents to the required disposal.

The applicable depths and properties of the drilling fluid systems are as follows.

Depth	Type	Weight (ppg)	Viscosity	Water Loss
0 – 990'	Fresh - Gel	8.6-8.8	28-34	N/c
990' – 9,810'	Brine	10.0-10.2	28-34	N/c
9,810' – 10,674'	Oil Base	8.7-9.4	58-68	N/c - 6
10,674' – 18,645'	Oil Base	10.0-14.0	58-68	3 - 6
Lateral				

The highest mud weight needed to balance formation is expected to be 11.5 ppg. In order to maintain hole stability, mud weights up to 14.0 ppg may be utilized.

An electronic pit volume totalizer (PVT) will be utilized on the circulating system, to monitor pit volume, flow rate, pump pressure and stroke rate.

Sufficient mud materials to maintain mud properties and meet minimum lost circulation and weight increase requirements will be kept at the wellsite at all times.

#### 7. AUXILIARY WELL CONTROL AND MONITORING EQUIPMENT:

- (A) A kelly cock will be kept in the drill string at all times.
- (B) A full opening drill pipe-stabbing valve (inside BOP) with proper drill pipe connections will be on the rig floor at all times.
- (C) H<sub>2</sub>S monitoring and detection equipment will be utilized from surface casing point to TD.

#### 8. LOGGING, TESTING AND CORING PROGRAM:

Open-hole logs are not planned for this well.

GR-CCL Will be run in cased hole during completions phase of operations.

# 9. ABNORMAL CONDITIONS, PRESSURES, TEMPERATURES AND POTENTIAL HAZARDS:

The estimated bottom-hole temperature (BHT) at TD is 181 degrees F with an estimated maximum bottom-hole pressure (BHP) at TD of 8,101 psig and a maximum anticipated surface pressure of 5,650 psig (based on 14.0 ppg MW). No hydrogen sulfide or other hazardous gases or fluids have been encountered, reported or are known to exist at this depth in this area. Severe loss circulation is expected from 7,300' to Intermediate casing point.

#### 10. ANTICIPATED STARTING DATE AND DURATION OF OPERATIONS:

The drilling operation should be finished in approximately one month. If the well is productive, an additional 60-90 days will be required for completion and testing before a decision is made to install permanent facilities.

(A) EOG Resources requests the option to contract a Surface Rig to drill, set surface casing, and cement on the subject well. After WOC 8 hours or 500 psi compressive strength (whichever is greater), the Surface Rig will move off so the wellhead can be installed. A welder will cut the casing to the proper height and weld on the wellhead (both "A" and "B" sections). The weld will be tested to 1000 psi. All valves will be closed and a wellhead cap will be installed (diagram attached). If the timing between rigs is such that EOG Resources would not be able to preset the surface, the Primary Rig will MIRU and drill the well in its entirety per the APD.

#### 11. WELLHEAD:

A multi-bowl wellhead system will be utilized.

After running the 9-5/8" surface casing, a 9-5/8" BOP/BOPE system with a minimum working pressure of 10,000 psi will be installed on the wellhead system and will be pressure tested to 250 psi low followed by a 10,000 psi pressure test. This pressure test will be repeated at least every 30 days, as per Onshore Order No. 2

The minimum working pressure of the BOP and related BOPE required for drilling below the surface casing shoe shall be 10,000 psi.

The multi-bowl wellhead will be installed by vendor's representative(s). A copy of the installation instructions for the Cactus Multi-Bowl WH system has been sent to the NM BLM office in Carlsbad, NM.

The wellhead will be installed by a third party welder while being monitored by WH vendor's representative.

All BOP equipment will be tested utilizing a conventional test plug. Not a cup or J-packer type.

A solid steel body pack-off will be utilized after running and cementing the intermediate casing. After installation the pack-off and lower flange will be pressure tested to 5000 psi.

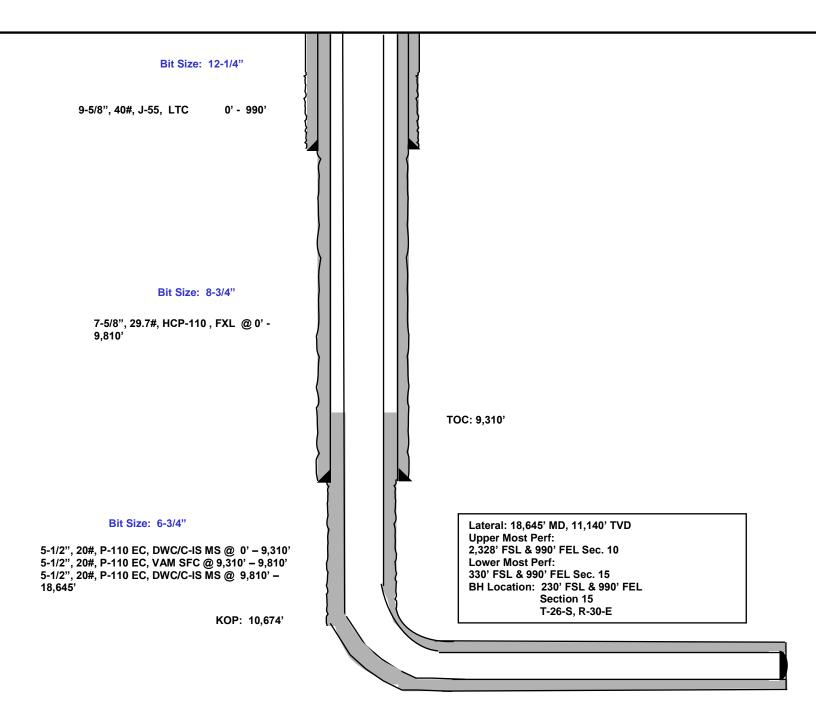
Casing strings will be tested as per Onshore Order No. 2 to at least 0.22 psi/ft or 1500 psi, whichever is greater.

2,450' FSL 707' FEL Section 10 T-26-S, R-30-E

Proposed Wellbore Design A

API: 30-025-\*\*\*\*

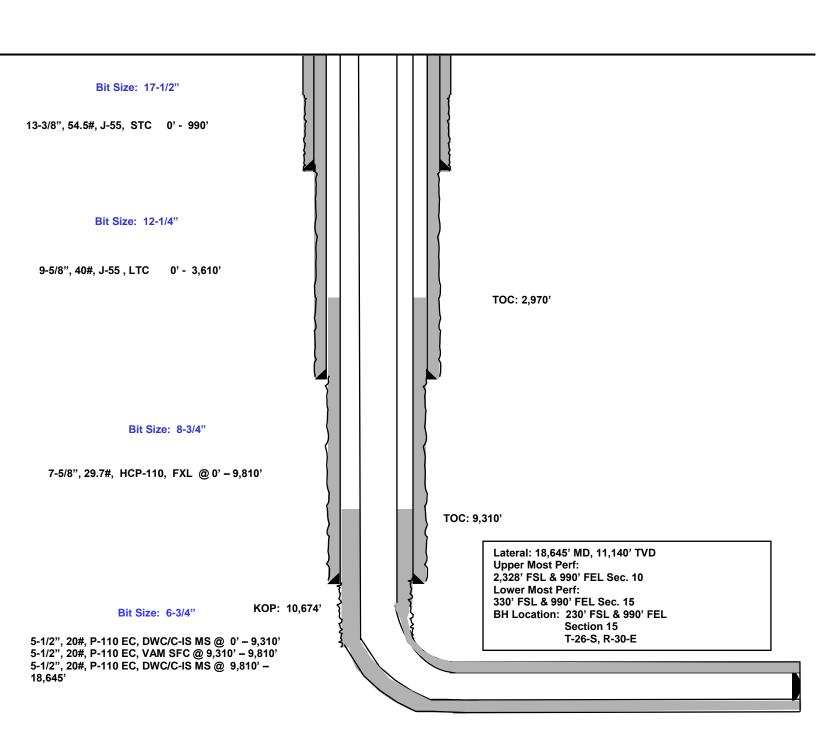
KB: 3,182' GL: 3,157'



2,450' FSL 707' FEL Section 10 T-26-S, R-30-E Proposed Wellbore Design B

API: 30-025-\*\*\*\*

KB: 3,182' GL: 3,157'



#### Design B

**Casing Program:** 

Hole Size	Interval	Csg OD	Weight	Grade	Conn	DF <sub>min</sub> Collapse	DF <sub>min</sub> Burst	DF <sub>min</sub> Tension
17.5"	0 – 990'	13.375"	54.5#	J-55	STC	1.125	1.25	1.60
12.25"	0 – 3,610'	9.625"	40#	J-55	LTC	1.125	1.25	1.60
8.75"	0-9,810'	7.625"	29.7#	HCP-110	FXL	1.125	1.25	1.60
6.75"	0' - 9,310'	5.5"	20#	P-110EC	DWC/C-IS MS	1.125	1.25	1.60
6.75"	9,310'-9,810'	5.5"	20#	P-110EC	VAM SFC	1.125	1.25	1.60
6.75"	9,810' – 18,645'	5.5"	20#	P-110EC	DWC/C-IS MS	1.125	1.25	1.60

**Cement Program:** 

Cement Pi	ugi aiii.			
	No.	Wt.	Yld	
Depth	Sacks	lb/gal	Ft <sup>3</sup> /sk	Slurry Description
990'	580	13.5	1.74	Lead: Class C + $4.0\%$ Bentonite Gel + $0.5\%$ CaCl <sub>2</sub> + $0.25$ lb/sk
13-3/8"				Cello-Flake (TOC @ Surface)
	180	14.8	1.35	Tail: Class C + 0.6% FL-62 + 0.25 lb/sk Cello-Flake + 0.2%
				Sodium Metasilicate (TOC @ 790')
3,610'	620	12.7	2.22	Lead: Class C + 10% NaCl + 6% Bentonite Gel + 3% MagOx
9-5/8"				(TOC @ Surface)
	280	14.8	1.32	Tail: Class C + 10% NaCl + 3% MagOx (TOC @ 2,776')
9,810'	240	10.8	3.67	Lead: Class C + 3% CaCl2 + 3% Microbond (TOC @ 2,970')
7-5/8"				
	100	14.8	2.38	Tail: Class H + 0.6% Halad-9 + 0.45% HR-601 + 3%
				Microbond (TOC @ 8,310')
18,645'	780	14.8	1.31	Class H + 0.4% Halad-344 + 0.35% HR-601 + 3% Microbond
5-1/2"				(TOC @ 9,310')

As a contingency, EOG requests to pump a two stage cement job on the 7-5/8" intermediate casing string with the first stage being pumped conventionally with the calculated top of cement at the Brushy Canyon (5,682') and the second stage performed as a bradenhead squeeze with planned cement from the Brushy Canyon to surface. If necessary, a top out consisting of 1,000 sacks of Class C cement + 3% Salt + 1% PreMag-M + 6% Bentonite Gel (2.30 yld, 12.91 ppg) will be executed.

#### **Mud Program**:

Depth	Type	Weight (ppg)	Viscosity	Water Loss
0 – 990'	Fresh - Gel	8.6-8.8	28-34	N/c
990' - 3,610'	Brine	10.0-10.2	28-34	N/c
3,610'-9,810'	Oil Base	8.7-9.4	58-68	N/c - 6
9,810'- 18,645'	Oil Base	10.0-14.0	58-68	3 - 6
Lateral				

# **EOG** Resources - Midland

Eddy County, NM (NAD 83 NME) Rosemary 10 Fed Com #723H

ОН

Plan: Plan #0.1

# **Standard Planning Report**

19 March, 2020

Project Eddy County, NM (NAD 83 NME)

Map System: US State Plane 1983 System Datum: Mean Sea Level

Geo Datum: North American Datum 1983

Mean Sea Level

New Mexico Eastern Zone

Map Zone:

Rosemary 10 Fed Com Site 384,678.00 usft Site Position: Northing: Latitude: 32° 3' 24.115 N 686,090.00 usft 103° 51' 57.911 W From: Мар Easting: Longitude: 0.25° **Position Uncertainty:** 0.0 usft Slot Radius: 13-3/16 " **Grid Convergence:** 

Well #723H +N/-S -3.0 usft Northing: 384,675.00 usft 32° 3' 24.040 N **Well Position** Latitude: 1,038.0 usft 687,128.00 usft 103° 51' 45.849 W +E/-W Easting: Longitude: **Position Uncertainty** 0.0 usft Wellhead Elevation: **Ground Level:** 3,157.0 usft

Wellbore ОН Magnetics **Model Name** Sample Date Declination Dip Angle Field Strength (°) (°) (nT) IGRF2015 3/19/2020 6.78 59.83 47,527.67641525

Plan #0.1 Design Audit Notes: 0.0 Version: Phase: PLAN Tie On Depth: +N/-S **Vertical Section:** Depth From (TVD) +E/-W Direction (usft) (usft) (usft) (°) 0.0 182.06 0.0 0.0

 Plan Survey Tool Program
 Date 3/19/2020

 Depth From (usft)
 Depth To (usft)
 Tool Name
 Remarks

 1
 0.0
 18,644.8
 Plan #0.1 (OH)
 EOG MWD+IFR1

 MWD + IFR1
 MWD + IFR1

Plan Sections										
Measured Depth (usft)	Inclination (°)	Azimuth (°)	Vertical Depth (usft)	+N/-S (usft)	+E/-W (usft)	Dogleg Rate (°/100usft)	Build Rate (°/100usft)	Turn Rate (°/100usft)	TFO (°)	Target
0.0	0.00	0.00	0.0	0.0	0.0	0.00	0.00	0.00	0.00	
1,000.0	0.00	0.00	1,000.0	0.0	0.0	0.00	0.00	0.00	0.00	
1,207.1	4.14	299.17	1,207.0	3.6	-6.5	2.00	2.00	0.00	299.17	
5,486.4	4.14	299.17	5,475.0	154.4	-276.5	0.00	0.00	0.00	0.00	
5,693.5	0.00	0.00	5,682.0	158.0	-283.0	2.00	-2.00	0.00	180.00	
10,674.0	0.00	0.00	10,662.5	158.0	-283.0	0.00	0.00	0.00	0.00	KOP( RM 10 FC #723
11,221.9	65.94	180.00	11,097.2	-124.0	-283.0	12.04	12.04	32.85	180.00	FTP( RM 10 FC #723
11,422.3	89.98	179.82	11,138.7	-318.5	-282.7	12.00	12.00	-0.09	-0.43	
16,214.8	89.98	179.82	11,140.0	-5,111.0	-268.0	0.00	0.00	0.00	0.00	FED PP( RM 10 FC #
18,644.8	90.02	180.32	11,140.0	-7,541.0	-271.0	0.02	0.00	0.02	86.30	PBHL( RM 10 FC #72

Measured   Depth   Inciliation   Azimuth   Depth   (v)   (	Planned Survey									
100	Depth			Depth			Section	Rate	Rate	Rate
100.0	` '			, ,	, ,	, ,	, ,	,	, ,	, ,
200.0   0.00										
300.0										
\$\begin{array}{cccccccccccccccccccccccccccccccccccc										
500.0			0.00	300.0		0.0	0.0	0.00		
600.0   0.00	400.0	0.00	0.00	400.0	0.0	0.0	0.0	0.00	0.00	0.00
600.0	500.0	0.00	0.00	500.0	0.0	0.0	0.0	0.00	0.00	0.00
700.0										
800.0										
1,000,0										
1,000.0										
1.100.0   2.00   2.9917   1.100.0   0.9   1.15   0.8   2.00   2.00   0.00   1.207.1   4.14   2.9917   1.297.0   3.6   -1.65   -3.4   2.00   0.00   0.00   1.300.0   4.14   2.9917   1.299.6   6.9   -1.24   -6.5   0.00   0.00   0.00   0.00   1.500.0   4.14   2.9917   1.499.1   1.400   -2.50   -1.31   0.00   0.00   0.00   0.00   1.500.0   4.14   2.9917   1.499.1   1.400   -2.50   -1.31   0.00   0.00   0.00   0.00   1.500.0   4.14   2.9917   1.698.5   21.0   -37.6   -1.96   0.00   0.00   0.00   0.00   1.500.0   4.14   2.9917   1.598.8   17.5   -3.13   -1.63   0.00   0.00   0.00   0.00   1.500.0   4.14   2.9917   1.598.8   3.20   -50.2   -26.2   0.00   0.00   0.00   0.00   1.500.0   4.14   2.9917   1.598.8   3.16   -56.5   -2.95   0.00   0.00   0.00   0.00   2.200.0   4.14   2.9917   2.997.5   35.1   -62.9   -32.8   0.00   0.00   0.00   0.00   2.200.0   4.14   2.9917   2.997.5   35.1   -62.9   -32.8   0.00   0.00   0.00   0.00   2.200.0   4.14   2.9917   2.297.0   42.1   -7.55   -3.94   0.00   0.00   0.00   0.00   2.200.0   4.14   2.9917   2.297.0   42.1   -7.55   -3.94   0.00   0.00   0.00   0.00   2.200.0   4.14   2.9917   2.298.6   4.92   -88.1   -46.0   0.00   0.00   0.00   0.00   2.200.0   4.14   2.9917   2.298.6   56.2   -100.7   -5.56   0.00   0.00   0.00   0.00   2.200.0   4.14   2.9917   2.298.6   56.2   -100.7   -5.56   0.00   0.00   0.00   0.00   2.200.0   4.14   2.9917   2.298.6   56.2   -100.7   -5.56   0.00   0.00   0.00   0.00   2.200.0   4.14   2.9917   2.298.6   56.2   -100.7   -5.56   0.00   0.00   0.00   0.00   2.200.0   4.14   2.9917   2.298.6   63.3   -113.3   -4.29   -4.24   0.00   0.00   0.00   0.00   2.200.0   4.14   2.9917   2.298.6   63.3   -113.6   -4.400   0.00   0										
1,207.1				,						
1,300										
1,400.0										
1,500										
1,600.0	1,400.0	4.14	299.17	1,399.3	10.4	-18.7	-9.8	0.00	0.00	0.00
1,600.0	1 500 0	4 14	299 17	1 499 1	14 0	-25.0	-13 1	0.00	0.00	0.00
1,700.0										
1,800.00										
1,900										
2000										
2,100.0										
2,200.0         4,14         2991.7         2,297.0         42.1         -75.5         -39.4         0.00         0.00         0.00           2,300.0         4,14         2991.7         2,298.6         45.7         -81.8         -42.7         0.00         0.00         0.00           2,500.0         4.14         2991.7         2,596.2         52.7         -84.4         -46.0         0.00         0.00         0.00           2,500.0         4.14         2991.7         2,596.2         52.7         -84.4         -40.3         0.00         0.00         0.00           2,700.0         4.14         2991.7         2,595.2         52.7         -94.4         -40.3         0.00         0.00         0.00           2,900.0         4.14         2991.7         2,995.7         59.7         -107.0         -55.9         0.00         0.00         0.00           3,000.0         4.14         2991.7         2,995.1         68.8         -119.6         62.2         0.00         0.00         0.00           3,000.0         4.14         2991.7         3,904.9         70.3         -125.9         -86.7         0.00         0.00         0.00           3,500.0         4.14										
2,300.0										
2,400.0         4.14         299.17         2,396.7         45.7         -81.8         -42.7         0.00         0.00         0.00           2,500.0         4.14         299.17         2,596.2         52.7         -94.4         -49.3         0.00         0.00         0.00           2,700.0         4.14         299.17         2,596.2         52.7         -94.4         -49.3         0.00         0.00         0.00           2,800.0         4.14         299.17         2,595.7         59.7         -107.0         -55.9         0.00         0.00         0.00           2,900.0         4.14         299.17         2,995.4         63.3         -113.3         59.2         0.00         0.00         0.00           3,000.0         4.14         299.17         2,995.1         66.8         -119.6         -62.4         0.00         0.00         0.00           3,000.0         4.14         299.17         3,094.9         70.3         -125.9         -65.7         0.00         0.00         0.00           3,000.0         4.14         299.17         3,394.6         73.8         -132.2         -69.0         0.00         0.00         0.00           3,500.0         4.										
2,500.0         4,14         299,17         2,496,4         49,2         -88,1         -46,0         0.00         0.00         0.00           2,600.0         4,14         299,17         2,596,2         52,7         -94,4         -49,3         0.00         0.00         0.00           2,700.0         4,14         299,17         2,695,9         56,2         -100,7         -52,6         0.00         0.00         0.00           2,900.0         4,14         299,17         2,995,4         63,3         -113,3         -59,2         0.00         0.00         0.00           3,000.0         4,14         299,17         3,994,9         70,3         -125,9         -85,7         0.00         0.00         0.00           3,200.0         4,14         299,17         3,994,9         70,3         -125,9         -85,7         0.00         0.00         0.00           3,200.0         4,14         299,17         3,994,1         80,9         -144,9         -75,6         0.00         0.00         0.00           3,500.0         4,14         299,17         3,493,8         84,4         -151,2         -78,9         0.00         0.00         0.00           3,500.0										
2,600.0         4,14         299.17         2,596.2         52.7         -94.4         -49.3         0,00         0,00         0,00           2,700.0         4,14         299.17         2,695.9         56.2         -107.0         -55.9         0,00         0,00         0,00         0,00           2,800.0         4,14         299.17         2,895.4         63.3         -13.3         -59.2         0,00         0,00         0,00           3,000.0         4,14         299.17         2,995.1         66.8         -119.6         -62.4         0,00         0,00         0,00           3,000.0         4,14         299.17         3,094.9         70.3         -125.9         -66.7         0,00         0,00         0,00           3,300.0         4,14         299.17         3,294.4         77.4         -138.5         -72.3         0,00         0,00         0,00           3,500.0         4,14         299.17         3,893.8         84.4         -151.2         -78.9         0,00         0,00         0,00           3,500.0         4,14         299.17         3,893.6         87.9         -157.5         -82.2         0,00         0,00         0,00           3,5	2,400.0	4.14	299.17	2,396.7	45.7	-81.8	-42.7	0.00	0.00	0.00
2,600.0         4,14         299.17         2,596.2         52.7         -94.4         -49.3         0,00         0,00         0,00           2,700.0         4,14         299.17         2,695.9         56.2         -107.0         -55.9         0,00         0,00         0,00         0,00           2,800.0         4,14         299.17         2,895.4         63.3         -13.3         -59.2         0,00         0,00         0,00           3,000.0         4,14         299.17         2,995.1         66.8         -119.6         -62.4         0,00         0,00         0,00           3,000.0         4,14         299.17         3,094.9         70.3         -125.9         -66.7         0,00         0,00         0,00           3,300.0         4,14         299.17         3,294.4         77.4         -138.5         -72.3         0,00         0,00         0,00           3,500.0         4,14         299.17         3,893.8         84.4         -151.2         -78.9         0,00         0,00         0,00           3,500.0         4,14         299.17         3,893.6         87.9         -157.5         -82.2         0,00         0,00         0,00           3,5	2 500 0	4 14	299 17	2 496 4	49.2	-88 1	-46.0	0.00	0.00	0.00
2,700.0         4,14         299,17         2,695,9         56,2         -100,7         -52,6         0,00         0,00         0,00           2,800.0         4,14         299,17         2,795,7         59,7         -107,0         55,9         0,00         0,00         0,00           3,000.0         4,14         299,17         2,995,1         66,8         -119,6         -62,4         0,00         0,00         0,00           3,100.0         4,14         299,17         3,094,9         70.3         -125,9         -65,7         0,00         0,00         0,00           3,200.0         4,14         299,17         3,194,6         73,8         -132,2         -69,0         0,00         0,00         0,00           3,500.0         4,14         299,17         3,394,1         80,9         -144,9         -75,6         0,00         0,00         0,00           3,500.0         4,14         299,17         3,593,6         87,9         -157,5         -82,2         0,00         0,00         0,00           3,500.0         4,14         299,17         3,693,3         91,4         -163,8         -85,5         0,00         0,00         0,00           3,800.0 <td< td=""><td></td><td></td><td></td><td></td><td></td><td></td><td></td><td></td><td></td><td></td></td<>										
2,800.0         4.14         299.17         2,795.7         59.7         -107.0         -55.9         0.00         0.00         0.00           2,800.0         4.14         299.17         2,895.1         63.3         -113.3         -59.2         0.00         0.00         0.00           3,100.0         4.14         299.17         3,094.9         70.3         -125.9         -65.7         0.00         0.00         0.00           3,200.0         4.14         299.17         3,094.9         70.3         -125.9         -65.7         0.00         0.00         0.00           3,300.0         4.14         299.17         3,294.4         77.4         -138.5         -72.3         0.00         0.00         0.00           3,500.0         4.14         299.17         3,593.6         87.9         -144.9         -75.6         0.00         0.00         0.00           3,500.0         4.14         299.17         3,593.6         87.9         -157.5         -82.2         0.00         0.00         0.00           3,500.0         4.14         299.17         3,593.6         87.9         -157.5         -82.2         0.00         0.00         0.00           3,500.0 <t< td=""><td></td><td></td><td></td><td></td><td></td><td></td><td></td><td></td><td></td><td></td></t<>										
2,900.0         4,14         299.17         2,895.4         63.3         -113.3         -59.2         0.00         0.00         0.00           3,000.0         4,14         299.17         2,995.1         66.8         -119.6         -62.4         0.00         0.00         0.00         0.00           3,200.0         4,14         299.17         3,194.6         73.8         -132.2         -69.0         0.00         0.00         0.00           3,400.0         4,14         299.17         3,294.4         77.4         -138.5         -72.3         0.00         0.00         0.00           3,500.0         4,14         299.17         3,493.8         84.4         -151.2         -76.6         0.00         0.00         0.00           3,600.0         4,14         299.17         3,493.8         84.4         -151.2         -78.9         0.00										
3,000.0										
3,100.0										
3,200.0 4,14 299,17 3,194,6 73,8 -132,2 -69,0 0,00 0,00 0,00 0,00 3,300.0 4,14 299,17 3,294,4 77,4 -138,5 -72,3 0,00 0,00 0,00 0,00 3,400.0 4,14 299,17 3,394,1 80,9 -144,9 -75,6 0,00 0,00 0,00 0,00 3,500.0 4,14 299,17 3,593,6 87,9 -157,5 82,2 0,00 0,00 0,00 0,00 3,500.0 4,14 299,17 3,593,6 87,9 -157,5 82,2 0,00 0,00 0,00 0,00 3,500.0 4,14 299,17 3,693,3 91,4 -163,8 85,5 0,00 0,00 0,00 0,00 3,500.0 4,14 299,17 3,793,0 95,0 -170,1 88,8 0,00 0,00 0,00 0,00 3,500.0 4,14 299,17 3,793,0 95,0 -170,1 88,8 0,00 0,00 0,00 0,00 4,10 299,17 4,991,7 4,992,3 105,5 -159,0 -98,7 0,00 0,00 0,00 0,00 4,10 299,17 4,992,3 105,5 -159,0 -98,7 0,00 0,00 0,00 0,00 4,10 299,17 4,992,3 105,5 -159,0 -98,7 0,00 0,00 0,00 0,00 4,400.0 4,14 299,17 4,291,7 112,6 201,6 -105,3 0,00 0,00 0,00 0,00 4,400.0 4,14 299,17 4,391,5 116,1 -207,9 -108,5 0,00 0,00 0,00 0,00 4,400.0 4,14 299,17 4,491,2 119,6 -214,2 -111,8 0,00 0,00 0,00 0,00 4,600.0 4,14 299,17 4,491,2 119,6 -214,2 -111,8 0,00 0,00 0,00 0,00 4,600.0 4,14 299,17 4,591,0 123,1 -220,6 -115,1 0,00 0,00 0,00 0,00 4,600.0 4,14 299,17 4,591,0 123,1 -220,6 -115,1 0,00 0,00 0,00 0,00 4,600.0 4,14 299,17 4,591,0 123,1 -220,6 -115,1 0,00 0,00 0,00 0,00 4,600.0 4,14 299,17 4,591,0 123,1 -220,6 -115,1 0,00 0,00 0,00 0,00 4,600.0 4,14 299,17 4,591,0 123,1 -220,6 -115,1 0,00 0,00 0,00 0,00 4,600.0 4,14 299,17 4,591,0 123,1 -220,6 -115,1 0,00 0,00 0,00 0,00 4,600.0 4,14 299,17 4,591,0 133,7 -239,5 -125,0 0,00 0,00 0,00 0,00 5,200.0 4,14 299,17 5,588,5 158,0 -283,0 -147,7 0,00 0,00 0,00 0,00 5,200.0 4,14 299,17 5,588,5 158,0 -283,0 -147,7 0,00 0,00 0,00 0,00 5,688,5 158,0 -283,0 -147,7 0,00 0,00 0,00 0,00 5,688,5 158,0 -283,0 -147,7 0,00 0,00 0,00 0,00 6,000 0,00 0,00										
3,300.0 4.14 299.17 3,294.4 77.4 1.138.5 -7.2.3 0.00 0.00 0.00 0.00 3,400.0 4.14 299.17 3,394.1 80.9 -144.9 -75.6 0.00 0.00 0.00 0.00 3,500.0 4.14 299.17 3,593.6 87.9 1.67.5 42.2 0.00 0.00 0.00 0.00 3,700.0 4.14 299.17 3,593.6 87.9 1.67.5 42.2 0.00 0.00 0.00 0.00 3,700.0 4.14 299.17 3,693.3 91.4 1.63.8 -85.5 0.00 0.00 0.00 0.00 3,500.0 4.14 299.17 3,693.3 91.4 1.63.8 -85.5 0.00 0.00 0.00 0.00 3,900.0 4.14 299.17 3,892.8 98.5 1.76.4 -92.1 0.00 0.00 0.00 0.00 4,000 4.14 299.17 3,892.5 102.0 1.82.7 -95.4 0.00 0.00 0.00 0.00 4,100.0 4.14 299.17 4,092.3 105.5 1.89.0 -98.7 0.00 0.00 0.00 0.00 4,200.0 4.14 299.17 4,192.0 109.0 1.95.3 1.02.0 0.00 0.00 0.00 4,200.0 4.14 299.17 4,192.0 109.0 1.95.3 1.02.0 0.00 0.00 0.00 4,400.0 4.14 299.17 4,391.5 116.1 -207.9 1.08.5 0.00 0.00 0.00 0.00 4,400.0 4.14 299.17 4,491.2 119.6 2214.2 1118.8 0.00 0.00 0.00 0.00 4,600.0 4.14 299.17 4,691.0 123.1 220.6 115.1 0.00 0.00 0.00 0.00 4,600.0 4.14 299.17 4,691.0 123.1 220.6 115.1 0.00 0.00 0.00 0.00 4,600.0 4.14 299.17 4,691.0 123.1 220.6 115.1 0.00 0.00 0.00 0.00 4,800.0 4.14 299.17 4,690.7 126.7 -226.9 118.4 0.00 0.00 0.00 0.00 4,800.0 4.14 299.17 4,690.7 126.7 -226.9 118.4 0.00 0.00 0.00 0.00 4,800.0 4.14 299.17 4,980.9 137.2 -245.8 115.1 0.00 0.00 0.00 0.00 0.00 5,000 4.14 299.17 4,890.2 133.7 -236.5 0.15.1 0.00 0.00 0.00 0.00 5,000 4.14 299.17 5,888.9 137.2 -245.8 128.3 0.00 0.00 0.00 0.00 5,400.0 4.14 299.17 5,888.9 137.2 -245.8 128.3 0.00 0.00 0.00 0.00 5,400.0 4.14 299.17 5,888.9 137.2 -245.8 128.3 0.00 0.00 0.00 0.00 5,400.0 4.14 299.17 5,888.9 137.2 -245.8 128.3 0.00 0.00 0.00 0.00 5,400.0 4.14 299.17 5,488.6 154.8 2.77.3 144.8 2.00 -2.00 0.00 0.00 5,683.5 158.0 283.0 147.7 0.00 0.00 0.00 0.00 5,683.5 158.0 283.0 147.7 0.00 0.00 0.00 0.00 5,683.5 158.0 283.0 147.7 0.00 0.00 0.00 0.00 6,000 0.00 0.00 0.0										
3,400.0 4.14 299.17 3,394.1 80.9 -144.9 -75.6 0.00 0.00 0.00 0.00 3,500.0 4.14 299.17 3,493.8 84.4 -151.2 -78.9 0.00 0.00 0.00 0.00 3,600.0 4.14 299.17 3,693.3 91.4 -163.8 -85.5 0.00 0.00 0.00 0.00 3,800.0 4.14 299.17 3,693.3 91.4 -163.8 -85.5 0.00 0.00 0.00 0.00 3,800.0 4.14 299.17 3,892.8 98.5 -176.4 -82.1 0.00 0.00 0.00 0.00 4,10 0.00 4.14 299.17 3,892.8 98.5 -176.4 -82.1 0.00 0.00 0.00 0.00 4,100.0 4.14 299.17 4,092.3 105.5 -189.0 -98.7 0.00 0.00 0.00 0.00 4,100.0 4.14 299.17 4,092.3 105.5 -189.0 -98.7 0.00 0.00 0.00 0.00 4,200.0 4.14 299.17 4,192.0 109.0 -195.3 -102.0 0.00 0.00 0.00 0.00 4,300.0 4.14 299.17 4,291.7 112.6 -201.6 -105.3 0.00 0.00 0.00 0.00 4,400.0 4.14 299.17 4,291.7 112.6 -201.6 -105.3 0.00 0.00 0.00 0.00 4,500.0 4.14 299.17 4,291.7 112.6 -201.6 -105.3 0.00 0.00 0.00 0.00 4,600.0 4.14 299.17 4,591.0 123.1 -220.6 -115.1 0.00 0.00 0.00 0.00 4,600.0 4.14 299.17 4,591.0 123.1 -220.6 -115.1 0.00 0.00 0.00 0.00 4,800.0 4.14 299.17 4,591.0 123.1 -220.6 -115.1 0.00 0.00 0.00 0.00 4,900.0 4.14 299.17 4,590.0 123.1 -220.6 -115.1 0.00 0.00 0.00 0.00 4,900.0 4.14 299.17 4,590.1 123.1 -220.6 -115.1 0.00 0.00 0.00 0.00 4,900.0 4.14 299.17 4,590.1 123.1 -220.6 -115.1 0.00 0.00 0.00 0.00 4,900.0 4.14 299.17 4,590.1 123.1 -220.6 -115.1 0.00 0.00 0.00 0.00 0.00 4,900.0 4.14 299.17 4,590.4 130.2 -233.2 -121.7 0.00 0.00 0.00 0.00 5,000 4,900.0 4.14 299.17 5,888.9 137.2 -245.8 -128.3 0.00 0.00 0.00 0.00 5,000 4.14 299.17 5,888.9 137.2 -245.8 -128.3 0.00 0.00 0.00 0.00 5,200.0 4.14 299.17 5,888.9 157.3 -271.0 -141.5 0.00 0.00 0.00 5,888.5 158.0 -283.0 -147.7 0.00 0.00 0.00 0.00 5,888.5 158.0 -283.0 -147.7 0.00 0.00 0.00 0.00 5,900.0 0.00 5,888.5 158.0 -283.0 -147.7 0.00 0.00 0.00 0.00 6,000 0.00 6,000 0.00 0.										
3,500.0										
3,600.0	3,400.0	4.14	299.17	3,394.1	80.9	-144.9	-75.6	0.00	0.00	0.00
3,700.0	3,500.0	4.14	299.17	3,493.8	84.4	-151.2	-78.9	0.00	0.00	0.00
3,800.0         4,14         299.17         3,793.0         95.0         -170.1         -88.8         0.00         0.00         0.00           3,900.0         4,14         299.17         3,892.8         98.5         -176.4         -92.1         0.00         0.00         0.00           4,000.0         4.14         299.17         4,992.3         105.5         -189.0         -98.7         0.00         0.00         0.00           4,200.0         4.14         299.17         4,992.0         109.0         -195.3         -102.0         0.00         0.00         0.00           4,300.0         4.14         299.17         4,291.7         112.6         -201.6         -105.3         0.00         0.00         0.00           4,400.0         4.14         299.17         4,391.5         116.1         -207.9         -108.5         0.00         0.00         0.00           4,500.0         4.14         299.17         4,491.2         119.6         -214.2         -111.8         0.00         0.00         0.00           4,500.0         4.14         299.17         4,691.2         119.6         -214.2         -111.8         0.00         0.00         0.00           4,800.0	3,600.0	4.14	299.17	3,593.6	87.9	-157.5	-82.2	0.00	0.00	0.00
3,800.0			299.17							
3,900.0         4.14         299.17         3,892.8         98.5         -176.4         -92.1         0.00         0.00         0.00           4,000.0         4.14         299.17         3,992.5         102.0         -182.7         -95.4         0.00         0.00         0.00           4,200.0         4.14         299.17         4,192.0         109.0         -195.3         -102.0         0.00         0.00         0.00           4,300.0         4.14         299.17         4,291.7         112.6         -201.6         -105.3         0.00         0.00         0.00           4,400.0         4.14         299.17         4,391.5         116.1         -207.9         -108.5         0.00         0.00         0.00           4,500.0         4.14         299.17         4,491.2         119.6         -214.2         -111.8         0.00         0.00         0.00           4,500.0         4.14         299.17         4,591.0         123.1         -220.6         -115.1         0.00         0.00         0.00           4,700.0         4.14         299.17         4,690.7         126.7         -226.9         -18.4         0.00         0.00         0.00           4,800.0 <td></td> <td>4.14</td> <td></td> <td></td> <td></td> <td></td> <td></td> <td>0.00</td> <td></td> <td></td>		4.14						0.00		
4,000.0         4.14         299.17         3,992.5         102.0         -182.7         -95.4         0.00         0.00         0.00           4,100.0         4.14         299.17         4,092.3         105.5         -189.0         -98.7         0.00         0.00         0.00           4,200.0         4.14         299.17         4,192.0         109.0         -195.3         -102.0         0.00         0.00         0.00           4,300.0         4.14         299.17         4,291.7         112.6         -201.6         -105.3         0.00         0.00         0.00           4,400.0         4.14         299.17         4,391.5         116.1         -207.9         -108.5         0.00         0.00         0.00           4,500.0         4.14         299.17         4,591.0         123.1         -220.6         -115.1         0.00         0.00         0.00           4,600.0         4.14         299.17         4,591.0         123.1         -226.9         -118.4         0.00         0.00         0.00           4,700.0         4.14         299.17         4,690.7         126.7         -226.9         -118.4         0.00         0.00         0.00           4,800.0 </td <td></td>										
4,100.0       4.14       299.17       4,092.3       105.5       -189.0       -98.7       0.00       0.00       0.00         4,200.0       4.14       299.17       4,192.0       109.0       -195.3       -102.0       0.00       0.00       0.00         4,300.0       4.14       299.17       4,291.7       112.6       -201.6       -105.3       0.00       0.00       0.00         4,400.0       4.14       299.17       4,391.5       116.1       -207.9       -108.5       0.00       0.00       0.00         4,500.0       4.14       299.17       4,491.2       119.6       -214.2       -111.8       0.00       0.00       0.00         4,600.0       4.14       299.17       4,591.0       123.1       -220.6       -115.1       0.00       0.00       0.00         4,800.0       4.14       299.17       4,790.4       130.2       -233.2       -121.7       0.00       0.00       0.00         4,900.0       4.14       299.17       4,890.2       133.7       -239.5       -125.0       0.00       0.00       0.00         5,000.0       4.14       299.17       5,089.6       140.7       -245.8       -128.3       0.00 <td></td>										
4,200.0       4.14       299.17       4,192.0       109.0       -195.3       -102.0       0.00       0.00       0.00         4,300.0       4.14       299.17       4,291.7       112.6       -201.6       -105.3       0.00       0.00       0.00         4,400.0       4.14       299.17       4,391.5       116.1       -207.9       -108.5       0.00       0.00       0.00         4,500.0       4.14       299.17       4,491.2       119.6       -214.2       -111.8       0.00       0.00       0.00         4,600.0       4.14       299.17       4,591.0       123.1       -220.6       -115.1       0.00       0.00       0.00         4,700.0       4.14       299.17       4,690.7       126.7       -226.9       -118.4       0.00       0.00       0.00         4,800.0       4.14       299.17       4,690.7       126.7       -226.9       -118.4       0.00       0.00       0.00         4,900.0       4.14       299.17       4,890.2       133.7       -233.2       -121.7       0.00       0.00       0.00         5,000.0       4.14       299.17       5,089.6       140.7       -252.1       -131.6       0.00 </td <td></td>										
4,300.0       4.14       299.17       4,291.7       112.6       -201.6       -105.3       0.00       0.00       0.00         4,400.0       4.14       299.17       4,391.5       116.1       -207.9       -108.5       0.00       0.00       0.00         4,500.0       4.14       299.17       4,491.2       119.6       -214.2       -111.8       0.00       0.00       0.00         4,600.0       4.14       299.17       4,691.0       123.1       -220.6       -115.1       0.00       0.00       0.00         4,700.0       4.14       299.17       4,690.7       126.7       -226.9       -118.4       0.00       0.00       0.00         4,800.0       4.14       299.17       4,690.2       133.7       -239.5       -125.0       0.00       0.00       0.00         4,900.0       4.14       299.17       4,989.2       133.7       -239.5       -125.0       0.00       0.00       0.00         5,000.0       4.14       299.17       5,089.6       140.7       -252.1       -131.6       0.00       0.00       0.00         5,200.0       4.14       299.17       5,189.4       144.3       -258.4       -134.9       0.00 </td <td></td>										
4,400.0       4.14       299.17       4,391.5       116.1       -207.9       -108.5       0.00       0.00       0.00         4,500.0       4.14       299.17       4,491.2       119.6       -214.2       -111.8       0.00       0.00       0.00         4,600.0       4.14       299.17       4,591.0       123.1       -220.6       -118.1       0.00       0.00       0.00         4,700.0       4.14       299.17       4,690.7       126.7       -226.9       -118.4       0.00       0.00       0.00         4,800.0       4.14       299.17       4,790.4       130.2       -233.2       -121.7       0.00       0.00       0.00         4,900.0       4.14       299.17       4,890.2       133.7       -239.5       -125.0       0.00       0.00       0.00         5,000.0       4.14       299.17       5,089.6       140.7       -252.1       -131.6       0.00       0.00       0.00         5,200.0       4.14       299.17       5,189.4       144.3       -258.4       -134.9       0.00       0.00       0.00         5,300.0       4.14       299.17       5,289.1       147.8       -264.7       -138.2       0.00 </td <td></td>										
4,500.0       4.14       299.17       4,491.2       119.6       -214.2       -111.8       0.00       0.00       0.00         4,600.0       4.14       299.17       4,591.0       123.1       -220.6       -115.1       0.00       0.00       0.00         4,700.0       4.14       299.17       4,690.7       126.7       -226.9       -118.4       0.00       0.00       0.00         4,800.0       4.14       299.17       4,790.4       130.2       -233.2       -121.7       0.00       0.00       0.00         4,900.0       4.14       299.17       4,790.4       130.2       -233.2       -125.0       0.00       0.00       0.00         5,000.0       4.14       299.17       4,989.9       137.2       -245.8       -128.3       0.00       0.00       0.00         5,000.0       4.14       299.17       5,089.6       140.7       -252.1       -131.6       0.00       0.00       0.00         5,200.0       4.14       299.17       5,189.4       144.3       -258.4       -134.9       0.00       0.00       0.00         5,300.0       4.14       299.17       5,388.9       151.3       -271.0       -141.5       0.00 </td <td></td>										
4,600.0       4.14       299.17       4,591.0       123.1       -220.6       -115.1       0.00       0.00       0.00         4,700.0       4.14       299.17       4,690.7       126.7       -226.9       -118.4       0.00       0.00       0.00         4,800.0       4.14       299.17       4,790.4       130.2       -233.2       -121.7       0.00       0.00       0.00         4,900.0       4.14       299.17       4,890.2       133.7       -239.5       -125.0       0.00       0.00       0.00         5,000.0       4.14       299.17       5,089.6       140.7       -252.1       -131.6       0.00       0.00       0.00         5,200.0       4.14       299.17       5,089.6       140.7       -252.1       -131.6       0.00       0.00       0.00         5,200.0       4.14       299.17       5,189.4       144.3       -258.4       -134.9       0.00       0.00       0.00         5,300.0       4.14       299.17       5,289.1       147.8       -264.7       -138.2       0.00       0.00       0.00         5,486.4       4.14       299.17       5,475.0       154.4       -276.5       -144.3       0.00 </td <td></td>										
4,700.0       4.14       299.17       4,690.7       126.7       -226.9       -118.4       0.00       0.00       0.00         4,800.0       4.14       299.17       4,790.4       130.2       -233.2       -121.7       0.00       0.00       0.00         4,900.0       4.14       299.17       4,890.2       133.7       -239.5       -125.0       0.00       0.00       0.00         5,000.0       4.14       299.17       4,989.9       137.2       -245.8       -128.3       0.00       0.00       0.00         5,100.0       4.14       299.17       5,089.6       140.7       -252.1       -131.6       0.00       0.00       0.00         5,200.0       4.14       299.17       5,189.4       144.3       -258.4       -134.9       0.00       0.00       0.00         5,300.0       4.14       299.17       5,288.1       147.8       -264.7       -138.2       0.00       0.00       0.00         5,486.4       4.14       299.17       5,488.6       154.4       -276.5       -144.3       0.00       0.00       0.00         5,500.0       3.87       299.17       5,488.6       154.8       -277.3       -144.8       2.00 </td <td></td>										
4,800.0       4.14       299.17       4,790.4       130.2       -233.2       -121.7       0.00       0.00       0.00         4,900.0       4.14       299.17       4,890.2       133.7       -239.5       -125.0       0.00       0.00       0.00         5,000.0       4.14       299.17       4,989.9       137.2       -245.8       -128.3       0.00       0.00       0.00         5,100.0       4.14       299.17       5,089.6       140.7       -252.1       -131.6       0.00       0.00       0.00         5,200.0       4.14       299.17       5,189.4       144.3       -258.4       -134.9       0.00       0.00       0.00         5,300.0       4.14       299.17       5,289.1       147.8       -264.7       -138.2       0.00       0.00       0.00         5,400.0       4.14       299.17       5,388.9       151.3       -271.0       -141.5       0.00       0.00       0.00         5,486.4       4.14       299.17       5,488.6       154.8       -277.3       -144.8       2.00       -2.00       0.00         5,600.0       1.87       299.17       5,588.5       157.3       -281.7       -147.0       2.00<			299.17		123.1			0.00		
4,900.0       4.14       299.17       4,890.2       133.7       -239.5       -125.0       0.00       0.00       0.00         5,000.0       4.14       299.17       4,989.9       137.2       -245.8       -128.3       0.00       0.00       0.00         5,100.0       4.14       299.17       5,089.6       140.7       -252.1       -131.6       0.00       0.00       0.00         5,200.0       4.14       299.17       5,189.4       144.3       -258.4       -134.9       0.00       0.00       0.00         5,300.0       4.14       299.17       5,289.1       147.8       -264.7       -138.2       0.00       0.00       0.00         5,400.0       4.14       299.17       5,388.9       151.3       -271.0       -141.5       0.00       0.00       0.00         5,500.0       3.87       299.17       5,488.6       154.4       -276.5       -144.3       0.00       0.00       0.00         5,600.0       1.87       299.17       5,588.5       157.3       -281.7       -147.0       2.00       -2.00       0.00         5,693.5       0.00       0.00       5,682.0       158.0       -283.0       -147.7       0.00 <td>4,700.0</td> <td>4.14</td> <td></td> <td>4,690.7</td> <td>126.7</td> <td></td> <td>-118.4</td> <td>0.00</td> <td>0.00</td> <td>0.00</td>	4,700.0	4.14		4,690.7	126.7		-118.4	0.00	0.00	0.00
4,900.0       4.14       299.17       4,890.2       133.7       -239.5       -125.0       0.00       0.00       0.00         5,000.0       4.14       299.17       4,989.9       137.2       -245.8       -128.3       0.00       0.00       0.00         5,100.0       4.14       299.17       5,089.6       140.7       -252.1       -131.6       0.00       0.00       0.00         5,200.0       4.14       299.17       5,189.4       144.3       -258.4       -134.9       0.00       0.00       0.00         5,300.0       4.14       299.17       5,289.1       147.8       -264.7       -138.2       0.00       0.00       0.00         5,400.0       4.14       299.17       5,388.9       151.3       -271.0       -141.5       0.00       0.00       0.00         5,486.4       4.14       299.17       5,488.6       154.4       -276.5       -144.3       0.00       0.00       0.00         5,600.0       3.87       299.17       5,488.6       154.8       -277.3       -144.8       2.00       -2.00       0.00         5,693.5       0.00       0.00       5,682.0       158.0       -283.0       -147.7       2.00 <td></td> <td>4.14</td> <td>299.17</td> <td>4,790.4</td> <td>130.2</td> <td></td> <td></td> <td>0.00</td> <td>0.00</td> <td>0.00</td>		4.14	299.17	4,790.4	130.2			0.00	0.00	0.00
5,100.0         4.14         299.17         5,089.6         140.7         -252.1         -131.6         0.00         0.00         0.00           5,200.0         4.14         299.17         5,189.4         144.3         -258.4         -134.9         0.00         0.00         0.00           5,300.0         4.14         299.17         5,289.1         147.8         -264.7         -138.2         0.00         0.00         0.00           5,400.0         4.14         299.17         5,388.9         151.3         -271.0         -141.5         0.00         0.00         0.00           5,486.4         4.14         299.17         5,475.0         154.4         -276.5         -144.3         0.00         0.00         0.00           5,500.0         3.87         299.17         5,488.6         154.8         -277.3         -144.8         2.00         -2.00         0.00           5,600.0         1.87         299.17         5,588.5         157.3         -281.7         -147.0         2.00         -2.00         0.00           5,693.5         0.00         0.00         5,682.0         158.0         -283.0         -147.7         2.00         -2.00         0.00           5,700.	4,900.0	4.14	299.17	4,890.2		-239.5	-125.0	0.00	0.00	0.00
5,100.0         4.14         299.17         5,089.6         140.7         -252.1         -131.6         0.00         0.00         0.00           5,200.0         4.14         299.17         5,189.4         144.3         -258.4         -134.9         0.00         0.00         0.00           5,300.0         4.14         299.17         5,289.1         147.8         -264.7         -138.2         0.00         0.00         0.00           5,400.0         4.14         299.17         5,388.9         151.3         -271.0         -141.5         0.00         0.00         0.00           5,486.4         4.14         299.17         5,475.0         154.4         -276.5         -144.3         0.00         0.00         0.00           5,500.0         3.87         299.17         5,488.6         154.8         -277.3         -144.8         2.00         -2.00         0.00           5,600.0         1.87         299.17         5,588.5         157.3         -281.7         -147.0         2.00         -2.00         0.00           5,693.5         0.00         0.00         5,682.0         158.0         -283.0         -147.7         2.00         -2.00         0.00           5,700.		111	200 17	4 080 U	137 2			0.00	0.00	0.00
5,200.0         4.14         299.17         5,189.4         144.3         -258.4         -134.9         0.00         0.00         0.00           5,300.0         4.14         299.17         5,289.1         147.8         -264.7         -138.2         0.00         0.00         0.00           5,400.0         4.14         299.17         5,388.9         151.3         -271.0         -141.5         0.00         0.00         0.00           5,486.4         4.14         299.17         5,475.0         154.4         -276.5         -144.3         0.00         0.00         0.00           5,500.0         3.87         299.17         5,488.6         154.8         -277.3         -144.8         2.00         -2.00         0.00           5,600.0         1.87         299.17         5,588.5         157.3         -281.7         -147.0         2.00         -2.00         0.00           5,693.5         0.00         0.00         5,682.0         158.0         -283.0         -147.7         2.00         -2.00         0.00           5,700.0         0.00         0.00         5,688.5         158.0         -283.0         -147.7         0.00         0.00         0.00           5,900.0<										
5,300.0         4.14         299.17         5,289.1         147.8         -264.7         -138.2         0.00         0.00         0.00           5,400.0         4.14         299.17         5,388.9         151.3         -271.0         -141.5         0.00         0.00         0.00           5,486.4         4.14         299.17         5,475.0         154.4         -276.5         -144.3         0.00         0.00         0.00           5,500.0         3.87         299.17         5,488.6         154.8         -277.3         -144.8         2.00         -2.00         0.00           5,600.0         1.87         299.17         5,588.5         157.3         -281.7         -147.0         2.00         -2.00         0.00           5,693.5         0.00         0.00         5,682.0         158.0         -283.0         -147.7         2.00         -2.00         0.00           5,700.0         0.00         0.00         5,688.5         158.0         -283.0         -147.7         0.00         0.00         0.00           5,800.0         0.00         0.00         5,788.5         158.0         -283.0         -147.7         0.00         0.00         0.00           5,900.0 <td></td>										
5,400.0         4.14         299.17         5,388.9         151.3         -271.0         -141.5         0.00         0.00         0.00           5,486.4         4.14         299.17         5,475.0         154.4         -276.5         -144.3         0.00         0.00         0.00           5,500.0         3.87         299.17         5,488.6         154.8         -277.3         -144.8         2.00         -2.00         0.00           5,600.0         1.87         299.17         5,588.5         157.3         -281.7         -147.0         2.00         -2.00         0.00           5,693.5         0.00         0.00         5,682.0         158.0         -283.0         -147.7         2.00         -2.00         0.00           5,700.0         0.00         0.00         5,688.5         158.0         -283.0         -147.7         0.00         0.00         0.00           5,800.0         0.00         0.00         5,788.5         158.0         -283.0         -147.7         0.00         0.00         0.00           5,900.0         0.00         0.00         5,888.5         158.0         -283.0         -147.7         0.00         0.00         0.00           6,000.0				,						
$\begin{array}{cccccccccccccccccccccccccccccccccccc$										
5,500.0       3.87       299.17       5,488.6       154.8       -277.3       -144.8       2.00       -2.00       0.00         5,600.0       1.87       299.17       5,588.5       157.3       -281.7       -147.0       2.00       -2.00       0.00         5,693.5       0.00       0.00       5,682.0       158.0       -283.0       -147.7       2.00       -2.00       0.00         5,700.0       0.00       0.00       5,688.5       158.0       -283.0       -147.7       0.00       0.00       0.00         5,800.0       0.00       0.00       5,788.5       158.0       -283.0       -147.7       0.00       0.00       0.00         5,900.0       0.00       0.00       5,888.5       158.0       -283.0       -147.7       0.00       0.00       0.00         6,000.0       0.00       0.00       5,988.5       158.0       -283.0       -147.7       0.00       0.00       0.00         6,100.0       0.00       0.00       6,088.5       158.0       -283.0       -147.7       0.00       0.00       0.00         6,200.0       0.00       0.00       6,188.5       158.0       -283.0       -147.7       0.00       <										
5,600.0       1.87       299.17       5,588.5       157.3       -281.7       -147.0       2.00       -2.00       0.00         5,693.5       0.00       0.00       5,682.0       158.0       -283.0       -147.7       2.00       -2.00       0.00         5,700.0       0.00       0.00       5,688.5       158.0       -283.0       -147.7       0.00       0.00       0.00         5,800.0       0.00       0.00       5,788.5       158.0       -283.0       -147.7       0.00       0.00       0.00         5,900.0       0.00       0.00       5,888.5       158.0       -283.0       -147.7       0.00       0.00       0.00         6,000.0       0.00       0.00       5,988.5       158.0       -283.0       -147.7       0.00       0.00       0.00         6,100.0       0.00       0.00       6,088.5       158.0       -283.0       -147.7       0.00       0.00       0.00         6,200.0       0.00       0.00       6,188.5       158.0       -283.0       -147.7       0.00       0.00       0.00										
5,693.5         0.00         0.00         5,682.0         158.0         -283.0         -147.7         2.00         -2.00         0.00           5,700.0         0.00         0.00         5,688.5         158.0         -283.0         -147.7         0.00         0.00         0.00           5,800.0         0.00         0.00         5,788.5         158.0         -283.0         -147.7         0.00         0.00         0.00           5,900.0         0.00         0.00         5,888.5         158.0         -283.0         -147.7         0.00         0.00         0.00           6,000.0         0.00         0.00         5,988.5         158.0         -283.0         -147.7         0.00         0.00         0.00           6,100.0         0.00         0.00         6,088.5         158.0         -283.0         -147.7         0.00         0.00         0.00           6,200.0         0.00         0.00         6,188.5         158.0         -283.0         -147.7         0.00         0.00         0.00										
5,700.0       0.00       0.00       5,688.5       158.0       -283.0       -147.7       0.00       0.00       0.00         5,800.0       0.00       0.00       5,788.5       158.0       -283.0       -147.7       0.00       0.00       0.00         5,900.0       0.00       0.00       5,888.5       158.0       -283.0       -147.7       0.00       0.00       0.00         6,000.0       0.00       0.00       5,988.5       158.0       -283.0       -147.7       0.00       0.00       0.00         6,100.0       0.00       0.00       6,088.5       158.0       -283.0       -147.7       0.00       0.00       0.00         6,200.0       0.00       0.00       6,188.5       158.0       -283.0       -147.7       0.00       0.00       0.00										
5,700.0       0.00       0.00       5,688.5       158.0       -283.0       -147.7       0.00       0.00       0.00         5,800.0       0.00       0.00       5,788.5       158.0       -283.0       -147.7       0.00       0.00       0.00         5,900.0       0.00       0.00       5,888.5       158.0       -283.0       -147.7       0.00       0.00       0.00         6,000.0       0.00       0.00       5,988.5       158.0       -283.0       -147.7       0.00       0.00       0.00         6,100.0       0.00       0.00       6,088.5       158.0       -283.0       -147.7       0.00       0.00       0.00         6,200.0       0.00       0.00       6,188.5       158.0       -283.0       -147.7       0.00       0.00       0.00		0.00						2.00	-2.00	
5,900.0       0.00       0.00       5,888.5       158.0       -283.0       -147.7       0.00       0.00       0.00         6,000.0       0.00       0.00       5,988.5       158.0       -283.0       -147.7       0.00       0.00       0.00         6,100.0       0.00       0.00       6,088.5       158.0       -283.0       -147.7       0.00       0.00       0.00         6,200.0       0.00       0.00       6,188.5       158.0       -283.0       -147.7       0.00       0.00       0.00	5,700.0	0.00	0.00	5,688.5	158.0	-283.0	-147.7	0.00		0.00
5,900.0       0.00       0.00       5,888.5       158.0       -283.0       -147.7       0.00       0.00       0.00         6,000.0       0.00       0.00       5,988.5       158.0       -283.0       -147.7       0.00       0.00       0.00         6,100.0       0.00       0.00       6,088.5       158.0       -283.0       -147.7       0.00       0.00       0.00         6,200.0       0.00       0.00       6,188.5       158.0       -283.0       -147.7       0.00       0.00       0.00	5 <u>800 0</u>	0.00	0.00	5 788 5	158 N	-283 U	-1 <i>4</i> 7 7	0.00	0.00	0.00
6,000.0       0.00       0.00       5,988.5       158.0       -283.0       -147.7       0.00										
6,100.0       0.00       0.00       6,088.5       158.0       -283.0       -147.7       0.00       0.00       0.00         6,200.0       0.00       0.00       6,188.5       158.0       -283.0       -147.7       0.00       0.00       0.00										
6,200.0 0.00 0.00 6,188.5 158.0 -283.0 -147.7 0.00 0.00 0.00										
6300 0 0 0 0 0 6 000 E 450 0 000 0 4477 0 00 0 000										
0.00 0.00 0.00 -283.0 -147.7 0.00 0.00	6,300.0	0.00	0.00	6,288.5	158.0	-283.0	-147.7	0.00	0.00	0.00

Planned Survey									
Measured Depth (usft)	Inclination (°)	Azimuth (°)	Vertical Depth (usft)	+N/-S (usft)	+E/-W (usft)	Vertical Section (usft)	Dogleg Rate (°/100usft)	Build Rate (°/100usft)	Turn Rate (°/100usft)
6,400.0	0.00	0.00	6,388.5	158.0	-283.0	-147.7	0.00	0.00	0.00
6,500.0	0.00	0.00	6,488.5	158.0	-283.0	-147.7	0.00	0.00	0.00
6,600.0	0.00	0.00	6,588.5	158.0	-283.0	-147.7	0.00	0.00	0.00
6,700.0	0.00	0.00	6,688.5	158.0	-283.0	-147.7	0.00	0.00	0.00
6,800.0	0.00	0.00	6,788.5	158.0	-283.0	-147.7	0.00	0.00	0.00
6,900.0	0.00	0.00	6,888.5	158.0	-283.0	-147.7	0.00	0.00	0.00
7,000.0	0.00	0.00	6,988.5	158.0	-283.0	-147.7	0.00	0.00	0.00
7,100.0	0.00	0.00	7,088.5	158.0	-283.0	-147.7	0.00	0.00	0.00
7,200.0	0.00	0.00	7,188.5	158.0	-283.0	-147.7	0.00	0.00	0.00
7,300.0	0.00	0.00	7,288.5	158.0	-283.0	-147.7	0.00	0.00	0.00
7,400.0	0.00	0.00	7,388.5	158.0	-283.0	-147.7	0.00	0.00	0.00
7,500.0	0.00	0.00	7,488.5	158.0	-283.0	-147.7	0.00	0.00	0.00
7,600.0	0.00	0.00	7,588.5	158.0	-283.0	-147.7	0.00	0.00	0.00
7,700.0	0.00	0.00	7,688.5	158.0	-283.0	-147.7	0.00	0.00	0.00
7,800.0	0.00	0.00	7,788.5	158.0	-283.0	-147.7	0.00	0.00	0.00
7,900.0	0.00	0.00	7,888.5	158.0	-283.0	-147.7	0.00	0.00	0.00
8,000.0	0.00	0.00	7,988.5	158.0	-283.0	-147.7	0.00	0.00	0.00
8,100.0	0.00	0.00	8,088.5	158.0	-283.0	-147.7	0.00	0.00	0.00
8,200.0	0.00	0.00	8,188.5	158.0	-283.0	-147.7	0.00	0.00	0.00
8,300.0	0.00	0.00	8,288.5	158.0	-283.0	-147.7	0.00	0.00	0.00
8,400.0	0.00	0.00	8,388.5	158.0	-283.0	-147.7	0.00	0.00	0.00
8,500.0	0.00	0.00	8,488.5	158.0	-283.0	-147.7	0.00	0.00	0.00
8,600.0	0.00	0.00	8,588.5	158.0	-283.0	-147.7	0.00	0.00	0.00
8,700.0	0.00	0.00	8,688.5	158.0	-283.0	-147.7	0.00	0.00	0.00
8,800.0	0.00	0.00	8,788.5	158.0	-283.0	-147.7	0.00	0.00	0.00
8,900.0	0.00	0.00	8,888.5	158.0	-283.0	-147.7	0.00	0.00	0.00
9,000.0	0.00	0.00	8,988.5	158.0	-283.0	-147.7	0.00	0.00	0.00
9,100.0	0.00	0.00	9,088.5	158.0	-283.0	-147.7	0.00	0.00	0.00
9,200.0	0.00	0.00	9,188.5	158.0	-283.0	-147.7	0.00	0.00	0.00
9,300.0	0.00	0.00	9,288.5	158.0	-283.0	-147.7	0.00	0.00	0.00
9,400.0	0.00	0.00	9,388.5	158.0	-283.0	-147.7	0.00	0.00	0.00
9,500.0	0.00	0.00	9,488.5	158.0	-283.0	-147.7	0.00	0.00	0.00
9,600.0	0.00	0.00	9,588.5	158.0	-283.0	-147.7	0.00	0.00	0.00
9,700.0	0.00	0.00	9,688.5	158.0	-283.0	-147.7	0.00	0.00	0.00
9,800.0	0.00	0.00	9,788.5	158.0	-283.0	-147.7	0.00	0.00	0.00
9,900.0	0.00	0.00	9,888.5	158.0	-283.0	-147.7	0.00	0.00	0.00
10,000.0	0.00	0.00	9,988.5	158.0	-283.0	-147.7	0.00	0.00	0.00
10,100.0	0.00	0.00	10,088.5	158.0	-283.0	-147.7	0.00	0.00	0.00
10,200.0	0.00	0.00	10,188.5	158.0	-283.0	-147.7	0.00	0.00	0.00
10,300.0	0.00	0.00	10,288.5	158.0	-283.0	-147.7	0.00	0.00	0.00
10,400.0	0.00	0.00	10,388.5	158.0	-283.0	-147.7	0.00	0.00	0.00
10,500.0	0.00	0.00	10,488.5	158.0	-283.0	-147.7	0.00	0.00	0.00
10,600.0	0.00	0.00	10,588.5	158.0	-283.0	-147.7	0.00	0.00	0.00
10,674.0	0.00 <b>0 FC #723H)</b>	0.00	10,662.5	158.0	-283.0	-147.7	0.00	0.00	0.00
•	,								
10,700.0	3.12	180.00	10,688.4	157.3	-283.0	-147.0	12.04	12.04	0.00
10,725.0	6.13	180.00	10,713.4	155.3	-283.0	-145.0	12.04	12.04	0.00
10,750.0	9.14	180.00	10,738.1	152.0	-283.0	-141.7	12.04	12.04	0.00
10,775.0 10,800.0	12.15 15.16	180.00 180.00	10,762.7 10,787.0	147.3 141.4	-283.0 -283.0	-137.1 -131.2	12.04 12.04	12.04 12.04	0.00 0.00
10,825.0	18.17	180.00	10,810.9	134.3	-283.0	-124.0	12.04	12.04	0.00
10,850.0 10,875.0	21.18 24.19	180.00 180.00	10,834.5 10,857.5	125.8 116.2	-283.0 -283.0	-115.6 -106.0	12.04 12.04	12.04 12.04	0.00 0.00
10,875.0	24.19 27.20	180.00	10,887.5	105.4	-283.0 -283.0	-106.0 -95.1	12.04	12.04	0.00
10,925.0	30.20	180.00	10,902.0	93.4	-283.0	-83.1	12.04	12.04	0.00
10,950.0	33.21	180.00	10,923.3	80.2	-283.0	-70.0	12.04	12.04	0.00
10,950.0	36.22	180.00	10,923.3	80.2 66.0	-283.0 -283.0	-70.0 -55.8	12.04	12.04	0.00
11,000.0	39.23	180.00	10,963.6	50.7	-283.0	-33.6 -40.5	12.04	12.04	0.00
11,025.0	42.24	180.00	10,982.5	34.4	-283.0	-40.3	12.04	12.04	0.00
11,050.0	45.25	180.00	11,000.6	17.1	-283.0	-6.9	12.04	12.04	0.00
11,075.0	48.26	180.00	11,017.7	-1.1	-283.0	11.3	12.04	12.04	0.00
11,100.0	51.27	180.00	11,033.8	-20.2	-283.0	30.3	12.04	12.04	0.00
11,125.0	54.28	180.00	11,049.0	-40.1	-283.0	50.2	12.04	12.04	0.00
11,150.0	57.29	180.00	11,063.0	-60.8	-283.0	70.9	12.04	12.04	0.00
11,175.0	60.29	180.00	11,076.0	-82.1	-283.0	92.3	12.04	12.04	0.00
11,200.0	63.30	180.00	11,087.8	-104.2	-283.0	114.3	12.04	12.04	0.00
11,200.0	00.00	100.00	11,007.0	-10-7.2	-200.0	117.0	12.04	12.07	0.00

ned Survey									
Measure Depth	d Inclination	Azimuth	Vertical Depth	+N/-S	+E/-W	Vertical Section	Dogleg Rate	Build Rate	Turn Rate
(usft)	(°)	(°)	(usft)	(usft)	(usft)	(usft)	(°/100usft)	(°/100usft)	(°/100usft)
11,22	1.9 65.9	4 180.00	11,097.2	-124.0	-283.0	134.1	12.04	12.04	0.00
	1 10 FC #723H)								
11,22	5.0 66.3	1 180.00	11,098.4	-126.8	-283.0	136.9	12.00	12.00	-0.10
11,250			11,107.9	-149.9	-283.0	160.0	12.00	12.00	-0.10
11,27	5.0 72.3	1 179.95	11,116.1	-173.5	-283.0	183.6	12.00	12.00	-0.09
11,300	0.0 75.3	1 179.93	11,123.1	-197.6	-283.0	207.6	12.00	12.00	-0.09
11,32			11,128.8	-221.9	-282.9	231.9	12.00	12.00	-0.09
11,350	0.0 81.3	1 179.88	11,133.2	-246.5	-282.9	256.5	12.00	12.00	-0.09
11,37			11,136.3	-271.3	-282.8	281.3	12.00	12.00	-0.08
11,400	0.0 87.3	1 179.84	11,138.1	-296.2	-282.8	306.2	12.00	12.00	-0.08
11,422	2.3 89.9	8 179.82	11,138.7	-318.5	-282.7	328.4	12.00	12.00	-0.08
11,500	0.0 89.9	8 179.82	11,138.7	-396.2	-282.5	406.1	0.00	0.00	0.00
11,600			11,138.7	-496.2	-282.1	506.0	0.00	0.00	0.00
11,700			11,138.7	-596.2	-281.8	606.0	0.00	0.00	0.00
11,800	0.0 89.9	8 179.82	11,138.8	-696.2	-281.5	705.9	0.00	0.00	0.00
11,900			11,138.8	-796.2	-281.2	805.8	0.00	0.00	0.00
12,000			11,138.8	-896.2	-280.9	905.7	0.00	0.00	0.00
12,100			11,138.9	-996.2	-280.6	1,005.6	0.00	0.00	0.00
12,200			11,138.9	-1,096.2	-280.3	1,105.6	0.00	0.00	0.00
12,300			11,138.9	-1,196.2	-280.0	1,205.5	0.00	0.00	0.00
12,400			11,138.9	-1,296.2	-279.7	1,305.4	0.00	0.00	0.00
12,500			11,139.0	-1,396.2	-279.4	1,405.3	0.00	0.00	0.00
12,600			11,139.0	-1,496.2	-279.1	1,505.3	0.00	0.00	0.00
12,700 12,800			11,139.0 11,139.1	-1,596.2 -1,696.2	-278.8 -278.5	1,605.2 1,705.1	0.00 0.00	0.00 0.00	0.00 0.00
12,900			11,139.1	-1,796.2	-278.2	1,805.0	0.00	0.00	0.00
13,000			11,139.1	-1,896.2	-277.9	1,905.0	0.00	0.00	0.00
13,100 13,200			11,139.1 11,139.2	-1,996.2 -2,096.2	-277.5 -277.2	2,004.9 2,104.8	0.00 0.00	0.00 0.00	0.00 0.00
13,200			11,139.2	-2,090.2 -2,196.2	-276.9	2,104.8	0.00	0.00	0.00
13,400			11,139.2	-2,296.2	-276.6	2,304.7	0.00	0.00	0.00
13,500 13,600			11,139.2 11,139.3	-2,396.2 -2,496.2	-276.3 -276.0	2,404.6 2,504.5	0.00 0.00	0.00 0.00	0.00 0.00
13,700			11,139.3	-2,596.2	-275.7	2,604.4	0.00	0.00	0.00
13,800			11,139.3	-2,696.2	-275.4	2,704.4	0.00	0.00	0.00
13,900			11,139.4	-2,796.2	-275.1	2,804.3	0.00	0.00	0.00
14,000			11,139.4	-2,796.2 -2,896.2	-273.1 -274.8	2,904.3	0.00	0.00	0.00
14,100			11,139.4	-2,996.2	-274.5	3,004.1	0.00	0.00	0.00
14,200			11,139.4	-3,096.2	-274.2	3,104.1	0.00	0.00	0.00
14,300	0.0 89.9	8 179.82	11,139.5	-3,196.2	-273.9	3,204.0	0.00	0.00	0.00
14,400	0.0 89.9	8 179.82	11,139.5	-3,296.2	-273.6	3,303.9	0.00	0.00	0.00
14,500			11,139.5	-3,396.2	-273.3	3,403.8	0.00	0.00	0.00
14,600			11,139.6	-3,496.2	-272.9	3,503.7	0.00	0.00	0.00
14,700			11,139.6	-3,596.2	-272.6	3,603.7	0.00	0.00	0.00
14,800	0.0 89.9	8 179.82	11,139.6	-3,696.2	-272.3	3,703.6	0.00	0.00	0.00
14,900	0.0 89.9	8 179.82	11,139.6	-3,796.2	-272.0	3,803.5	0.00	0.00	0.00
15,000			11,139.7	-3,896.2	-271.7	3,903.4	0.00	0.00	0.00
15,100			11,139.7	-3,996.2	-271.4	4,003.4	0.00	0.00	0.00
15,200			11,139.7	-4,096.2	-271.1	4,103.3	0.00	0.00	0.00
15,300	0.0 89.9	8 179.82	11,139.7	-4,196.2	-270.8	4,203.2	0.00	0.00	0.00
15,400	0.0 89.9	8 179.82	11,139.8	-4,296.2	-270.5	4,303.1	0.00	0.00	0.00
15,500	0.0 89.9	8 179.82	11,139.8	-4,396.2	-270.2	4,403.1	0.00	0.00	0.00
15,600			11,139.8	-4,496.2	-269.9	4,503.0	0.00	0.00	0.00
15,700			11,139.9	-4,596.2	-269.6	4,602.9	0.00	0.00	0.00
15,800	0.0 89.9	8 179.82	11,139.9	-4,696.2	-269.3	4,702.8	0.00	0.00	0.00
15,900			11,139.9	-4,796.2	-269.0	4,802.8	0.00	0.00	0.00
16,000			11,139.9	-4,896.2	-268.7	4,902.7	0.00	0.00	0.00
16,100			11,140.0	-4,996.2	-268.4	5,002.6	0.00	0.00	0.00
16,200			11,140.0	-5,096.2	-268.0	5,102.5	0.00	0.00	0.00
16,214			11,140.0	-5,111.0	-268.0	5,117.3	0.00	0.00	0.00
FED PP	( RM 10 FC #723H	)							
16,300			11,140.0	-5,196.2	-267.8	5,202.5	0.02	0.00	0.02
16,400			11,140.0	-5,296.2	-267.5	5,302.4	0.02	0.00	0.02
16,500			11,140.1	-5,396.2	-267.3	5,402.3	0.02	0.00	0.02
	0.0 89.9	9 179.90	11,140.1	-5,496.2	-267.1	5,502.2	0.02	0.00	0.02
16,600 16,700	0.0 89.9	9 179.92	11,140.1	-5,596.2	-266.9	5,602.2	0.02	0.00	0.02

anned Survey									
Measured Depth (usft)	Inclination (°)	Azimuth (°)	Vertical Depth (usft)	+N/-S (usft)	+E/-W (usft)	Vertical Section (usft)	Dogleg Rate (°/100usft)	Build Rate (°/100usft)	Turn Rate (°/100usft)
16,800.0	89.99	179.94	11,140.1	-5,696.2	-266.8	5,702.1	0.02	0.00	0.02
16,900.0	89.99	179.96	11,140.1	-5,796.2	-266.7	5,802.0	0.02	0.00	0.02
17,000.0	89.99	179.98	11,140.1	-5,896.2	-266.7	5,902.0	0.02	0.00	0.02
17,100.0	90.00	180.00	11,140.2	-5,996.2	-266.7	6,001.9	0.02	0.00	0.02
17,200.0	90.00	180.02	11,140.2	-6,096.2	-266.7	6,101.8	0.02	0.00	0.02
17,300.0	90.00	180.04	11,140.2	-6,196.2	-266.8	6,201.8	0.02	0.00	0.02
17,400.0	90.00	180.06	11,140.2	-6,296.2	-266.9	6,301.7	0.02	0.00	0.02
17,500.0	90.00	180.08	11,140.2	-6,396.2	-267.0	6,401.7	0.02	0.00	0.02
17,600.0	90.00	180.11	11,140.2	-6,496.2	-267.1	6,501.6	0.02	0.00	0.02
17,700.0	90.00	180.13	11,140.2	-6,596.2	-267.4	6,601.5	0.02	0.00	0.02
17,800.0	90.00	180.15	11,140.2	-6,696.2	-267.6	6,701.5	0.02	0.00	0.02
17,900.0	90.01	180.17	11,140.1	-6,796.2	-267.9	6,801.4	0.02	0.00	0.02
18,000.0	90.01	180.19	11,140.1	-6,896.2	-268.2	6,901.4	0.02	0.00	0.02
18,100.0	90.01	180.21	11,140.1	-6,996.2	-268.5	7,001.3	0.02	0.00	0.02
18,200.0	90.01	180.23	11,140.1	-7,096.2	-268.9	7,101.3	0.02	0.00	0.02
18,300.0	90.01	180.25	11,140.1	-7,196.2	-269.3	7,201.2	0.02	0.00	0.02
18,400.0	90.01	180.27	11,140.1	-7,296.2	-269.8	7,301.2	0.02	0.00	0.02
18,500.0	90.01	180.29	11,140.0	-7,396.2	-270.2	7,401.1	0.02	0.00	0.02
18,600.0	90.02	180.31	11,140.0	-7,496.2	-270.8	7,501.1	0.02	0.00	0.02
18,644.8	90.02	180.32	11,140.0	-7,541.0	-271.0	7,545.9	0.02	0.00	0.02
PBHL( RM 1	0 FC #723H)								

Design Targets									
Target Name - hit/miss target - Shape	Dip Angle (°)	Dip Dir. (°)	TVD (usft)	+N/-S (usft)	+E/-W (usft)	Northing (usft)	Easting (usft)	Latitude	Longitude
KOP( RM 10 FC #723H) - plan hits target cer - Point		0.00	10,662.5	158.0	-283.0	384,833.00	686,845.00	32° 3′ 25.616 N	103° 51' 49.130 W
FTP( RM 10 FC #723H) - plan hits target cer - Point	0.00 nter	0.00	11,097.2	-124.0	-283.0	384,551.00	686,845.00	32° 3' 22.825 N	103° 51' 49.144 W
FED PP( RM 10 FC #72 - plan hits target cer - Point		0.00	11,140.0	-5,111.0	-268.0	379,564.00	686,860.00	32° 2' 33.473 N	103° 51' 49.222 W
PBHL( RM 10 FC #723F - plan hits target cer - Point		0.00	11,140.0	-7,541.0	-271.0	377,134.00	686,857.00	32° 2' 9.426 N	103° 51' 49.379 W

District I
1625 N. French Dr., Hobbs, NM 88240
District II
811 S. First St., Artesia, NM 88210
District III
1000 Rio Brazos Road, Aztec, NM 87410
District IV
1220 S. St. Francis Dr., Santa Fe, NM 87505

#### State of New Mexico Energy, Minerals and Natural Resources Department

Submit Original to Appropriate District Office

Oil Conservation Division 1220 South St. Francis Dr. Santa Fe, NM 87505

#### **GAS CAPTURE PLAN**

Date: 4/07/2020		
□ Original	Operator & OGRID No.:	EOG Resources, Inc. 7377
☐ Amended - Reason for Amendment:		

This Gas Capture Plan outlines actions to be taken by the Operator to reduce well/production facility flaring/venting for new completion (new drill, recomplete to new zone, re-frac) activity.

Note: Form C-129 must be submitted and approved prior to exceeding 60 days allowed by Rule (Subsection A of 19.15.18.12 NMAC).

#### Well(s)/Production Facility – Name of facility

The well(s) that will be located at the production facility are shown in the table below.

Well Name	API	Well Location	Footages	Expected	Flared or	Comments
		(ULSTR)		MCF/D	Vented	
Rosemary 10 Fed Com 702H	30-015- ****	I-10-26S-30E	2450' FSL & 674' FEL	±3500	None Planned	APD Submission
Rosemary 10 Fed Com 704H	30-015- ****	J-10-26S-30E	2460' FSL & 1744' FEL	±3500	None Planned	APD Submission
Rosemary 10 Fed Com 706H	30-015- ****	J-10-26S-30E	2460' FSL & 1810' FEL	±3500	None Planned	APD Submission
Rosemary 10 Fed Com 708H	30-015- ****	K-10-26S-30E	2420' FSL & 2227' FWL	±3500	None Planned	APD Submission
Rosemary 10 Fed Com 710H	30-015- ****	K-10-26S-30E	2377' FSL & 1522' FWL	±3500	None Planned	APD Submission
Rosemary 10 Fed Com 712H	30-015- ****	K-10-26S-30E	2311' FSL & 1522' FWL	±3500	None Planned	APD Submission
Rosemary 10 Fed Com 714H	30-015- ****	L-10-26S-30E	2345' FSL & 1042' FWL	±3500	None Planned	APD Submission
Rosemary 10 Fed Com 721H	30-015- ****	I-10-26S-30E	2450' FSL & 641' FEL	±3500	None Planned	APD Submission
Rosemary 10 Fed Com 723H	30-015- ****	I-10-26S-30E	2450' FSL & 707' FEL	±3500	None Planned	APD Submission
Rosemary 10 Fed Com 725H	30-015- ****	J-10-26S-30E	2460' FSL & 1777' FEL	±3500	None Planned	APD Submission
Rosemary 10 Fed Com 727H	30-015- ****	K-10-26S-30E	2420' FSL & 2260' FWL	±3500	None Planned	APD Submission
Rosemary 10 Fed Com 729H	30-015- ****	K-10-26S-30E	2420' FSL & 2194' FWL	±3500	None Planned	APD Submission
Rosemary 10 Fed Com 731H	30-015- ****	K-10-26S-30E	2344' FSL & 1522' FWL	±3500	None Planned	APD Submission
Rosemary 10 Fed Com 733H	30-015- ****	L-10-26S-30E	2312' FSL & 1042' FWL	±3500	None Planned	APD Submission
Rosemary 10 Fed Com 735H	30-015- ****	L-10-26S-30E	2378' FSL & 1042' FWL	±3500	None Planned	APD Submission

#### **Gathering System and Pipeline Notification**

Well(s) will be connected to a production facility after flowback operations are complete, if gas transporter system is in place. The gas produced from production facility is dedicated to **Enlink Midstream. Enterprise & Markwest Energy** and will be connected to **EOG Resources** low/high pressure gathering system located in Eddy County, New Mexico. **EOG Resources** provides (periodically) to **Enlink Midstream, Enterprise & Markwest Energy** a drilling, completion and estimated first production date for wells that are scheduled to be drilled in the foreseeable future. In addition, **EOG Resources** and **Enlink Midstream, Enterprise & Markwest Energy** have periodic conference calls to discuss changes to drilling and

completion schedules. Gas from these wells will be processed at <u>Enlink Midstream</u>, <u>Enterprise & Markwest Energy</u> Processing Plant located in Eddy County, New Mexico. The actual flow of the gas will be based on compression operating parameters and gathering system pressures.

#### Flowback Strategy

After the fracture treatment/completion operations, well(s) will be produced to temporary production tanks and gas will be flared or vented. During flowback, the fluids and sand content will be monitored. When the produced fluids contain minimal sand, the wells will be turned to production facilities. Gas sales should start as soon as the wells start flowing through the production facilities, unless there are operational issues on **Enlink Midstream, Enterprise & Markwest Energy** system at that time. Based on current information, it is **EOG Resources's** belief the system can take this gas upon completion of the well(s).

Safety requirements during cleanout operations from the use of underbalanced air cleanout systems may necessitate that sand and non-pipeline quality gas be vented and/or flared rather than sold on a temporary basis.

#### **Alternatives to Reduce Flaring**

Below are alternatives considered from a conceptual standpoint to reduce the amount of gas flared.

- Power Generation On lease
  - Only a portion of gas is consumed operating the generator, remainder of gas will be flared
- Compressed Natural Gas On lease
  - o Gas flared would be minimal, but might be uneconomical to operate when gas volume declines
- NGL Removal On lease
  - o Plants are expensive, residue gas is still flared, and uneconomical to operate when gas volume declines

## **Hydrogen Sulfide Plan Summary**

- A. All personnel shall receive proper H2S training in accordance with Onshore Order III.C.3.a.
- B. Briefing Area: two perpendicular areas will be designated by signs and readily accessible.
- C. Required Emergency Equipment:
  - Well control equipment
    - a. Flare line 150' from wellhead to be ignited by flare gun.
    - b. Choke manifold with a remotely operated choke.
    - c. Mud/gas separator
  - Protective equipment for essential personnel.

#### Breathing apparatus:

- a. Rescue Packs (SCBA) 1 unit shall be placed at each breathing area, 2 shall be stored in the safety trailer.
- b. Work/Escape packs —4 packs shall be stored on the rig floor with sufficient air hose not to restrict work activity.
- c. Emergency Escape Packs —4 packs shall be stored in the doghouse for emergency evacuation.

#### Auxiliary Rescue Equipment:

- a. Stretcher
- b. Two OSHA full body harness
- c. 100 ft 5/8 inch OSHA approved rope
- d. 1-20# class ABC fire extinguisher
- H2S detection and monitoring equipment:

The stationary detector with three sensors will be placed in the upper dog house if equipped, set to visually alarm @ 10 ppm and audible @ 14 ppm. Calibrate a minimum of every 30 days or as needed. The sensors will be placed in the following places: Rig floor / Bell nipple / End of flow line or where well bore fluid is being discharged.

(Gas sample tubes will be stored in the safety trailer)

- Visual warning systems.
  - a. One color code condition sign will be placed at the entrance to the site reflecting the possible conditions at the site.
  - b. A colored condition flag will be on display, reflecting the current condition at the site at the time.
  - c. Two wind socks will be placed in strategic locations, visible from all angles.

#### ■ Mud program:

The mud program has been designed to minimize the volume of H2S circulated to surface. The operator will have the necessary mud products to minimize hazards while drilling in H2S bearing zones.

#### ■ Metallurgy:

All drill strings, casings, tubing, wellhead, blowout preventer, drilling spool, kill lines, choke manifold and lines, and valves shall be suitable for H2S service.

#### ■ Communication:

Communication will be via cell phones and land lines where available.

# **Emergency Assistance Telephone List**

Emergency Assistance relephone	LIST	0.4.4
PUBLIC SAFETY:		911 or
Lea County Sheriff's Department		(575) 396-3611
Rod Coffman		
Fire Department:		
Carlsbad		(575) 885-3125
Artesia		(575) 746-5050
Hospitals:		
Carlsbad		(575) 887-4121
Artesia		(575) 748-3333
Hobbs		(575) 392-1979
Dept. of Public Safety/Carlsbad		(575) 748-9718
Highway Department		(575) 885-3281
New Mexico Oil Conservation		(575) 476-3440
U.S. Dept. of Labor		(575) 887-1174
•		
EOG Resources, Inc.		
EOG / Midland	Office	(432) 686-3600
		` ,
Company Drilling Consultants:		
Jett Dueitt	Cell	(432) 230-4840
Blake Burney		(10-)-00
2.4 2.4		
Drilling Engineer		
Steve Munsell	Office	(432) 686-3609
Steve Manger	Cell	(432) 894-1256
Drilling Manager	CCII	(132) 071 1230
Aj Dach	Office	(432) 686-3751
Tij Ducii	Cell	(817) 480-1167
Drilling Superintendent	CCII	(017) +00-1107
Jason Townsend	Office	(432) 848-9209
Jason Townsend	Cell	(210) 776-5131
H&P Drilling	Cen	(210) 770-3131
	Office	(122) 562 5757
H&P Drilling		(432) 563-5757
H&P 415 Drilling Rig	Rig	(432) 230-4840
To all Davidson		
Tool Pusher:	C-11	(017) 7(0 (274
Johnathan Craig	Cell	(817) 760-6374
Brad Garrett		
Safety	0.02	(100) 10 1
Brian Chandler (HSE Manager)		(432) 686-3695
	Cell	(817) 239-0251