Submit 1 Copy To Appropriate District State of New Mexico Form C-103 Revised August 1, 2011 Energy, Minerals and Natural Resources District I - (575) 393-6161 WELL API NO. 1625 N. French Dr., Hobbs, NM 88240 District II - (575) 748-1283 30-015-40511 OIL CONSERVATION DIVISION 811 S. First St., Artesia, NM 88210 5. Indicate Type of Lease District III - (505) 334-6178 1220 South St. Francis Dr. STATE 🖂 1000 Rio Brazos Rd., Aztec, NM 87410 Santa Fe, NM 87505 6. State Oil & Gas Lease No. District IV - (505) 476-3460 1220 S. St. Francis Dr., Santa Fc, NM 87505 7. Lease Name or Unit Agreement Name SUNDRY NOTICES AND REPORTS ON WELLS (DO NOT USE THIS FORM FOR PROPOSALS TO DRILL OR TO DEEPEN OR PLUG BACK TO A DIFFERENT RESERVOIR. USE "APPLICATION FOR PERMIT" (FORM C-101) FOR SUCH Agate PWU 21 PROPOSALS.) 8. Well Number 1. Type of Well: Oil Well Gas Well Other 2. Name of Operator 9. OGRID Number Devon Energy Production Company, L.P. 6137 3. Address of Operator 10. Pool name or Wildcat 333 W. Sheridan, Oklahoma City, OK 73102 (405) 552-7970 55510 Scanlon Draw; Bone Spring 4. Well Location Unit Letter I:1650 feet from the South line and feet from the East NMPM Eddy County, New Mexico Section Township 21S Range 31E 11. Elevation (Show whether DR, RKB, RT, GR, etc.) 12. Check Appropriate Box to Indicate Nature of Notice, Report or Other Data NOTICE OF INTENTION TO: SUBSEQUENT REPORT OF: PERFORM REMEDIAL WORK PLUG AND ABANDON | | REMEDIAL WORK ALTERING CASING | CHANGE PLANS P AND A TEMPORARILY ABANDON COMMENCE DRILLING OPNS. PULL OR ALTER CASING \Box MULTIPLE COMPL CASING/CEMENT JOB DOWNHOLE COMMINGLE OTHER: \boxtimes 13. Describe proposed or completed operations. (Clearly state all pertinent details, and give pertinent dates, including estimated date of starting any proposed work). SEE RULE 19.15.7.14 NMAC. For Multiple Completions: Attach wellbore diagram of proposed completion or recompletion. Devon Energy Production Co., LP respectfully requests approval to change the following: Currently BHL: 1650' South & 330 'East of Section 20-T19S-29E To Proposed BHL: 2225' FNL and 330' FEL of Section 21-T19S-R29E I hereby certify that the information above is true and complete to the best of my knowledge and belief. TITLE: Regulatory Compliance Associate DATE: 03/04/13 Type or print name: Erin Workman E-mail address: Erin.workman@dvn.com PHONE: For State Use Only APPROVED BY: Conditions of Approval (if any):

RECEIVED MAR 1 1 2013

District I 1625 N. French Dr., Hobbs, NM 88240 Phone: (575) 393-6161 Fax: (575) 393-0720 District II

\$11 S. First St., Artesia, NM 88210 Phone: (575) 748-1283 Fax: (575) 748-9720 District III

1000 Rio Brazos Road, Aztec, NM 87410 Phone: (505) 334-6178 Fax: (505) 334-6170 District IV

1220 S. St. Francis Dr., Santa Fe, NM 87505 Phone: (505) 476-3460 Fax: (505) 476-3462

State of New Mexico

NMOCD ARTESIA Revised August 1, 2011

Form C-102

Energy, Minerals & Natural Resources Department

Submit one copy to appropriate

District Office

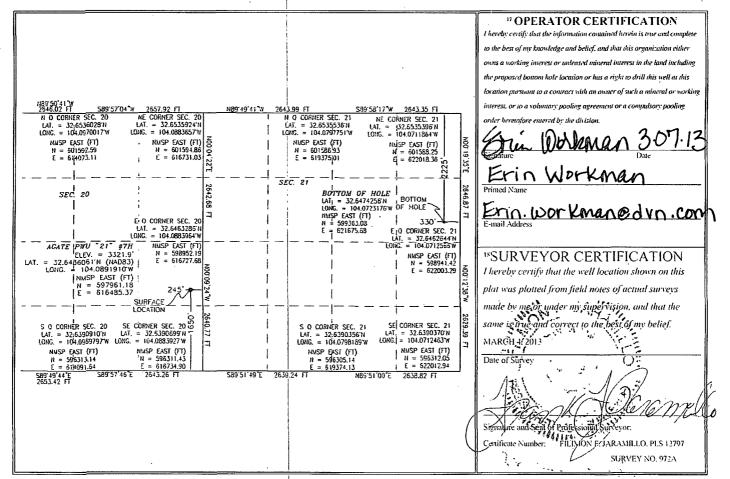
OIL CONSERVATION DIVISION 1220 South St. Francis Dr.

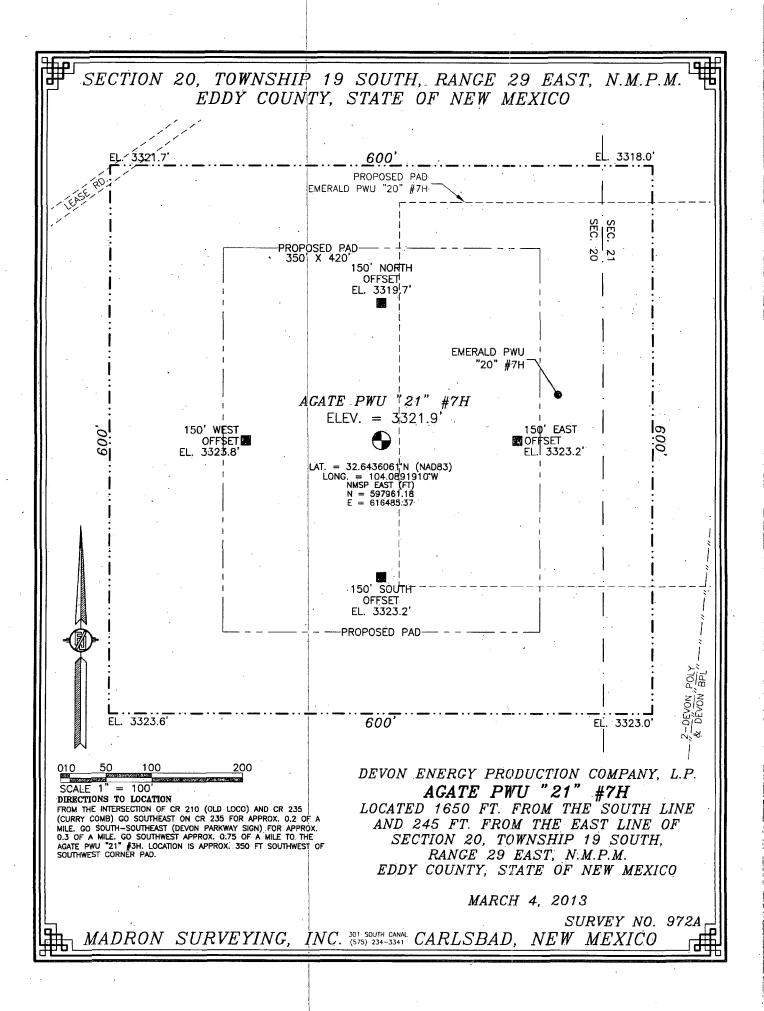
Santa Fe, NM 87505

■ AMENDED REPORT

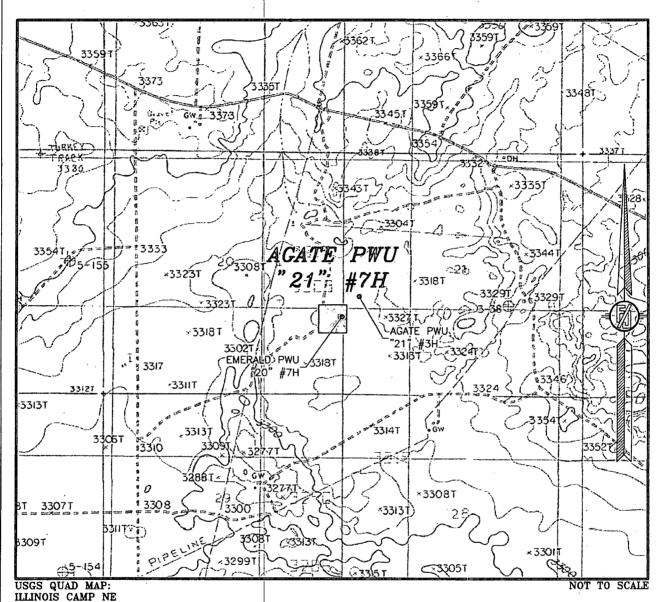
mene: (202) . 10 : 10										
		W	ELL_LC	DCATIO	N AND ACF	REAGE DEDIC	CATION PLA	T		
30-01	API Numbe	40511	55	Pool Code	é !	Scanlon	J DRaw	"; B.S		
⁴ Property Code		5 P.				operty Name		6 Well Number		
38432		AGATE PWU "21"							7H	
OGRID No.		³ Operator Name							⁹ Elevation	
6137		DEVON ENERGY PRODUCTION COMPANY, L.P.							3321.9	
			.,		¹⁰ Surface	Location		•		
UL or lot no.	Section	Township	Range	Lot Idn	Feet from the	North/South line	Feet from the	East/West line	County	
I	20	19 S ,	29 E		1650	SOUTH	245	EAST	EDDY	
			" Bo	ottom Ho	le Location I	Different From	n Surface			
UL or lot no.	Section	Township	Range	Lot Idn	Feet from the	North/South line	Feet from the	East/West line	County	
H	21	19 S	29 E		2225	NORTH	330	EAST	EDDY	
² Dedicated Acre	i 13 Joint o	r Infill 12 C	onsolidation	Code 15 Or	rder No.	1				

No allowable will be assigned to this completion until all interests have been consolidated or a non-standard unit has been approved by the division.





SECTION 20, TOWNSHIP 19 SOUTH, RANGE 29 EAST, N.M.P.M. EDDY COUNTY, STATE OF NEW MEXICO LOCATION VERIFICATION MAP



DEVON ENERGY PRODUCTION COMPANY, L.P. AGATE PWU "21" #7H

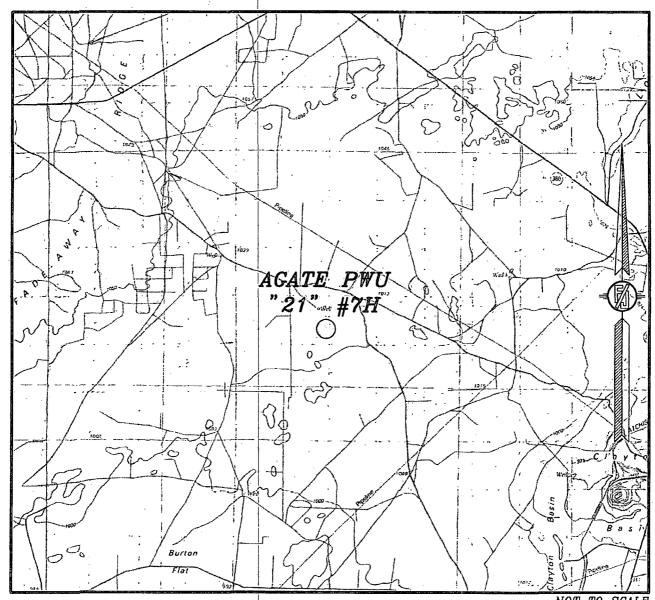
LOCATED 1650 FT. FROM THE SOUTH LINE AND 245 FT. FROM THE EAST LINE OF SECTION 20, TOWNSHIP 19 SOUTH, RANGE 29 EAST, N.M.P.M. EDDY COUNTY, STATE OF NEW MEXICO

MARCH 4, 2013

SURVEY NO. 972A

MADRON SURVEYING, INC. 301 SOUTH CANAL CARLSBAD, NEW MEXICO

SECTION 20, TOWNSHIP 19 SOUTH, RANGE 29 EAST, N.M.P.M. EDDY COUNTY, STATE OF NEW MEXICO VICINITY MAP



NOT TO SCALE

DEVON ENERGY PRODUCTION COMPANY, L.P.

AGATE PWU "21" #7H


LOCATED 1650 FT. FROM THE SOUTH LINE AND 245 FT. FROM THE EAST LINE OF SECTION 20, TOWNSHIP 19 SOUTH, RANGE 29 EAST, N.M.P.M. EDDY COUNTY, STATE OF NEW MEXICO

MARCH 4, 2013

SURVEY NO. 972A

MADRON SURVEYING, INC. 301 SOUTH CANAL CARLSBAD, NEW MEXICO

SECTION 20, TOWNSHIP 19 SOUTH, RANGE 29 EAST, N.M.P.M. EDDY COUNTY, STATE OF NEW MEXICO AERIAL PHOTO



NOT TO SCALE AERIAL PHOTO: GOOGLE EARTH JUNE, 2011

DEVON ENERGY PRODUCTION COMPANY, L.P.

AGATE PWU "21" #7H

LOCATED 1650 FT. FROM THE SOUTH LINE AND 245 FT. FROM THE EAST LINE OF SECTION 20, TOWNSHIP 19 SOUTH, RANGE 29 EAST, N.M.P.M. EDDY COUNTY, STATE OF NEW MEXICO

MARCH 4, 2013

SURVEY NO. 972A

MADRON SURVEYING, INC. 501 SOUTH CANAL CARLSBAD, NEW MEXICO