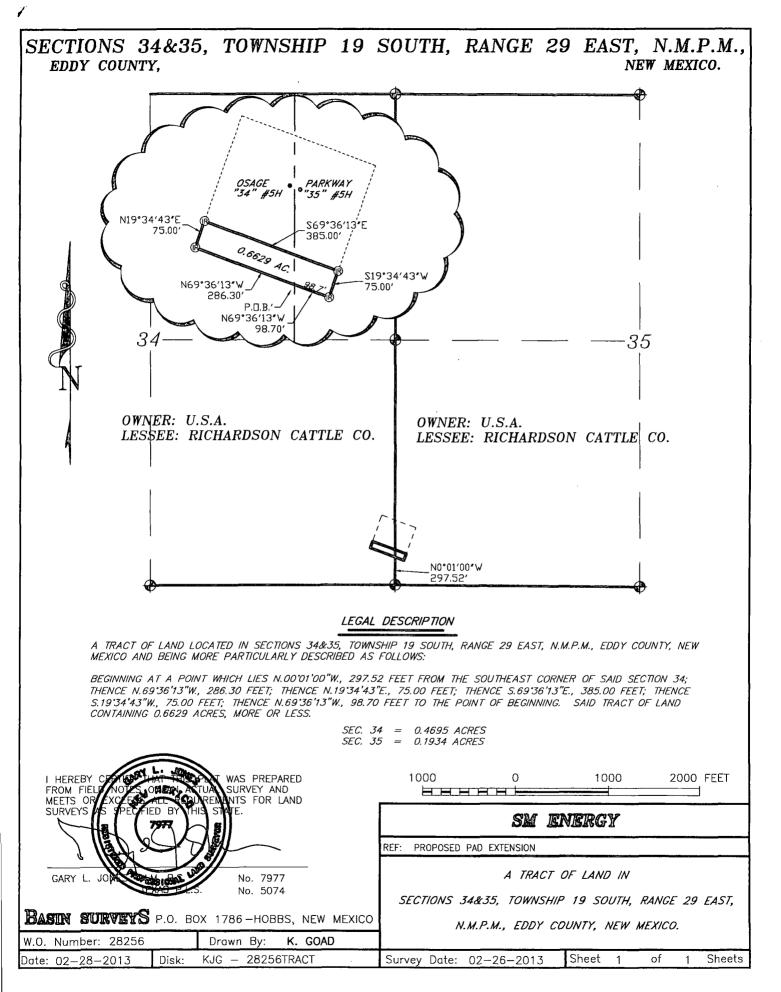
ř.					E	c A - I	3-1117
Form 3160-5 (August 2007) UNITED STATES DEPARTMENT OF THE INTERIOR BUREAU OF LAND MANAGEMENT SUNDRY NOTICES AND REPORTS ON WELLS Do not use this form for proposals to drill or to re-enter an abandoned well. Use form 3160-3 (APD) for such proposals.					FORM APPROVED OMB NO. 1004-0135 Expires: July 31, 2010 5. Lease Serial No. NMNM90807		
					SUBMIT IN TRI	PLICATE - Other instruc	ctions on rev
1. Type of Well Gas Well Other					8. Well Name and No. OSAGE 34 FEDERAL 5H		
2. Name of Operator SM ENERGY COMPANY	Contact: E-Mail: VMARTINE	VICKIE MAR Z@SM-ENER		-	9. API Well No. 30-015-41250		
			. (include area code) 8-1709 1-1701	)	10. Field and Pool, or Exploratory PARKWAY BONE SPRING		
4. Location of Well (Footage, Sec., T., R., M., or Survey Description)					11. County or Parish, and State		
Sec 34 T19S R29E 560FSL 1	3FEL				EDDY COU	JNTY, NM	
12 CHECK APP	ROPRIATE BOX(ES) TO		NATHDE OF				ГА
TYPE OF SUBMISSION							. A
	TYPE OF ACTION       Acidize       Deepen       Production (Start/Resume)       Water Shut-Off					/ater Shut-Off	
X Notice of Intent	Alter Casing		Fracture Treat				Vell Integrity
Subsequent Report	🗖 Casing Repair		w Construction 🔲 Recor			<b>X</b> O Cha	ther nge to Original A
Final Abandonment Notice	<ul> <li>Change Plans</li> <li>Convert to Injection</li> </ul>	🗖 Plug 🗖 Plug	and Abandon Back	Temporarily Abandor Water Disposal		PD	
If the proposal is to deepen directions Attach the Bond under which the won following completion of the involved testing has been completed. Final At determined that the site is ready for fi SM ENERGY IS REQUESTIN TANK BATTERY. PLEASE S	rk will be performed or provide operations. If the operation res- pandonment Notices shall be file inal inspection.)	the Bond No. or sults in a multipl ed only after all n	file with BLM/BIA e completion or reco equirements, includ	A. Required sub completion in a n ling reclamation	sequent reports sha ew interval, a Forn , have been comple	All be filed wi n 3160-4 shal eted, and the DOM TO BL REC MAY	thin 30 days 1 be filed once operator has
14. I hereby certify that the foregoing is	Electronic Submission #2	204895 verifie	by the BLM Wei	Il Information	System		
	Committed to AFMSS for p	processing by		RSON on 04/2	0		
Name(Printed/Typed) VICKIE M			nue ENGINE	EER TECH II			
Signature (Electronic S			Date 04/19/2				
	THIS SPACE FO	R FEDERA	L OR STATE	OFFICE US	SE		
_Approved By Marx	the		Title Asso	e FM	\		Date 4/30/13
Conditions of approver, if any, are attached certify that the applicant holds legal or equivient would entitle the applicant to condu-	itable title to those rights in the	not warrant or subject lease	Office CA	RLSBAD FIE	LD OFFICE		
Title 18 U.S.C. Section 1001 and Title 43 States any false, fictitious or fraudulent s	U.S.C. Section 1212, make it a statements or representations as	crime for any pe to any matter wi	rson knowingly and thin its jurisdiction.	willfully to ma	ke to any departme	ent or agency	of the United

\*\* OPERATOR-SUBMITTED \*\* OPERATOR-SUBMITTED \*\* OPERATOR-SUBMITTED \*\*


· .

1

c

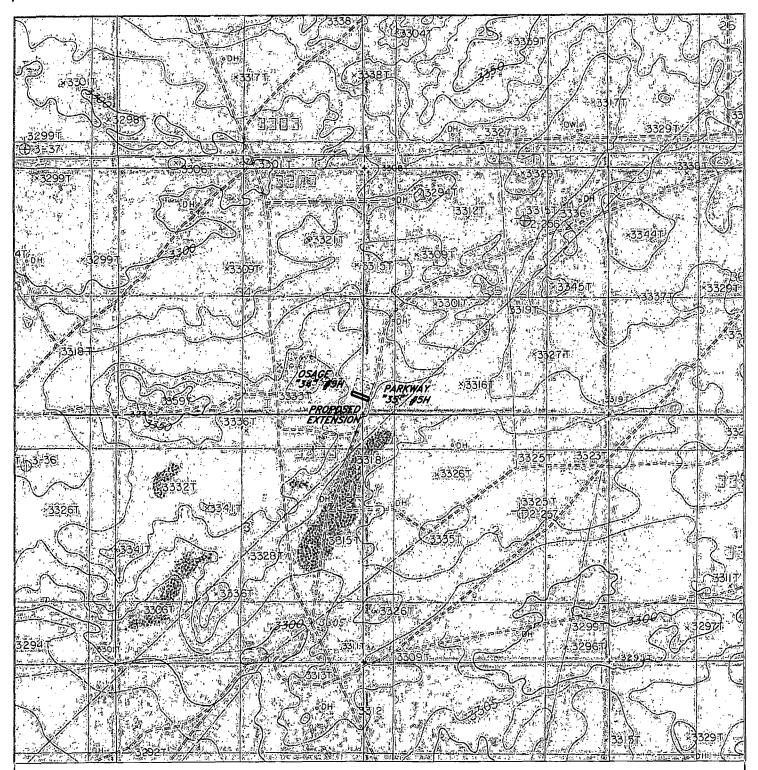


.



PROPOSED PAD EXTENSION OF THE OSAGE 5H & PARKWAY 5H Sections 34&35, Township 19 South, Range 29 East, N.M.P.M., Eddy County, New Mexico.

P.O. Box 1786 1120 N. West County Rd. Hobbs, New Mexico 88241 (575) 393-7316 - Office (575) 392-2206 - Fax basinsurveys.com	W.O. Number: KJG – 28256 Scole: 1" = 1000' YELLOW TINT – USA LAND BLUE TINT – STATE LAND NATURAL COLOR – FEE LAND	SM	ENERGY
--	---	----	--------



PROPOSED PAD EXTENSION OF THE OSAGE 5H & PARKWAY 5H Sections 34&35, Township 19 South, Range 29 East, N.M.P.M., Eddy County, New Mexico.

	SUITVEYS focused on excellerice	P.O. Box 1786	W.O. Number: KJG - 28256 Survey Date: 02-26-2013 Scole: 1" = 2000' Date: 02-28-2013	SM	ENERGY
L	in the olifield			<u> </u>	