Form 3160-5 (August 2007)

ĺ

UNITED STATES DEPARTMENT OF THE INTERIOR BUREAU OF LAND MANAGEMENT

OCD Artesiay

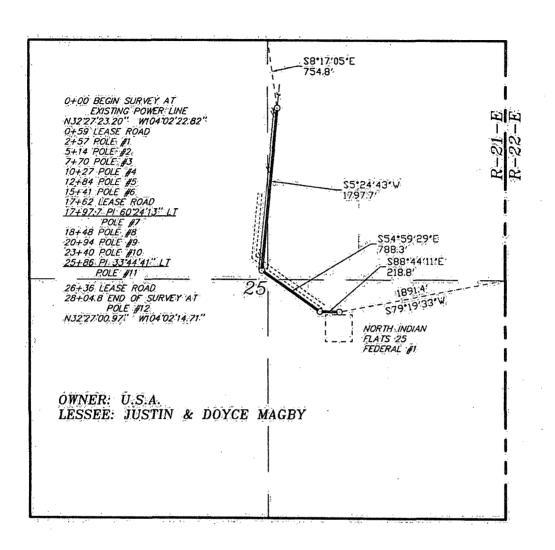
FORM APPROVED OMB NO. 1004-0135

	Expires: July 31, 2010
Lease	Serial No.

SUNDRY NOTICES AND REPORTS ON WELLS

Do not use th abandoned we	Do not use this form for proposals to drill or to re-enter an abandoned well. Use form 3160-3 (APD) for such proposals. 6. If Indian, Allottee or Tribe Name							
SUBMIT IN TRI	PLICATE - Other instruct	ions on rev	erse side.		7. If Unit or CA/Agree	eement, Name	and/or N	0.
Type of Well Gas Well □ Gas Well □ Otl	ner				8. Well Name and No NORTH INDIAN		ED 1	
2. Name of Operator BOPCO, L.P.		9. API Well No. 30-015-37663						
3a. Address 522 W. MERMOD #704 CARLSBAD, NM 88220		3b. Phone No Ph: 575-88 Fx: 575-887		e)	10. Field and Pool, or INDIAN FLATS	Exploratory (DELAWA	RE)	
4. Location of Well (Footage, Sec., T	., R., M., or Survey Description)				11. County or Parish, and State			
Sec 25 T21S R28E 2130FSL 32.449836 N Lat, 104.037419					EDDY COUNT	Y, NM		
12. CHECK APPI	ROPRIATE BOX(ES) TO	INDICATE	NATURE OF	NOTICE, RE	PORT, OR OTHE	R DATA		
TYPE OF SUBMISSION	TYPE OF SUBMISSION TYPE OF ACT							
■ Notice of Intent	☐ Acidize ☐ Dee		pen Produc		on (Start/Resume)	■ Water Shut-Off		lf
	☐ Alter Casing	_	ture Treat	■ Reclama		■ Well Integrity		
☐ Subsequent Report	☐ Casing Repair	_	Construction	□ Recomp		Other		
☐ Final Abandonment Notice	☐ Change Plans	_ ~	and Abandon		rily Abandon			
	☐ Convert to Injection	Plug	Back	■ Water D	isposal			
Bopco,L.P. respectfully reque North Indian Flats 25 Fed #1 to be +/- 2,805' in length, paralle existing power line that servic The route has been previously route.	well pad located in section I existing lease road. The p es the Big Eddy Unit #74 w y arch cleared. A map and	25, T21, R2i proposed povell pad loca survey plat i	3. The proposed wer line will content on section 25 statached show	d power line v nnect from an 5, T21, R28. wing power lin	DES	EIVE 26 2013 ARTES	D	
14. I hereby certify that the foregoing is								
		PCO, L.P., 🛊	ent to the Carlsb	oad	•			
Name(Printed/Typed) DAVID P	Committed to AFMSS for p	rocessing by		E RSON on 06/0 UCTION FOR	•			
Name(France Typea) DAVID F	CONGILL		THE PROD	OCTION FOR	<u> </u>			
Signature (Electronic	Submission)		Date 05/31/2	2013				
	THIS SPACE FO	R FEDERA	L OR STATE	OFFICE US	SE			
/s/George I	MacDoneli		FIELD Title	MANAGER		Jl Date		9 201
Conditions of approval, if any, are attache certify that the applicant holds legal or eq which would entitle the applicant to condu	uitable title to those rights in the s		CARLSBAI	D FIELD OFFI	CE			
Title 18 U.S.C. Section 1001 and Title 43 States any false, fictitious or fraudulent	U.S.C. Section 1212, make it a c statements or representations as t	rime for any pe o any matter w	rson knowingly and thin its jurisdiction	d willfully to ma	ke to any department or	r agency of th	e United	

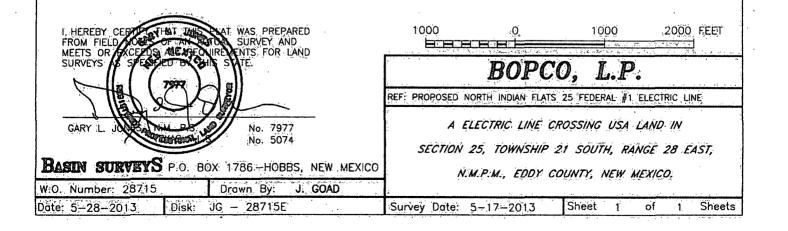
SECTION 25, TOWNSHIP 21 SOUTH, RANGE 28 EAST, N.M.P.M., EDDY COUNTY, NEW MEXICO.

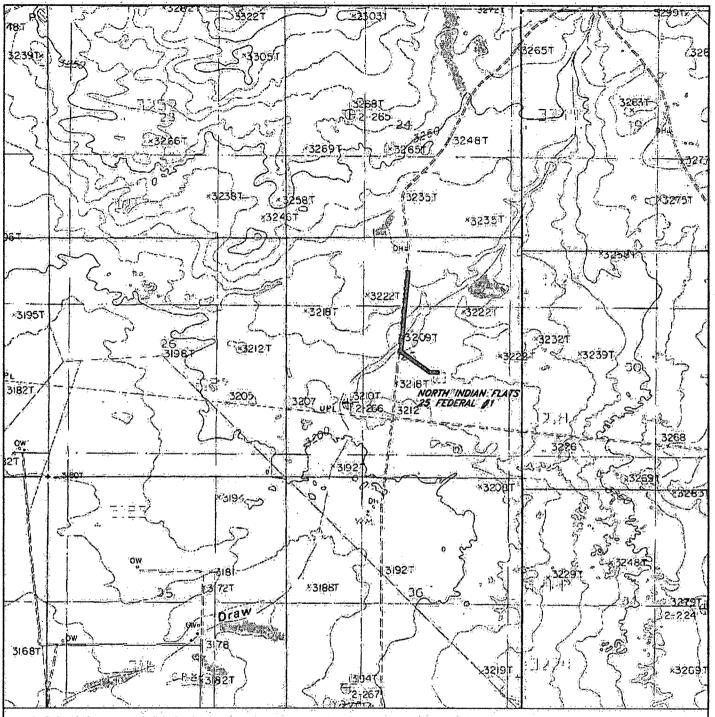


LEGAL DESCRIPTION

À STRIP OF LAND JOIO FEET, WIDE, LOCATED IN SECTION 25, TOWNSHIP 21 SOUTH, RANGE 28 EAST, N.M.P.M., EDDY COUNTY, NEW MEXICO AND BEING 15:0 FEET LEFT AND RIGHT OF THE ABOVE PLATTED CENTERLINE SURVEY.

2804.8 FEET = .0.53 MILES = 169.99 RODS = 1.93 ACRES





PROPOSED NORTH INDIAN FLATS 25 FEDERAL #1 ELECTRIC LINE Section 25, Township 21 South, Range 28 East, N.M.P.M., Eddy County, New Mexico.



P.O. Box 1786 1120 N. West County Rd. Hobbs, New Mexico 88241 (575) 393-7316 - Office (575) 392-2206 - Fax basinsurveys.com

w.o.	Number:	JG -	28715E
Surve	ey Date:	5-17	-2013
Scale	; 1" = 2	000,	
Date:	5-28-	2013	

BOPCO, L.P.