1			OCD Arte	.esia			
	UNITED STATES EPARTMENT OF THE INT UREAU OF LAND MANAGE			ł	OMB NO Expires:	APPROVEI O. 1004-013 July 31, 20	35
SUNDRY	NOTICES AND REPORT	TS ON WE	LLS	,	5. Lease Serial No. NMNM106714		
Do not use this abandoned wel	is form for proposals to dr II. Use form 3160-3 (APD)	rill or to re-e for such pi	enter an roposals.		6. If Indian, Allottee of	r Tribe Nar	ne
	PLICATE - Other instruction	ons on reve	erse side.		7. If Unit or CA/Agree NMNM101361X	<	ie and/or No.
1. Type of Well					8. Well Name and No. ESDU 35		
2. Name of Operator Contact: VICKIE MARTINEZ SM ENERGY E-Mail: VMARTINEZ@SM-ENERGY.COM					9. API Well No. 30-015-41616-0		
3a. Address 3300 N A ST BLDG 7 STE 200 MIDLAND, TX 79705	(include area code) 8-1709 8-1701		10. Field and Pool, or SHUGART		/		
4. Location of Well (Footage, Sec., T.	., R., M., or Survey Description)				11. County or Parish, a		
Sec 24 T18S R31E NWNE 150 32.442376 N Lat, 103.491092			EDDY COUNTY	', NM			
12. CHECK APPF	ROPRIATE BOX(ES) TO I	INDICATE	NATURE OF N	√OTICE, R	EPORT, OR OTHE	R DATA	
TYPE OF SUBMISSION			TYPE OF	F ACTION			
□ Notice of Intent	C Acidize	🗖 Deep	•		ction (Start/Resume)	_	ter Shut-Off
Subsequent Report	Alter Casing	-	ture Treat	🗖 Reclam		_	ll Integrity
	Casing Repair	—	Construction	Recomp		🛛 Othe Drilling	er ng Operations
Final Abandonment Notice	 Change Plans Convert to Injection 	🗖 Plug		U Water I			
13. Describe Proposed or Completed Ope If the proposal is to deepen directiona Attach the Bond under which the wor following completion of the involved testing has been completed. Final Ab determined that the site is ready for final for the involved that the site is ready for final for the site is ready for	ally or recomplete horizontally, gi- ork will be performed or provide th d operations. If the operation resul- bandonment Notices shall be filed	give subsurface le the Bond No. on ults in a multiple	locations and measur in file with BLM/BIA. e completion or record	ured and true vo A. Required su ompletion in a	vertical depths of all pertin ubsequent reports shall be a new interval, a Form 316	nent marker e filed within 60-4 shall be	rs and zones. in 30 days be filed once
9/20/13 SPUD WELL @ 06:00	• •						
9/21/13 TD'ED 12 1/4" HOLE;	; RAN 8 5/8" 24# J-55 CSG			MT TO OUD			1911 1911
9/22/13 TESTED BOPE 3000 CHARTS ATTACHED.	# & ANNULAR TO 1500#. ⁻	TESTED CA	\SING TO 1500#	# FOR 30 N	AINUTES. HELDIOK	REC	EIVED
9/26/13 TD/ED 7 7/8" HOLE							1 9 2013
9/27/13 RAN 5 ?? 15.50# J-55 & 280 SX CLASS C (TAIL) 13	5 CSG; SET @ 5,512 FT; C 3.2 PPG, 1.35 YIELD & CIF	CMT W/600 9 C 186 SX C	SX 50/50 POZM ;MT TO SURFA(l (LEAD) 12 CE	2 PPG, 1,97 YIELD		
				·	1 871	MUUL	D ARTESIA
14. I hereby certify that the foregoing is	Electronic Submission #22	/IENERGY, sje	ent to the Carlsba	bad			
Name (Printed/Typed) VICKIE M.		Sing by		IEER TECH	A 1)	111910
			1	·····	Accepter	d for N	cord
Signature (Electronic S	Submission)		Date 10/24/20		NN	MOCD	
	THIS SPACE FOR	R FEDERA			JSE		
Approved By_ACCEPT	ED		JAMES A A TitleSUPERVIS			D	Date 11/17/2013
Conditions of approval, if any, are attached. Approval of this notice does not warrant or certify that the applicant holds legal or equitable title to those rights in the subject lease which would entitle the applicant to conduct operations thereon.			Office Carlsbac	ıd			-
Title 18 U.S.C. Section 1001 and Title 43 States any false, fictitious or fraudulent	U.S.C. Section 1212, make it a cr statements or representations as t	rime for any pe to any matter w	rson knowingly and ithin its jurisdiction.	l willfully to n	nake to any department or	r agency of	the United
** BLM REV	/ISED ** BLM REVISED	** BLM RF	EVISED ** BLM	M REVISE	D ** BLM REVISE	.D **	

1

Additional data for EC transaction #224322 that would not fit on the form

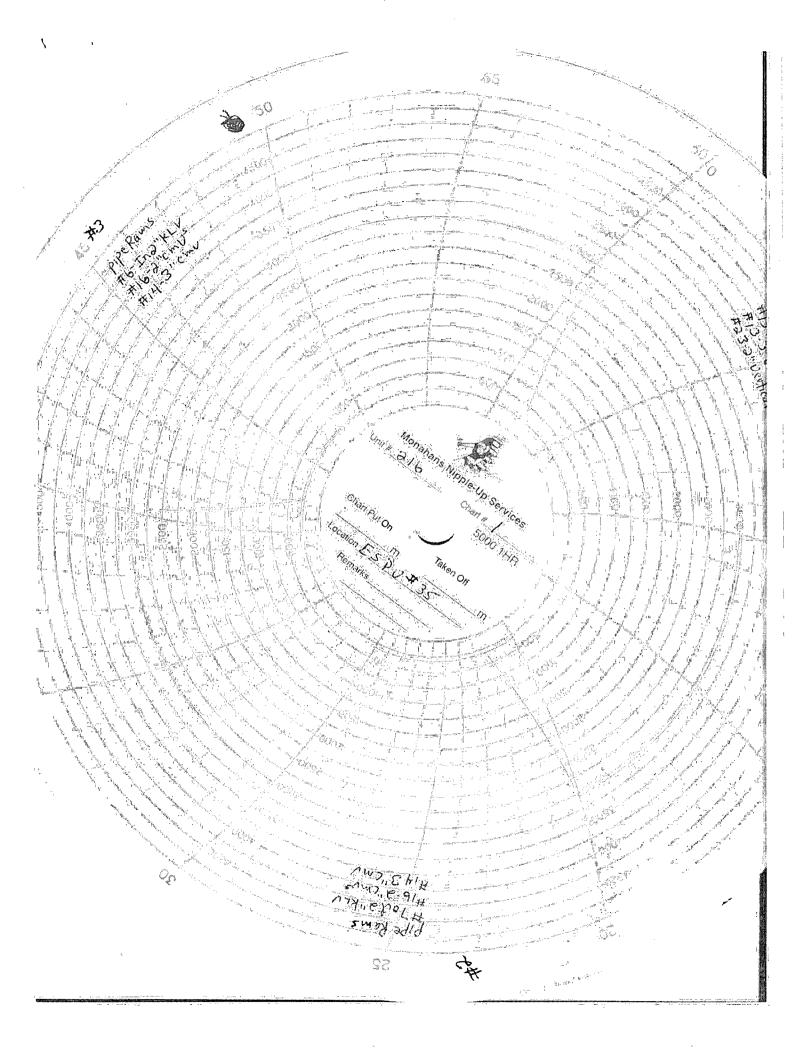
ŝ,

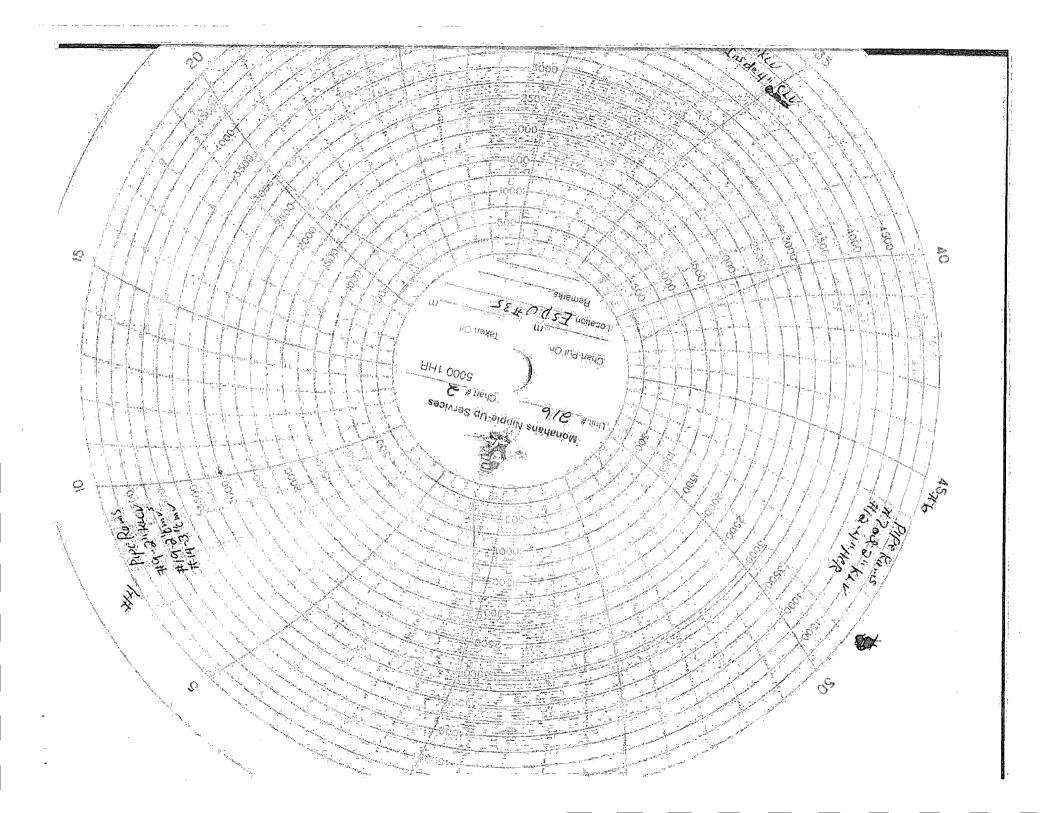
,


٠

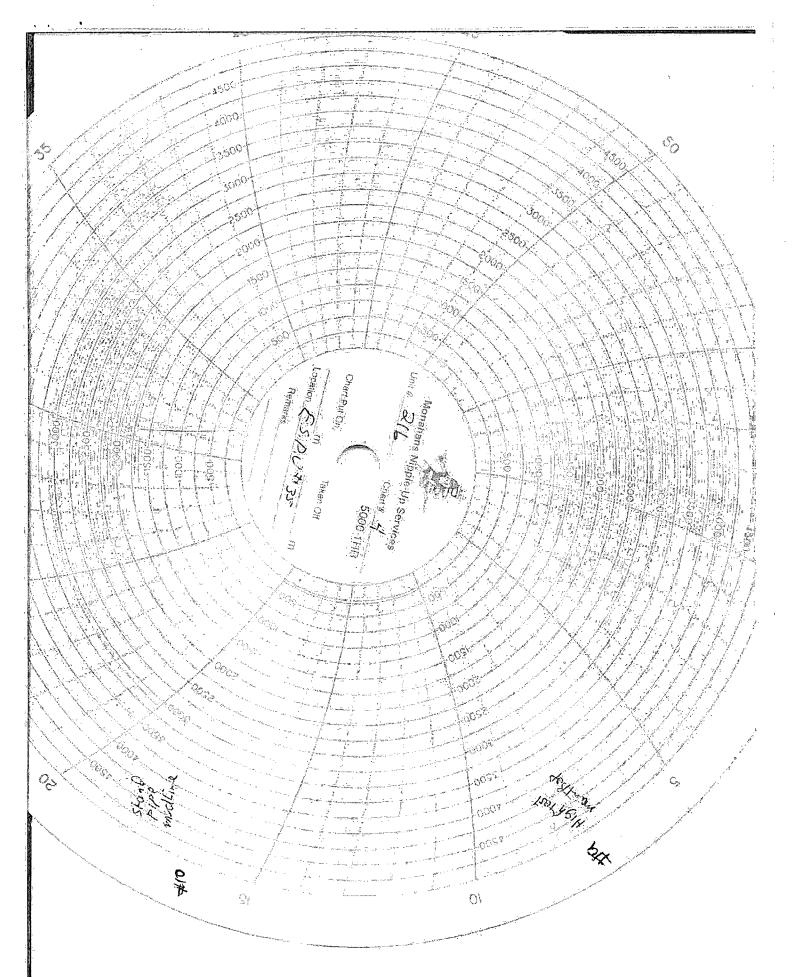
32. Additional remarks, continued

9/28/13 RIG RELEASE @ 06:00









.

