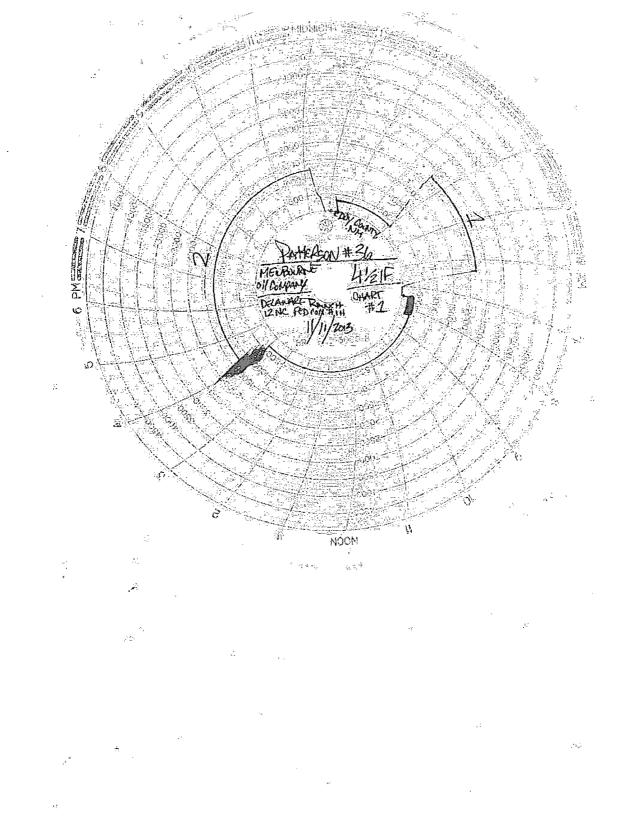
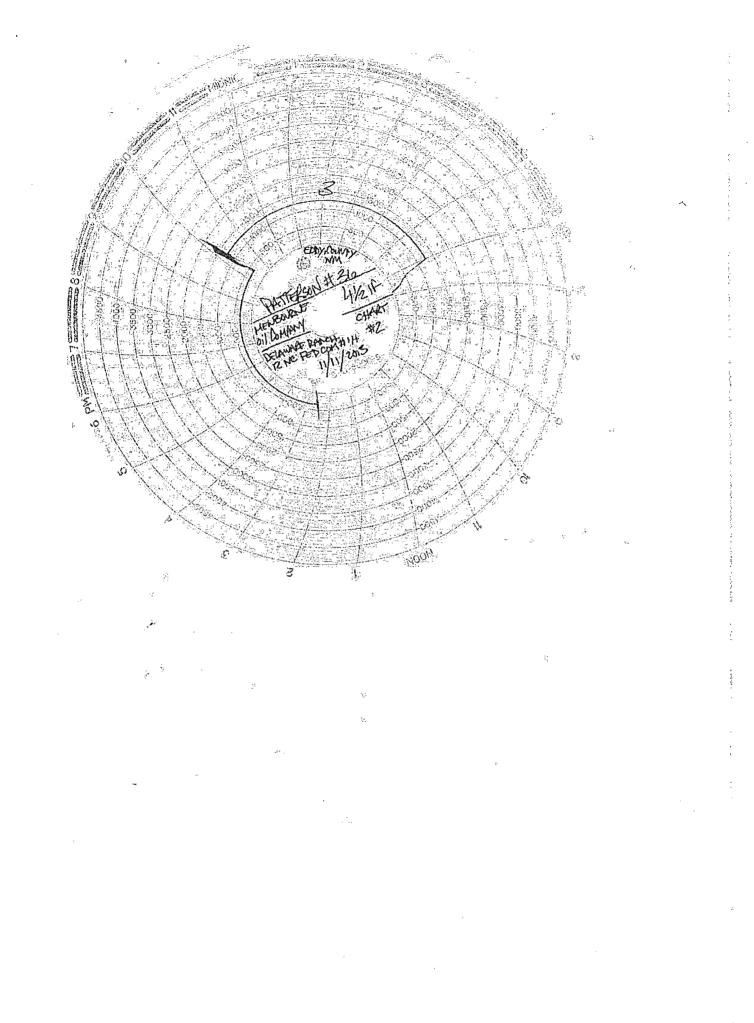
CAugust 2307) DEPARTMENT OF THE INSERTIOR REVEAL THE INT OF THE INSERTIOR REVEAL THE INT OF THE INSERTION SUBMIT IN TRIPLICATE - Other Instructions on reverse side. SUBMIT IN TRIPLICATE - Other instructions on reverse side. SUBMIT IN TRIPLICATE - Other	•			OCD Art	esia		
BUREAU OF LAND MANAGEMENT SUNDRY NOTICES AND REPORTS ON WELLS Do not use this form for proposals to drill or to re-enter an abandreed well. Use from 316-04 (2019) or subtome proposals. Tings on XMM 115707 Tindian, Allatte or Tribe Name SUBMIT IN TRIPLICATE - Other instructions on reverse side. Tings on XMM 115707 Tindian, Allatte or Tribe Name Monte Of Well Do not use this form for proposals to drill or to re-enter an abandreed well. Tings on XMM 115707 Tings on XMM 115	Form 3160-5 (August 2007)					OMB N	O. 1004-0135
Do not use this form for proposes to drill or to re-enter an abandoned well. Use form 316-5 (APD) for such proposes. 6. If Indus, Allette or Tribe Name SUBMIT IN TRIPLICATE - Other instructions on reverse side. 7. If Unit or CAAgreement, Name and/or No. 1. Type of Well 8. Well Yous and No. Boh Well _ Ges Well _ Other 8. Well Yous and No. Deck Well _ Ges Well _ Other 9. API Volt No. Met VeOUNNE OIL COMPANY _ E-Mail jointan@metwounce com 9. API Volt No. Met VeOUNNE OIL COMPANY _ E-Mail jointa@metwounce com 9. API Volt No. No. Address 10. Type of Well / Ges Well _ Other 11. Creating the Try Pool X1 No. Address 11. Creating the top of the Try Pool X1 20.0115-41179-00X1 No. Address 11. Creating the top of the Try Pool X1 20.0115-41179-00X1 No. Address 11. Creating the top of to		BUREAU OF LAND MANA	AGEMENT			5. Lease Serial No.	July 31, 2010
abandoned well. Use form 3160-3 (APD) for such proposals. C	Do not u	se this form for proposals to	o drill or to re	-enter an			77 11 . N.I
Source of neuron Source of neuron Source of neuro	abandone	ed well. Use form 3160-3 (AF	PD) for such p	proposals.		6. If Indian, Allottee o	ir Tribe Name
Boil Well Case of Comparison DELAWARE RANCH 12 NC FED COM 14 2. New Of Operation 30. Address 9. ATI Well No. 3a. Address DELAWARE RANCH 12 NC FED COM 14 30. OHAVER RANCH 12 NC FED COM 14 3a. Address DELAWARE RANCH 12 NC FED COM 14 30. OHAVER RANCH 12 NC FED COM 14 3b. Address DELAWARE RANCH 12 NC FED COM 14 30. OHAVER RANCH 12 NC FED COM 14 3b. Address DELAWARE RANCH 12 NC FED COM 14 30. OHAVER RANCH 12 NC FED COM 14 3c. Address DELAWARE RANCH 12 NC FED COM 14 30. OHAVER RANCH 12 NC FED COM 14 3c. Address DELAWARE RANCH 12 NC FED COM 14 30. OHAVER RANCH 12 NC FED COM 14 3c. Address DELAWARE RANCH 12 NC FED COM 14 School Exploratory 3c. Address DELAWARE RANCH 12 NC FED COM 14 School Exploratory 3c. Address DECAMARE RANCH 12 NC FED COM 14 EDDY COUNTY, NM 3c. Address DECAMARE RANCH 12 NC FED COM 14 EDDY COUNTY, NM 3c. Address Decamare Provide Not Notice 12 Notice Of Intent Acidize Decepen Production (Start/Resume) Water Start School Notice Noti	SUBMIT II	N TRIPLICATE - Other instru	ictions on rev	erse side.		7. If Unit or CA/Agree	ement, Name and/or No.
MEWBOURNE OIL COMPANY E-Mail: jathan@mewbourne.com 30.01457119-00-X1 3a. Address 13. Fred and Peol OS 10. Fred and Peol OS 3a. Address 13. Free No. (notive area cock) Ph:: 575-337-6252 10. Fred and Peol OS 4. Location of Woll (Fromes, Sec. T. R. M. or Survey Description) 11. County or Parith, and State Sec. 12 726S R285 ESEW 0150FSL 2100FWL EDDY COUNTY, NM 20.03100 N Lat. 104.042064 W Lon TYPE OF ACTION II. County or Parith, and State EDDY COUNTY, NM 20.03100 N Lat. 104.042064 W Lon TYPE OF ACTION II. States and Report Acidizz Decenen Production (Start/Resume) Water Shut-Off II. States and Report Casing Repair New Construction Recomplete Woll Promotily Abandon II. Beach Convert to Injection Plug and Abandon Temponily Abandon Well Pipug and Abandon II. Beach Convert to Injection Plug and Abandon Temponily Abandon Well Pipug and Abandon II. Proposed or Complete Norther propertion (Castry start all perimet matures and anons. The antige decent root will be perimen to the originate and measure	••	Other					
HOBBS, NM 88241 Ph: 575-393-5905 RED BLUFF 4 Location of Well (Fourge, Sec. T. R. M. or Survey Description) 11. County or Parish, and State Sec. 12 726S R28E SESW 0150FSL 2100FWL. 11. County or Parish, and State 20.30103 N Lat, 104 4/2004 W Lon EDDY COUNTY, NM 12. CHECK APPROPRIATE BOX(ES) TO INDICATE NATURE OF NOTICE, REPORT, OR OTHER DATA TYPE OF SUBMISSION TYPE OF ACTION Subsequent Report Actidize Deepen Final Abandonment Notice Casing Repirit New Construction B Subsequent Report Change Plans Plug and Abandon Temporarily Abandon 13. Describe Proposed or Completed Operation (cfearly state all perintent dealits, including estimated starting date of any proposed work and approximate duration thereof. Well Spud 14. Describe Proposed or Completed Operation (Sective state all perintent dealits, including reclamated, starting date of any proposed and owns and approximate duration thereof. Well Spud 15. Describe Proposed or Completed Operation (Sective state all perintent dealits, including reclamated, starting date of any proposed and owns and approximate duration thereof. Well Spud 16. Dependent of the include of provide infield only after all requirements, including reclamation, have been completed, and the operator has determined that be rise ready for flaat on the only field Mellin formation system 17. Dependent	2. Name of Operator MEWBOURNE OIL COM	Contact: MPANY E-Mail: jlathan@r					00-X1
4. Location of Well (Footoge, Sec. T. R. M. or Survey Description) Sec 12 T26S R26E SESW 0150FSL 2100FWL 32.03013 N Lat, 104.042064 W Lon 12. CHECK APPROPRIATE BOX(ES) TO INDICATE NATURE OF NOTICE, REPORT, OR OTHER DATA TYPE OF SUBMISSION 12. CHECK APPROPRIATE BOX(ES) TO INDICATE NATURE OF NOTICE, REPORT, OR OTHER DATA TYPE OF SUBMISSION 13. Notice of Intent Additize Casing Repair Recentration Casi			Ph: 575-39	3-5905			Exploratory
Sec 12 T26S R28E SESW 0150FSL 2100FWL 32.030103 N Lat, 104 042084 W Lon I. CHECK APPROPRIATE BOX(ES) TO INDICATE NATURE OF NOTICE, REPORT, OR OTHER DATA TYPE OF SUBMISSION I. CHECK APPROPRIATE BOX(ES) TO INDICATE NATURE OF NOTICE, REPORT, OR OTHER DATA TYPE OF SUBMISSION I. CHECK APPROPRIATE BOX(ES) TO INDICATE NATURE OF NOTICE, REPORT, OR OTHER DATA TYPE OF SUBMISSION I. CHECK APPROPRIATE BOX(ES) TO INDICATE NATURE OF NOTICE, REPORT, OR OTHER DATA TYPE OF SUBMISSION I. CHECK APPROPRIATE BOX(ES) TO INDICATE NATURE OF NOTICE, REPORT, OR OTHER DATA TYPE OF SUBMISSION I. CHECK APPROPRIATE BOX(ES) TO INDICATE NATURE OF NOTICE, REPORT, OR OTHER DATA TYPE OF SUBMISSION I. CHECK APPROPRIATE BOX(ES) TO INDICATE NATURE OF NOTICE, REPORT, OR OTHER DATA TYPE OF SUBMISSION I. CHECK APPROPRIATE BOX(ES) TO INDICATE NATURE OF NOTICE, REPORT, OR OTHER DATA TYPE OF SUBMISSION I. CHECK APPROPRIATE BOX(ES) TO INDICATE NATURE OF NOTICE, REPORT, OR OTHER DATA TYPE OF SUBMISSION I. CHECK APPROPRIATE BOX(ES) TO INDICATE NATURE OF NOTICE, REPORT, OR OTHER DATA TYPE OF SUBMISSION I. Charage Plans Convert to Injection Charage Plans I. Deg Repair I. Charage Plans I. Deg Repair I. Check Associated to the Intervention Representation of the Intervention of Recomplete Intervention Recompletion of the Intervention of Recomplete Intervention I. Deg Store the Intervention of Recomplete Intervention III Intervention I. Deg Store to 200 Pharmater and and the Intervention III Intervention I. Deg Store to 200 Pharmater and and the Intervention III Intervention I. Deg Store to 200 Pharmater and and the Intervention III INTERVENTION I. Deg Store to 200 Pharmater and and the Intervention III Intervention I. Deg Store to 200 Pharmater and and the Intervention III Intervention I. Deg Store to 200 Pharmater and and the Intervention III INTERVENTION I. Deg Store to 200 Pharmater and and the Intervention III Intervention I. Deg Store the and Store to 200 Pharmater ANDE INTERVENTION IN INTERVENTION I. Deg Store Pharma		Sec. T. R. M. or Survey Descriptio		7-6252		11 County or Parish	and State
TYPE OF SUBMISSION TYPE OF ACTION Image: Subsequent Report Acidize Deepen Production (Start/Resume) Water Shut-Off Subsequent Report Casing Repair New Construction Recomplete Other Well Subsequent Report Clauge Plans Plug and Abandon Temporarily Abandon Comparity Abandon 13. Describe Proposed or Completed Operation (clearly state all pertinent dealits, including estimated starting due of any proposed work and approximate duration thereof. If the proposal is to deepen directionally or recomplete bortonality give subsurface locations and measured and two virtual depths of all pertinent markers and zones. The proposed work and approximate duration thereof. If the proposed or Completed Operation (Clearly state all pertinent dealits, including estimated starting due of any proposed work and approximate duration thereof. If the proposed of final inspection.) 11.09/13 Spud 17 1/2" hole. TD hole @ 570'. Ran 570' of 13 3/8" 48# H40 ST&C csg. Cemented with 250 stx EconocCem HLC wided(tives. Mixed @ 12.5 #/g w/2.12 yd. Tail w/200 stx HalCem C w/1% Cacl2. Mixed @ 12.5 #/g w/2.12 yd. Tail w/200 stx HalCem C w/1% Cacl2. Mixed @ 12.5 #/g w/2.12 yd. Tail w/200 stx HalCem C w/1% Cacl2. Mixed @ 12.5 #/g w/2.12 yd. Tail w/200 pertinent. Chart & schematic attached. Bonds on file: NM1693 nationwide & NMB000919 Coescile Cert record NN10CCD APTESIA I.4. Hereby centify that the foregoing is true and correct. Electronic Submission f222552 verified by the BLM Well Information System For MEWBUURNE OIL COMPANY, sent to the CartSbad	Sec 12 T26S R28E SES	W 0150FSL 2100FWL	<i>''y</i>				
□ Notice of Intent □ Acidize □ Deepen □ Production (Start/Resume) □ Water Shut-Off □ Subsequent Report □ Casing Repair □ New Construction □ Recomplete Well Integrity □ Final Abandonment Notice □ Change Plans □ Plug and Abandon □ Temporarity Abandon □ Well Spud 13. Describe Proposed or Completed Operation (clearly state all pertinent details, including estimated starting date of any proposed work and approximate duration thereof. If the proposal y to deepen directionally or recomplete horizontally, give subsurface locations and measured and three vertical depths of all pertinent mathers and zones. 13. Describe Proposed or Completed Operation (clearly state all pertinent details, including estimated starting date of any proposed work and approximate duration thereof. If the proposal for the depend or all pertinent mathers and zones. 14. Describe Proposed or Completed Final Abandonnen. Notices shall be filed only after all requirements, including reclamation, have been completed, and the operator has ditterment ant the site is reaction. 11/09/13 Spud 17 1/2" hole. TD hole @ 570". Ran 570" of 13 3/8" 48# H40 ST&C csg. Cemented with 250 sks EconoCem HLC wradditives. Mixed @ 12.5 #fg wiz 12 yd. Tail wr200 sks Halcem C w/1% Cacl2. Mixed @ 14.5 #fg wiz 2.1 2 yd. Tail wr200 sks Halcem C w/1% Cacl2. Mixed @ 14.5 #fg wiz 2.1 2 yd. Tail wr200 sks Halcem C w/1% Cacl2. Mixed @ 12.5 #fg wiz 2.1 2 yd. Tail wr200 sks Halcem C w/1% Cacl2. Mixed Dor X. Circ 145 sks of cement to pit.	12. CHECK	APPROPRIATE BOX(ES) T	O INDICATE	NATURE OF N	NOTICE, RI	EPORT, OR OTHEI	R DATA
Notice of Intent Online of Intent Online of Intent Online of Intent Subsequent Report Casing Repair New Construction Recomplete Other Final Abandonment Notice Change Plans Plug and Abandon Temporarily Abandon 13. Describe Proposed or Complete Operation (clearly state all perinent details, including estimated starting date of any proposed work and approximate duration thereof. If the proposal is to depen directionally or ecomplete horizontally, give subsurface locations and measured and ture vertical deptils of all pertinent markers and zones. Attach the Bond Moor which work will be performed or provide the Bond No. on file with BMAR. Acquired subsequent reports shall be filed one determined that the site is ready for final inspections. If the operation results in a multiple completion or recompletion or recompletion are a new interval, a form 3160-4 shall be filed one determined that the site is ready for final inspections. 11/109/13 Spud 17 1/2* hole. TO hole @ 570°. Ran 570° of 13 3/8° 48# H40 ST&C csg. Cemented with 250 sks EconoCem HLC wiadditives. Mixed @ 12.5 #/g w/2.12 yd. Tail w/200 sks HalCem C wi1% CaCl2. Mixed @ 14.8#/g w/1.3 4/4.9 L Plug down @ 6.00 PM 11/10/13. At:30 PM. 11/11/13, tested csg & BOPE to 1250# for 30 minutes, held OK. Circ 145 sks of cement to pit. Chart & schematic attached. Enertonic mission #228820 verified by the BLM well to the Carlsbad Domission Date 12/04/2013 Name (PrintedTyped) JACKIE LATHAN Title AUTHORIZED REPRESENTATIVE Signature (Electronic Submission)	TYPE OF SUBMISSION	I		TYPE OF	FACTION		
Casing Repair Convert to Injection Convert to Injectin Convert to Injection Convert to Injection C	□ Notice of Intent	_		-		,	
Charle Prans Charle Prans Charle Prans Charle Proposed or Completed Operation (clearly state all pertinent details, including estimated starting date of any proposed work and approximate duration thereof. If the proposal is to deepen directionally, give subsurface locations and measured and true vertical depths of all pertinent markers and zones. Attach the Bond work which the work will be performed or provide the Bond No. on file will BL/MBA. Required and true vertical depths of all pertinent markers and zones. Attach the Bend completed operation (clearly state all pertinent details, including estimated starting date of any proposed work and approximate duration thereof. If the proposal is to deepen directionally, give subsurface locations and measured and true vertical depths of all pertinent markers and zones. Attach the Bond work which the work will be performed or provide the Bond No. on file will BL/MBA. Required subsequent reports shall be filed one testing has been completed. Final Asandomment Notices shall be filed only after all requirements, including reclamation, have been completed, and the operator has determined that the site is ready for final impection.) 11/09/13 Spud 17 1/2" hole. To hole @ 570". Ran 570" of 13 3/8" 48# H40 ST&C csg. Cemented with 250 sks EconoCem HLC wladdifives. Mixed @ 12.5 #/g w/2.12 yd. Tail w/200 sks HalCem C w/1% CaCl2. Mixed @ 14.8#/g w/1.34 yd. Plug down @ 6:00 PM 11/10/13. At 4:30 PM. 11/11/13, tested csg & BOPE to 1250# for 30 minutes, held OK. Circ 145 sks of cement to pit. Chart & schematic attached. Bonds on file: NM1693 nationwide & NMB000919 Accespted tor. NM3/SCD Dec 1.7 2013 IA. I hereby certify that the foregoing is true and correct. Electronic Submission #228882 verified by the BLM Well Information System For MEMSOURNE OLI. COMPANY, sent to the Carlsbad Committed to AFM85 for processing by JOHWY DICKERSOM on 12/12/2013 (14JLD1718SE) Name (Primted/Typed) JACKIE LATHAN Tule AUTHORIZED REPRESENTATIVE Signature (Electronic Submission) Date 12/04/2013 THIS SP	🛛 Subsequent Report	· · · · · ·	-		_		☑ Other
If the proposal is to deepen directionally or recomplete horizontally, give subsurface locations and measured and true vertical depths of all pertinent markers and zones. Attach the Bond under which the work will be performed on provide the Bond No. on file with BLM/BLA. Required subsequent performs all be filed once testing has been completed. Final Abandoment Notices Shall be filed only after all requirements, including reclamation, have been completed, and the operator has determined that the site is ready for final inspection.) 11/09/13 Spud 17 1/2" hole. TD hole @ 570. Ran 570' of 13 3/8" 48# H40 ST&C csg. Cemented with 250 sks EconoCem HLC widdfittes. Mixed @ 12.5 #fig wi2.12 yd. Tail wi200 sks HalCem C wilf% CaCl2. Mixed @ 14.8#fig wi1.34 yd. Plug down @ 6:00 PM 11/10/13. At 4:30 P.M. 11/11/13, tested csg & BOPE to 1250# for 30 minutes, held OK. Circ 145 sks of cement to pit. Chart & schematic attached. Bonds on file: NM1693 nationwide & NMB000919 Accesptiect for record NN13CD Dial 7//3 14. Thereby certify that the foregoing is true and correct. Electronic Submission #228582 verified by the BLM Well Information System For MEWBOURNE OIL COMPANY. sent to the Carlsbad Committed to AFMSS for processing by JOHNY DICKERSON on 12/12/2013 (14JLD1718EE) Name (Printed/Typed) JACKIE LATHAN Tuite AUTHORIZED REPRESENTATIVE Signature (Electronic Submission) Date 12/04/2013 THIS SPACE FOR FEDERAL OR STATE OFFICE USE Approved By Accesptiect field on state for any person knowingly and willfully to make to any department or agency of the United Office Carlsbad The target of approval, if any, are attached. Approval of this notice does not warrant or exiting that the applicant to conduct operations there on the subject lease Office Carlsbad The RUSC. Section 101 and Title 43 US.C. Section 1212, make it a crime for any person knowingly and willfully to make to any department or agency of the United	Final Abandonment Not			-		2	Well Spud
250 sks EconoCem HLC wladditives. Mixed @ 12.5 #/g w/2.12 yd. Tail w/200 sks HaiCem C w/1% CaCl2. Mixed @ 14.8#/g w/1.34 yd. Plug down @ 6:00 PM 11/10/13. At 4:30 P.M. 11/11/13, tested csg & BOPE to 1250# for 30 minutes, held OK. Circ 145 sks of cement to pit. Chart & schematic attached. Bonds on file: NM1693 nationwide & NMB000919 Accespiect fcr record NNIOCD ACCESPIECT fcr record NNIOCD ACCESPIECT fcr record NNIOCD ARTESIA 14. I hereby certify that the foregoing is true and correct Electronic Submission #228582 verified by the BLM Well Information System For MEWBOURNE OIL COMPANY, sent to the Carlsbad Committed to AFMSS for processing by JOHNY DICKERSON on 12/12/2013 (14JLD1718SE) Name (Printed/Typed) JACKIE LATHAN Title AUTHORIZED REPRESENTATIVE Signature (Electronic Submission) Date 12/04/2013 THIS SPACE FOR FEDERAL OR STATE OFFICE USE Approved By ACCEPTED Conditions of approval of this notice does not warrant or certify that the applicant holds legal or equitable title to those rights in the subject lease Approved By ACCEPTED Title 8 U.S.C. Section 101 and Title 43 U.S.C. Section 1212, make it a crime for any person knowingly and willfully to make to any department or agency of the United	If the proposal is to deepen di Attach the Bond under which following completion of the in testing has been completed. F	rectionally or recomplete horizontally the work will be performed or provid nvolved operations. If the operation r Final Abandonment Notices shall be f	y, give subsurface le the Bond No. o results in a multip	locations and measu n file with BLM/BIA le completion or reco	Required sub mpletion in a	ertical depths of all pertin bsequent reports shall be new interval, a Form 316	ent markers and zones. filed within 30 days 0-4 shall be filed once
Bonds on file: NM1693 nationwide & NMB000919 Acceptied for record NM1CCD DEC 17 2013 NMOCD ARTESIA N	250 sks EconoCem HLC Mixed @ 14.8#/g w/1.34	C w/additives. Mixed @ 12.5 # 4 vd. Plug down @ 6:00 PM 11	/g w/2.12 yd. 1 1/10/13. At 4:3	ail w/200 sks Ha	alCem C w/1	1% CaCl2. & BOPE	OFIVED
Id / 7 //3 Id / 7 / /3 Id / 7 //3 Id / 7 / /3 I	Chart & schematic attac	hed.					DEC 17 2013
Id / 7 //3 Id / 100 //2013 (14JLD1718SE) Name (Printed/Typed) JACKIE LATHAN Title AUTHORIZED REPRESENTATIVE JAMES A AMOS Title SUPERVISOR EPS Date 12/15/2013 Conditions of approval, if any, are attached. Approval of this notice does not warrant or certify that the applicant holds legal or equitable title to those rights in the subject lease which would entitle the app	Bonds on file: NM1693 r	nationwide & NMB000919	AC	spied for is	cord		OCD ARTESIA
14. I hereby certify that the foregoing is true and correct. Electronic Submission #228582 verified by the BLM Well Information System For MEWBOURNE OIL COMPANY, sent to the Carlsbad Committed to AFMSS for processing by JOHNNY DICKERSON on 12/12/2013 (14JLD1718SE) Name (Printed/Typed) JACKIE LATHAN Signature (Electronic Submission) Date 12/04/2013 THIS SPACE FOR FEDERAL OR STATE OFFICE USE Approved By ACCEPTED Approved By JAMES A AMOS TitleSUPERVISOR EPS Date 12/15/2013				NMOCD	1,2	A 91.11	
Committed to AFMSS for processing by JOHNNY DICKERSON on 12/12/2013 (14JLD1718SE) Name (Printed/Typed) JACKIE LATHAN Title AUTHORIZED REPRESENTATIVE Signature (Electronic Submission) Date 12/04/2013 THIS SPACE FOR FEDERAL OR STATE OFFICE USE Approved By ACCEPTED JAMES A AMOS Title SUPERVISOR EPS Date 12/15/2013 Conditions of approval, if any, are attached. Approval of this notice does not warrant or certify that the applicant holds legal or equitable title to those rights in the subject lease which would entitle the applicant to conduct operations thereon. Office Carlsbad Office Carlsbad Title 18 U.S.C. Section 1001 and Title 43 U.S.C. Section 1212, make it a crime for any person knowingly and willfully to make to any department or agency of the United	14. I hereby certify that the foreg	Electronic Submission	#228582 verifie	d by the BLM We	I Information	n System	
Signature (Electronic Submission) Date 12/04/2013 THIS SPACE FOR FEDERAL OR STATE OFFICE USE Approved By ACCEPTED JAMES A AMOS Title SUPERVISOR EPS Conditions of approval, if any, are attached. Approval of this notice does not warrant or certify that the applicant holds legal or equitable title to those rights in the subject lease which would entitle the applicant to conduct operations thereon. Office Carlsbad Title 18 U.S.C. Section 1001 and Title 43 U.S.C. Section 1212, make it a crime for any person knowingly and willfully to make to any department or agency of the United		Committed to AFMSS for proce	SSING BY JOHN	NY DIČKERSON (on 12/12/201		
THIS SPACE FOR FEDERAL OR STATE OFFICE USE JAMES A AMOS Title SUPERVISOR EPS Date 12/15/2013 Conditions of approval, if any, are attached. Approval of this notice does not warrant or certify that the applicant holds legal or equitable title to those rights in the subject lease which would entitle the applicant to conduct operations thereon. Office Carlsbad Title 18 U.S.C. Section 1001 and Title 43 U.S.C. Section 1212, make it a crime for any person knowingly and willfully to make to any department or agency of the United	Name (Printed/Typed) JAC	KIE LATHAN		Title AUTHO	RIZED REF	PRESENTATIVE	
Approved By ACCEPTED JAMES A AMOS TitleSUPERVISOR EPS Date 12/15/2013 Conditions of approval, if any, are attached. Approval of this notice does not warrant or certify that the applicant holds legal or equitable title to those rights in the subject lease which would entitle the applicant to conduct operations thereon. Office Carlsbad Title 18 U.S.C. Section 1001 and Title 43 U.S.C. Section 1212, make it a crime for any person knowingly and willfully to make to any department or agency of the United	Signature (Elec	etronic Submission)		Date 12/04/2	013		
Approved By ACCEPTED TitleSUPERVISOR EPS Date 12/15/2013 Conditions of approval, if any, are attached. Approval of this notice does not warrant or certify that the applicant holds legal or equitable title to those rights in the subject lease which would entitle the applicant to conduct operations thereon. Office Carlsbad Title 18 U.S.C. Section 1001 and Title 43 U.S.C. Section 1212, make it a crime for any person knowingly and willfully to make to any department or agency of the United		THIS SPACE F	OR FEDER	AL OR STATE	OFFICE U	SE	
certify that the applicant holds legal or equitable title to those rights in the subject lease which would entitle the applicant to conduct operations thereon. Office Carlsbad Title 18 U.S.C. Section 1001 and Title 43 U.S.C. Section 1212, make it a crime for any person knowingly and willfully to make to any department or agency of the United	_Approved By_ACCE	PTED					Date 12/15/2013
	certify that the applicant holds lega	al or equitable title to those rights in t		Office Carlsbad	d		
					willfully to m	ake to any department or	agency of the United

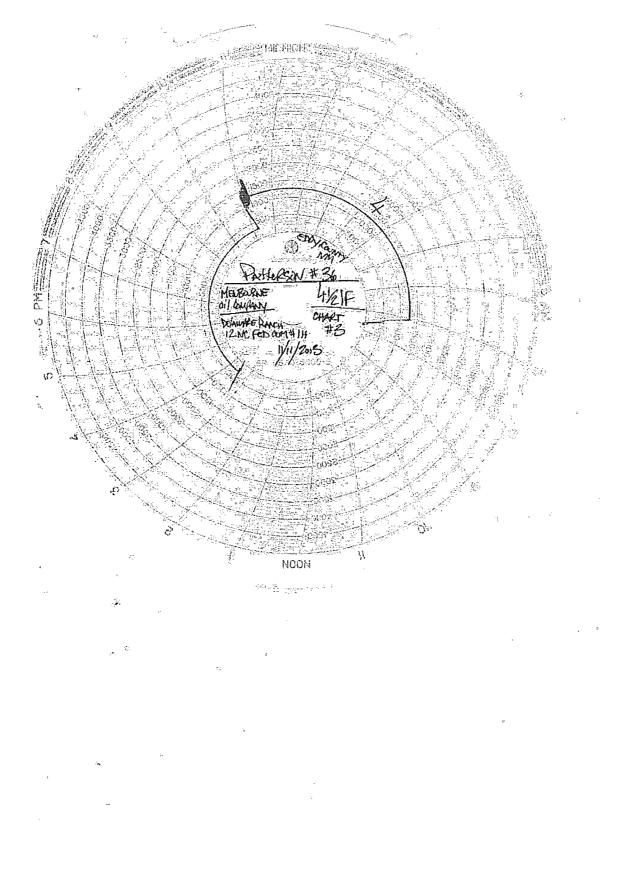
** BLM REVISED ** BLM REVISED ** BLM REVISED ** BLM REVISED **

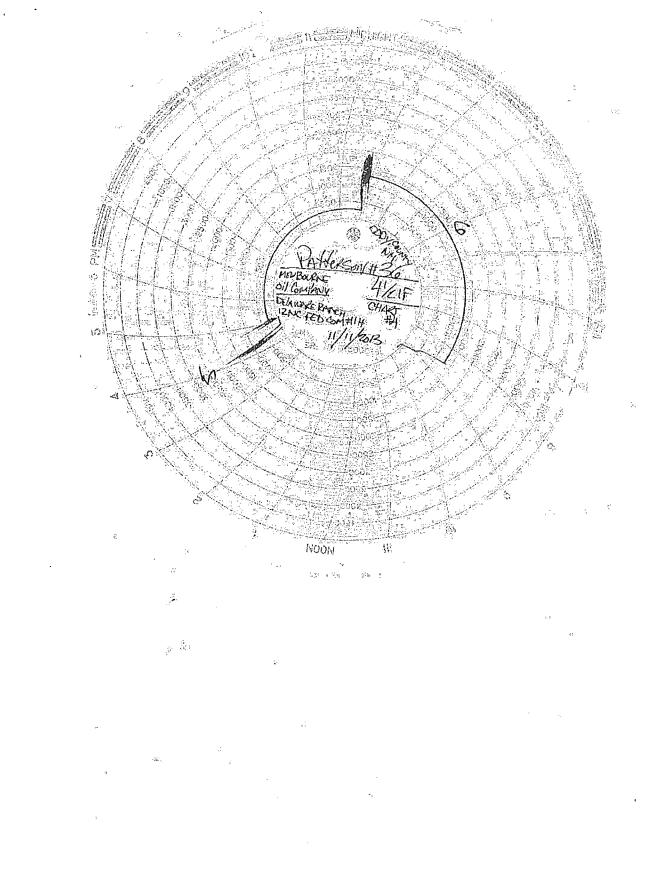
ų		WELDING SERVICES	h	IUD AND G	- BOP LIFT AS SEPARAT • 575-39	
c	ompany	MERRORS & CAN LOUIS	<u> 4 12 / / </u>	Date:	h hitz	Invoice #_357003
1	euse:	WERE REVERENCE TEN	Contartin	Drilling C	ontractor:	- HTTCK - HM #
	lug Size (and the second	Orill Pipe Siz		V2-11-	Tester / 2 / 1 / 2 / 2 / 2 / 2
	equired ppropriate C	BOP:		Install	ed 80P:	* Check Valvo Must Be Open/Disabled To Test Kill Lina Valve
				:		
	E	Annular #15	#26 #2 #4	#5 110011	*6 (2)(1)	BOP B
		elind Rams #13	Ĩ	#88	-	Manuel USU LOU
(1 nr	niting factory	#3 @	Mud Gaug Valve	R.	BCP H16 Pump Valve H20 H21
	#11 #10	#9 #8	∠,[#25	1		(*** (***)))***
	L	Pipe Rams #14	Şuper Çh	oke		
		Casing				
	Treara		TETICIA		LINGS CORT	GEMARKO
	TEST		TEST LENGTH	LOW PST	HIGH PSI	REMATERS
	· · · · · · · · · · · · · · · · · · ·	TEMS ISSTED	TEST LENGTH	LOW PSI	High PSI ZOTO 1750	REMATORS
	· · · · · · · · · · · · · · · · · · ·	TEMS ISSTED	16-26	LOW PSI		REMANAKS
a a succession of the successi	· · · · · · · · · · · · · · · · · · ·	TACKER 115126CARNE 1K MUSCHENG	16-26	LOW PSI 250 250 250		REMATEKS
a a transmission and	· · · · · · · · · · · · · · · · · · ·	TEMS IESTED	16-26			REMARKS
· · · · · · · · · · · ·	· · · · · · · · · · · · · · · · · · ·	TREVERS 1915 1 2.6 CARING 1 R JUS CARING 10, R. G. CARING	19/16 39/3 ₈ 5 99/3	LOW PSI 2500 2500 2500 2500		REMARKS
and the second s	7 2 34 6 2 3	TREVERS 1915 1 2.6 CARING 1 R JUS CARING 10, R. G. CARING	19/10 19/10 19/10 19/10 19/10	1000 PS1 2550 2550 2550 2550 7550	2010 1250 1250 1251	ANS
and the second s	7 2 3 2 5 6	1,2057 21,12,6,045,006 21,5,32,5075,006 10,15,32,5075,006 10,15,32,5075,005,005,005,005 11,15,37,005,005		100 FST 250 250 250 250 250 250 250 250	260 7250 1250 1260 1260 1260 1260 1260 1260 1260 126	ANS
and the second sec	7 2 34 6 2 3	Theology 1 12,60,745,1145 1 12,60,745,1145 1 12,50,745,1145 10,15,7,045,1145 11,15,7,045,115 11,15,7,045,115 11,15,7,045,1145 11,15,7,045,115 11,15,7,045,115 11,15,7,15,15,15,15,15,1	19/10 3/10 19/10 19/10 19/10 19/10 19/10	250 250 250 250 250 250	200 7250 1250 1250 150 250 250	ANS
and the second sec	1 2 33 4 5 (S) 7 8	3522575 71512.60765176 7753250765176 7753250765176 7753176 25,20,6105,050 11.15,7,0751176 11.15,7,0751176 11.15,7,0751176		250 250 250 250 250 250	200 7250 1250 1250 1250 260	ANS
T T T T T T T T T T T T T T T T T T T	7 2 3 3 2 1 5 6 7 8 5 7 8 5 7	112057 11212.6.CASING 1122.6.CASING 1125.2.CASING 1125.2.CASING 2520.610.5.CASING 111.15.7.CASING 111.15.7.CASING 11.15.7.CASING 11.15.7.CASING 11.15.7.CASING 11.15.7.CASING 11.15.7.CASING			200 1250 1250 1250 1250 200 200 200	Alton and a second
······································		112057 11212.6.CASING 1122.6.CASING 1125.2.CASING 1125.2.CASING 1125.7.OKSING 1135.7.OKSING 113 123		150 250 250 250 250 250 250 250	200 7250 1250 1250 1250 260	ANS
	7 2 3 3 2 1 5 6 7 8 5 7 8 5 7	112057 11212.6.CASING 1125.2.CASING 1125.2.CASING 1125.2.CASING 2520.610.5.CASING 1115.7.CASING 1115.7.CASING 1135.7.CASING 12	19/10 3/10 19/10 19/10 19/10 19/10 19/10 19/10	150 256 250 250 750 250 250 250	200 1250 1250 1250 1250 200 200 200	
		112057 11212.6.CASING 1125.2.CASING 1125.2.CASING 1125.2.CASING 2520.610.5.CASING 1115.7.CASING 1115.7.CASING 1135.7.CASING 12	19/10 3/10 19/10 19/10 19/10 19/10 19/10	150 250 250 250 250 250 250 250	200 1250 1250 1250 1250 200 200 200	
		Theology 1 1 2.60 April 12 1 2.60 April 12 25.20 G ADO IS, Preve 11.15 12 13 14 14 14		150 250 250 250 250 250 250 250	2000 1250 1250 1250 1250 1250 2280 2280 2280 2280	
		TREVERS		150 250 250 250 250 250 250 250	2010 1250 1250 1250 1250 260 260 260	
······································		TREVERS		7500 254 254 250 750 750 250 250 250	2010 1250 1250 1250 260 260 260 260	
		TREVERS		7500 254 254 250 750 750 250 250 250	2010 1250 1250 1250 260 260 260 260	

......









.

÷

