het d						
Form 3160-5 (August 2007)				OMB	M APPROVED NO. 1004-0135	
	BUREAU OF LAND MANAGEMENT		5. Lease Serial No.			
SUNDRY NOTICES AND REPORTS ON WELLS Do not use this form for proposals to drill or to re-enter an abandoned well. Use form 3160-3 (APD) for such proposals.			6. If Indian, Allotted			
abandoned well. Use form 3160-3 (APD) for such proposals.					·	
SUBMIT IN TRIPLICATE - Other instructions on reverse side.				7. If Unit or CA/Ag NMNM111789	7. If Unit or CA/Agreement, Name and/or No. NMNM111789X	
1. Type of Well 3. Oil Well Gas Well Other				8. Well'Name and N DODD FEDER/		
2. Name of Operator Contact: ROBYN M ODOM COG OPERATING LLC E-Mail: rodom@concho.com			9. API Well No. 30-015-40557	-00-X1		
3a. Address ONE CONCHO CENTER 600 W ILLINOIS AVENUE MIDLAND, TX 79701 3b. Phone No. (include area code) Ph: 432-685-4385				10. Field and Pool, DODD - GLO	or Exploratory RIETA-UPPER YESO	
4. Location of Well (Footag	e, Sec., T., R., M., or Survey Descrip	tion)	, <u>.</u>	11. County or Paris	n, and State	
Sec 15 T17S R29E SV	VSE 330FSL 1760FEL			EDDY COUN	TY, NM	
12 CHEC				NOTICE REPORT OF OTH		
TYPE OF SUBMISSIO	12. CHECK APPROPRIATE BOX(ES) TO INDICATE NATURE OF NOTICE, REPORT, OR OTHER DATA OF SUBMISSION TYPE OF ACTION					
		— I`	······································			
🛿 Notice of Intent	Acidize	Dee Fra	epen cture Treat	 Production (Start/Resume) Reclamation 	Water Shut-Off Well Integrity	
Subsequent Report	Casing Repair	-	w Construction	Recomplete	C Wen integrity	
			g and Abandon	Temporarily Abandon	Change to Origin	
👘 🗖 Final Abandonment N	once I I Unange Plans				DD	
If the proposal is to deepen Attach the Bond under whic following completion of the testing has been completed.	Convert to Injecti leted Operation (cléarly state all pert directionally or recomplete horizonta h the work will be performed or prov involved operations. If the operation Final Abandonment Notices shall be	on Plu inent details, includ illy, give subsurface vide the Bond No. o n results in a multip	g Back ling estimated startin locations and measu on file with BLM/BL ole completion or reco	Water Disposal g date of any proposed work and appired and true vertical depths of all per A. Required subsequent reports shall inspletion in a new interval, a Form 3 ing reclamation, have been complete	oximate duration thereof. tinent markers and zones. to filed within 30 days 160-4 shall be filed once	
 13. Describe Proposed or Comp If the proposal is to deepen Attach the Bond under whice following completion of the testing has been completed. determined that the site is re COG Operating LLC re 07/27/14. 	Convert to Injecti deted Operation (clearly state all pert directionally or recomplete horizonta h the work will be performed or prov involved operations. If the operation Final Abandonment Notices shall be ady for final inspection.) espectfully requests a two yea	on Plu inent details, includ Idly, give subsurface vide the Bond No. o n results in a multip e filed only after all r extension to th	g Back ling estimated startin locations and measu on file with BLM/BI/ le completion or requirements, includ nis APD schedule	☐ Water Disposal g date of any proposed work and appired and true vertical depths of all per A. Required subsequent reports shall mipletion in a new interval, a Form 3 ing reclamation, have been completed	oximate duration thereof. tinent markers and zones. to filed within 30 days 160-4 shall be filed once	
 Describe Proposed or Comp If the proposal is to deepen Attach the Bond under whic following completion of the testing has been completed, determined that the site is re COG Operating LLC re 07/27/14. 	Convert to Injecti deted Operation (cléarly state all pert directionally or recomplete horizonta h the work will be performed or prov irvolved operations. If the operation Final Abandonment Notices shall be ady for final inspection.) espectfully requests a two yea	on Plu inent details, includ Idly, give subsurface vide the Bond No. o n results in a multip e filed only after all r extension to th	g Back ling estimated startin locations and measu on file with BLM/BI/ le completion or requirements, includ nis APD schedule	Water Disposal g date of any proposed work and appr red and true vertical depths of all per A. Required subsequent reports shall impletion in a new interval, a Form 3 ing reclamation, have been completed and to expire	oximate duration thereof. tinent markers and zones. of filed within 30 days 160-4 shall be filed once d, and the operator has	
 13. Describe Proposed or Comp If the proposal is to deepen Attach the Bond under whic following completion of the testing has been completed. determined that the site is re COG Operating LLC re 07/27/14. 	Convert to Injecti deted Operation (cléarly state all pert directionally or recomplete horizonta h the work will be performed or prov irvolved operations. If the operation Final Abandonment Notices shall be ady for final inspection.) espectfully requests a two yea of record MMOIL CO ARTESIA	on Plu inent details, includ illy, give subsurface vide the Bond No. o n results in a multip e filed only after all r extension to th NSERVATIO	g Back ling estimated startin locations and measu on file with BLM/BI/ le completion or requirements, includ nis APD schedule	Water Disposal g date of any proposed work and appr red and true vertical depths of all per A. Required subsequent reports shall impletion in a new interval, a Form 3 ing reclamation, have been completed ad to expire	oximate duration thereof. tinent markers and zones. of filed within 30 days 160-4 shall be filed once d, and the operator has	
 13. Describe Proposed or Comp If the proposal is to deepen Attach the Bond under whic following completion of the testing has been completed. determined that the site is re COG Operating LLC re 07/27/14. 	Convert to Injecti deted Operation (cléarly state all pert directionally or recomplete horizonta h the work will be performed or prov irvolved operations. If the operation Final Abandonment Notices shall be ady for final inspection.) espectfully requests a two yea of record MMOIL CO ARTESIA	on Plu inent details, includ Idy, give subsurface vide the Bond No. on n results in a multip e filed only after all r extension to the NSERVATIO A DISTRICT	g Back ling estimated startin locations and measu on file with BLM/BI/ le completion or requirements, includ nis APD schedule	Water Disposal g date of any proposed work and appr red and true vertical depths of all per A. Required subsequent reports shall impletion in a new interval, a Form 3 ing reclamation, have been completed and to expire	oximate duration thereof. tinent markers and zones. of filed within 30 days 160-4 shall be filed once d, and the operator has	
 13. Describe Proposed or Comp If the proposal is to deepen Attach the Bond under whic following completion of the testing has been completed. determined that the site is re COG Operating LLC re 07/27/14. 	Convert to Injecti leted Operation (cléarly state all pert directionally or recomplete horizonta h the work will be performed or prov irvolved operations. If the operation Final Abandonment Notices shall be ady for final inspection.) espectfully requests a two yea of record MM OIL CO ARTESIA NOV 1	on Plu inent details, includ Idy, give subsurface vide the Bond No. on n results in a multip e filed only after all r extension to the NSERVATIO A DISTRICT	g Back ling estimated startin locations and measu on file with BLM/BI/ le completion or requirements, includ nis APD schedule	Water Disposal g date of any proposed work and appr red and true vertical depths of all per A. Required subsequent reports shall impletion in a new interval, a Form 3 ing reclamation, have been completed ad to expire	oximate duration thereof. tinent markers and zones. of filed within 30 days 160-4 shall be filed once d, and the operator has	
 13. Describe Proposed or Comp If the proposal is to deepen Attach the Bond under whice following completion of the testing has been completed. determined that the site is re COG Operating LLC re 07/27/14. 	Convert to Injecti leted Operation (cléarly state all pert directionally or recomplete horizonta h the work will be performed or prov- irvolved operations. If the operation Final Abandonment Notices shall be ady for final inspection.) espectfully requests a two year OF TECORD DFC MMOIL CO ARTESIA NOV] Electronic Submission Final Strue and correct. Electronic Submission For COC	on Plu inent details, includ illy, give subsurface vide the Bond No. o in results in a multip e filed only after all r extension to the NSERVATIO A DISTRICT I 7 2014 EIVED M #251205 verifie G OPERATING L	Back bing estimated startin locations and measu on file with BLM/BL/ le completion or recorrequirements, includ his APD schedule N S - 1//7 Log the BLM We C, sent to the C	Water Disposal g date of any proposed work and apprint red and true vertical depths of all per Required subsequent reports shall impletion in a new interval, a Form 3 ing reclamation, have been completed and to expire APPROVED FOR 24 ENDING 7-27-2 ///4	oximate duration thereof. tinent markers and zones. of filed within 30 days 160-4 shall be filed once d, and the operator has	
 13. Describe Proposed or Comp If the proposal is to deepen of Attach the Bond under whice following completion of the testing has been completed. determined that the site is re COG Operating LLC re 07/27/14. ACCEPTED for NMOC 	Convert to Injecti leted Operation (cléarly state all pert directionally or recomplete horizonta involved operations. If the operation Final Abandonment Notices shall be ady for final inspection.) espectfully requests a two year OF FECORD NM OIL CO ARTESIA NOV] Espectation (Cléarly state all pert involved operations. If the operation Final Abandonment Notices shall be ady for final inspection.) espectfully requests a two year NM OIL CO ARTESIA NOV] Electronic Submission	on Plu inent details, includ illy, give subsurface vide the Bond No. o in results in a multip e filed only after all r extension to the NSERVATIO A DISTRICT I 7 2014 EIVED M #251205 verifie G OPERATING L	g Back ling estimated startin locations and measu on file with BLM/BL/ le completion or recor- requirements, include his APD schedule N S - <u>U/7</u> d by the BLM We C, sent to the C NFER MASON or	Water Disposal g date of any proposed work and apprint red and true vertical depths of all per Required subsequent reports shall impletion in a new interval, a Form 3 ing reclamation, have been completed and to expire APPROVED FOR 24 ENDING 7-27-2 ///4	oximate duration thereof. tinent markers and zones, one filed within 30 days 160-4 shall be filed once d, and the operator has	
 13. Describe Proposed or Comp If the proposal is to deepen Attach the Bond under whic following completion of the testing has been completed. determined that the site is re COG Operating LLC re 07/27/14. ACCEPTED fC NMOC MOC MADE PEU- 14. Thereby certify that the for Name(Printed/Typed) RC 	Convert to Injecti leted Operation (cléarly state all pert directionally or recomplete horizonta involved operations. If the operation Final Abandonment Notices shall be ady for final inspection.) espectfully requests a two year OF FECORD MM OIL CO ARTESIA NOV] Electronic Submission For COC Committed to AFMSS for pro-	on Plu inent details, includ illy, give subsurface vide the Bond No. o in results in a multip e filed only after all r extension to the NSERVATIO A DISTRICT I 7 2014 EIVED M #251205 verifie G OPERATING L	g Back ling estimated startin locations and measu on file with BLM/BL/ le completion or recor- requirements, include his APD schedule N S - <u>U/7</u> d by the BLM We C, sent to the C NFER MASON or	□ Water Disposal g date of any proposed work and apprived and true vertical depths of all per Acquired subsequent reports shall impletion in a new interval, a Form 3 ing reclamation, have been completed ad to expire APPROVED FOR 2 4 ENDING	oximate duration thereof. tinent markers and zones. of filed within 30 days 160-4 shall be filed once d, and the operator has	
 13. Describe Proposed or Comp If the proposal is to deepen Attach the Bond under whic following completion of the testing has been completed. determined that the site is re COG Operating LLC re 07/27/14. ACCEPTED fC NMOC MOC MADE PEU- 14. Thereby certify that the for Name(Printed/Typed) RC 	Convert to Injecti leted Operation (cléarly state all pert directionally or recomplete horizonta h the work will be performed or prov- involved operations. If the operation Final Abandonment Notices shall be ady for final inspection.) espectfully requests a two yea OF TECOTO DFC, NM OIL CO ARTESIA NOV 1 ARTESIA NOV 1 Electronic Submission For COC Committed to AFMSS for pro- BENN M ODOM	on Plu inent details, includ ily, give subsurface vide the Bond No. on n results in a multip e filed only after all r extension to the NSERVATIO A DISTRICT T 2014 EIVED M #251205 verifie G OPERATING L Decessing by JEN	g Back ling estimated startin locations and measu on file with BLM/BL/ le completion or recorrequirements, includ his APD schedule N by the BLM We C, sent to the C, NFER MASON or Title REGUL	□ Water Disposal g date of any proposed work and apprived and true vertical depths of all per A Required subsequent reports shall ing reclamation, have been completed and to expire APPROVED FOR 3 4 ENDING 1-27-3 1/14 Unformation System 1 0/22/2014 (15JAM0027SE) ATORY ANALYST 014	oximate duration thereof. tinent markers and zones, or filed within 30 days 160-4 shall be filed once d, and the operator has	
13. Describe Proposed or Comp If the proposal is to deepen of Attach the Bond under whic following completion of the testing has been completed. determined that the site is re COG Operating LLC re 07/27/14. Accepted for NMOC Mame (Printed/Typed) Name (Printed/Typed) Signature (Ele	Convert to Injecti leted Operation (cléarly state all pert directionally or recomplete horizonta h the work will be performed or prov- irivolved operations. If the operation Final Abandonment Notices shall be ady for final inspection.) espectfully requests a two year OF TECOTO DFC MMOIL CO ARTESIA NOV I ARTESIA NOV I Electronic Submission For COD Committed to AFMSS for pro- DBYN M ODOM extronic Submission) THIS SPACE	on Plu inent details, includ illy, give subsurface vide the Bond No. on n results in a multip e filed only after all r extension to the NSERVATIO A DISTRICT 1 7 2014 EIVED M 251205 verifie G OPERATING L Docessing by JEN	g Back ling estimated startin locations and measu on file with BLM/BL/ le completion or requirements, includ his APD schedule DN 5 - 1//2 H by the BLM We C, sent to the C, NIFER MASON or Title REGUL Date 06/30/2 AL OR STATE	□ Water Disposal g date of any proposed work and apprived and true vertical depths of all per A Required subsequent reports shall ing reclamation, have been completed and to expire APPROVED FOR 3 4 ENDING 1-27-3 1/14 Unformation System 1 0/22/2014 (15JAM0027SE) ATORY ANALYST 014	oximate duration thereof. tinent markers and zones. of filed within 30 days 160-4 shall be filed once d, and the operator has	
 13. Describe Proposed or Comp If the proposal is to deepen of Attach the Bond under whic following completion of the testing has been completed. determined that the site is re COG Operating LLC re 07/27/14. Accepted for NMOC Mage (Printed/Typed) RC Signature (Ele Approved By Conditions of approval, if any, ar 	Convert to Injecti leted Operation (cléarly state all pert directionally or recomplete horizonta h the work will be performed or prov- involved operations. If the operation Final Abandonment Notices shall be ady for final inspection.) espectfully requests a two yea OF TECOTO DFC MMOIL CO ARTESIA NOV 1 ARTESIA NOV 1 Electronic Submission For COC Committed to AFMSS for pro- DEVN M ODOM estronic Submission) THIS SPACE Aggue T Column e attached: Approval of this notice d pair or equitable title to those rights in	on Plu inent details, includ ily, give subsurface vide the Bond No. on n results in a multip e filed only after all r extension to the NSERVATIO A DISTRICT T 2014 EIVED A DISTRICT T 2014 EIVED G OPERATING L Decessing by JEN FOR FEDERA	g Back bing estimated startin blocations and measu on file with BLM/BL/ le completion or recorrequirements, include his APD schedule DN S - 1//2 H by the BLM We C, sent to the C, Sent to the C, S	Water Disposal g date of any proposed work and apprived and true vertical depths of all per A Required subsequent reports shall impletion in a new interval, a Form 3 ing reclamation, have been completed and to expire APPROVED FOR 3 4 ENDING 7-27-3 10/22/2014 (15JAM0027SE) ATORY ANALYST	MONTH PERIOD	

e Se en se

PECOS DISTRICT CONDITIONS OF APPROVAL

OPERATOR'S NAME:	Nadel & Gussman Permian
LEASE NO.:	NM13074
WELL NAME & NO.:	6H-Kyle 34 Federal
SURFACE HOLE FOOTAGE:	2310'/N & 150'/E
BOTTOM HOLE FOOTAGE	2310'/N & 330/W
LOCATION:	Section 34, T.24S., R. 28 E., NMPM
COUNTY:	Eddy County, New Mexico

TABLE OF CONTENTS

The Pecos District Conditions of Approval (COA) that were approved with the APD on 03/11/2012 apply to this APD. The following conditions apply to the APD extension as well.

General Provisions Permit Expiration Archaeology, Paleontology, and Historical Sites **Noxious Weeds** Special Requirements Unit Well Sign Specs Construction Notification Topsoil Closed Loop System Federal Mineral Material Pits Well Pads Roads **Road Section Diagram** 🛛 Drilling **Cement Requirements** Medium Cave/Karst H2S Requirement Logging Requirement Waste Material and Fluids **Production (Post Drilling)** Well Structures & Facilities **Pipelines Electric Lines Interim Reclamation** Final Abandonment & Reclamation

I. GENERAL PROVISIONS

The approval of the Application For Permit To Drill (APD) is in compliance with all applicable laws and regulations: 43 Code of Federal Regulations 3160, the lease terms, Onshore Oil and Gas Orders, Notices To Lessees, New Mexico Oil Conservation Division (NMOCD) Rules, National Historical Preservation Act As Amended, and instructions and orders of the Authorized Officer. Any request for a variance shall be submitted to the Authorized Officer on Form 3160-5, Sundry Notices and Report on Wells.

II. PERMIT EXPIRATION

If the permit terminates prior to drilling and drilling cannot be commenced within 60 days after expiration, an operator is required to submit Form 3160-5, Sundry Notices and Reports on Wells, requesting surface reclamation requirements for any surface disturbance. However, if the operator will be able to initiate drilling within 60 days after the expiration of the permit, the operator must have set the conductor pipe in order to allow for an extension of 60 days beyond the expiration date of the APD. (Filing of a Sundry Notice is required for this 60 day extension.)

III. ARCHAEOLOGICAL, PALEONTOLOGY & HISTORICAL SITES

Any cultural and/or paleontological resource discovered by the operator or by any person working on the operator's behalf shall immediately report such findings to the Authorized Officer. The operator is fully accountable for the actions of their contractors and subcontractors. The operator shall suspend all operations in the immediate area of such discovery until written authorization to proceed is issued by the Authorized Officer. An evaluation of the discovery shall be made by the Authorized Officer to determine the appropriate actions that shall be required to prevent the loss of significant cultural or scientific values of the discovery. The operator shall be held responsible for the cost of the proper mitigation measures that the Authorized Officer assesses after consultation with the operator on the evaluation and decisions of the discovery. Any unauthorized collection or disturbance of cultural or paleontological resources may result in a shutdown order by the Authorized Officer.

IV. NOXIOUS WEEDS

The operator shall be held responsible if noxious weeds become established within the areas of operations. Weed control shall be required on the disturbed land where noxious weeds exist, which includes the roads, pads, associated pipeline corridor, and adjacent land affected by the establishment of weeds due to this action. The operator shall consult with the Authorized Officer for acceptable weed control methods, which include following EPA and BLM requirements and policies.

V. SPECIAL REQUIREMENT(S)

<u>Unit Wells</u>

The well sign for a unit well shall include the unit number in addition to the surface and bottom hole lease numbers.

VI. CONSTRUCTION

A. NOTIFICATION

The BLM shall administer compliance and monitor construction of the access road and well pad. Notify the Carlsbad Field Office at (575) 234-5909 at least 3 working days prior to commencing construction of the access road and/or well pad.

When construction operations are being conducted on this well, the operator shall have the approved APD and Conditions of Approval (COA) on the well site and they shall be made available upon request by the Authorized Officer.

B. TOPSOIL

The operator shall strip the top portion of the soil (root zone) from the entire well pad area and stockpile the topsoil along the edge of the well pad as depicted in the APD. The root zone is typically six (6) inches in depth. All the stockpiled topsoil will be redistributed over the interim reclamation areas. Topsoil shall not be used for berning the pad or facilities. For final reclamation, the topsoil shall be spread over the entire pad area for seeding preparation.

Other subsoil (below six inches) stockpiles must be completely segregated from the topsoil stockpile. Large rocks or subsoil clods (not evident in the surrounding terrain) must be buried within the approved area for interim and final reclamation.

C. CLOSED LOOP SYSTEM

Tanks are required for drilling operations: No Pits.

The operator shall properly dispose of drilling contents at an authorized disposal site.

D. FEDERAL MINERAL MATERIALS PIT

Payment shall be made to the BLM prior to removal of any federal mineral materials. Call the Carlsbad Field Office at (575) 234-5972.

E. WELL PAD SURFACING

Surfacing of the well pad is not required.

If the operator elects to surface the well pad, the surfacing material may be required to be removed at the time of reclamation. The well pad shall be constructed in a manner which creates the smallest possible surface disturbance, consistent with safety and operational needs.

F. EXCLOSURE FENCING (CELLARS & PITS)

Exclosure Fencing

The operator will install and maintain exclosure fencing for all open well cellars to prevent access to public, livestock, and large forms of wildlife before and after drilling operations until the pit is free of fluids and the operator initiates backfilling. (For examples of exclosure fencing design, refer to BLM's Oil and Gas Gold Book, Exclosure Fence Illustrations, Figure 1, Page 18.)

G. ON LEASE ACCESS ROADS

Road Width

The access road shall have a driving surface that creates the smallest possible surface disturbance and does not exceed fourteen (14) feet in width. The maximum width of surface disturbance, when constructing the access road, shall not exceed twenty-five (25) feet.

Surfacing

Surfacing material is not required on the new access road driving surface. If the operator elects to surface the new access road or pad, the surfacing material may be required to be removed at the time of reclamation.

Where possible, no improvements should be made on the unsurfaced access road other than to remove vegetation as necessary, road irregularities, safety issues, or to fill low areas that may sustain standing water.

The Authorized Officer reserves the right to require surfacing of any portion of the access road at any time deemed necessary. Surfacing may be required in the event the road deteriorates, erodes, road traffic increases, or it is determined to be beneficial for future field development. The surfacing depth and type of material will be determined at the time of notification.

Crowning

Crowning shall be done on the access road driving surface. The road crown shall have a grade of approximately 2% (i.e., a 1" crown on a 14' wide road). The road shall conform to Figure 1; cross section and plans for typical road construction.

Ditching

Ditching shall be required on both sides of the road.

Turnouts

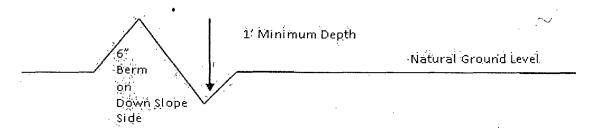
Vehicle turnouts shall be constructed on the road. Turnouts shall be intervisible with interval spacing distance less than 1000 feet. Turnouts shall conform to Figure 1; cross section and plans for typical road construction.

Drainage

Drainage control systems shall be constructed on the entire length of road (e.g. ditches, sidehill outsloping and insloping, lead-off ditches, culvert installation, and low water crossings).

A typical lead-off ditch has a minimum depth of 1 foot below and a berm of 6 inches above natural ground level. The berm shall be on the down-slope side of the lead-off ditch.

Cross Section of a Typical Lead-off Ditch



All lead-off ditches shall be graded to drain water with a 1 percent minimum to 3 percent maximum ditch slope. The spacing interval are variable for lead-off ditches and shall be determined according to the formula for spacing intervals of lead-off ditches, but may be amended depending upon existing soil types and centerline road slope (in %);

Formula for Spacing Interval of Lead-off Ditches

Example - On a 4% road slope that is 400 feet long, the water flow shall drain water into a lead-off ditch. Spacing interval shall be determined by the following formula:

400 foot road with 4% road slope: 400' + 100' = 200' lead-off ditch interval 4%

Cattleguards

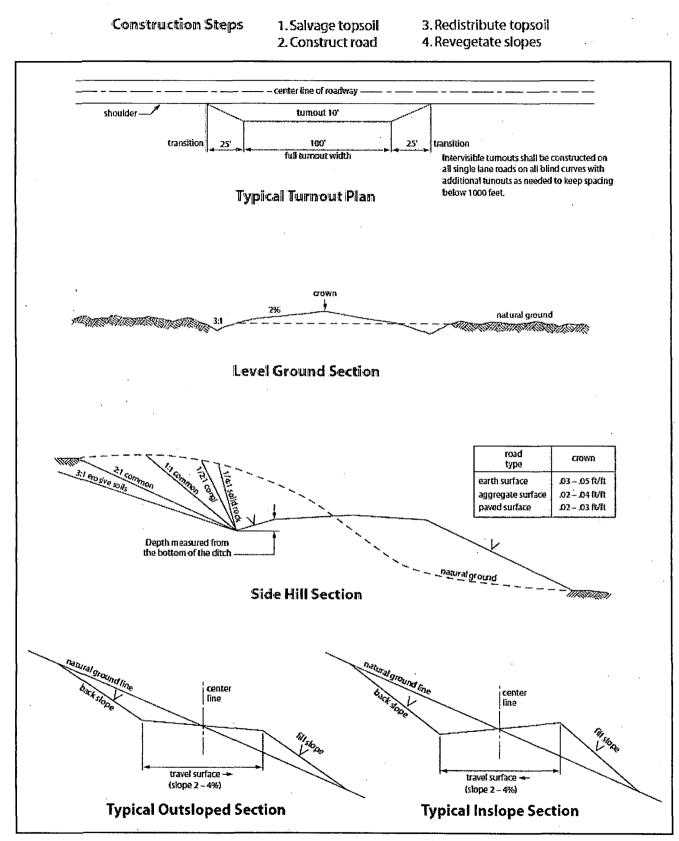
An appropriately sized cattleguard sufficient to carry out the project shall be installed and maintained at fence/road crossings. Any existing cattleguards on the access road route shall be repaired or replaced if they are damaged or have deteriorated beyond practical use. The operator shall be responsible for the condition of the existing cattleguards that are in place and are utilized during lease operations.

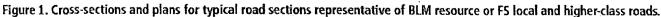
Fence Requirement

Where entry is granted across a fence line, the fence shall be braced and tied off on both sides of the passageway prior to cutting. The operator shall notify the private surface landowner or the grazing allotment holder prior to crossing any fences.

Public Access

Public access on this road shall not be restricted by the operator without specific written approval granted by the Authorized Officer.





VII. DRILLING

A. DRILLING OPERATIONS REQUIREMENTS

The BLM is to be notified in advance for a representative to witness:

- a. Spudding well (minimum of 24 hours)
- b. Setting and/or Cementing of all casing strings (minimum of 4 hours)
- c. BOPE tests (minimum of 4 hours)

Eddy County

Call the Carlsbad Field Office, 620 East Greene St., Carlsbad, NM 88220, (575) 361-2822

- 1. A Hydrogen Sulfide (H2S) Drilling Plan should be activated 500 feet prior to drilling into the Grayburg formation. As a result, the Hydrogen Sulfide area must meet Onshore Order 6 requirements, which includes equipment and personnel/public protection items. If Hydrogen Sulfide is encountered, please provide measured values and formations to the BLM.
- 2. Unless the production casing has been run and cemented or the well has been properly plugged, the drilling rig shall not be removed from over the hole without prior approval. If the drilling rig is removed without approval an Incident of Non-Compliance will be written and will be a "Major" violation.
- 3. The record of the drilling rate along with the GR/N well log run from TD to surface will be submitted to the BLM office as well as all other logs run on the borehole 30 days from completion. If available, a digital copy of the logs is to be submitted in addition to the paper copies. The Rustler top and top and bottom of Salt are to be recorded on the Completion Report.

B. CASING

Changes to the approved APD casing program need prior approval if the items substituted are of lesser grade or different casing size or are Non-API. The Operator can exchange the components of the proposal with that of superior strength (i.e. changing from J-55 to N-80, or from 36# to 40#). Changes to the approved cement program need prior approval if the altered cement plan has less volume or strength or if the changes are substantial (i.e. Multistage tool, ECP, etc.). The initial wellhead installed on the well will remain on the well with spools used as needed.

Centralizers required on surface casing per Onshore Order 2.III.B.1.f.

Wait on cement (WOC) time prior to drilling out for a primary cement job will be a minimum 18 hours for a water basin, 24 hours in the potash area, or 500 pounds compressive strength, whichever is greater for all casing strings. DURING THIS WOC TIME, NO DRILL PIPE, ETC. SHALL BE RUN IN THE HOLE. Provide compressive strengths including hours to reach required 500 pounds compressive strength prior to cementing each casing string. IF OPERATOR DOES NOT HAVE THE WELL SPECIFIC CEMENT DETAILS ONSITE PRIOR TO PUMPING THE CEMENT FOR EACH CASING STRING, THE WOC WILL BE 30 HOURS. See individual casing strings for details regarding lead cement slurry requirements.

No pea gravel permitted for remedial or fall back remedial without prior authorization from the BLM engineer.

Medium Cave/Karst

Possible water and brine flows in the Salado and Artesia Group. Possible lost circulation in the Grayburg and San Andres formations.

- 1. The 13-3/8 inch surface casing shall be set at approximately 225 feet (a minimum of 25 feet into the Rustler Anhydrite and above the salt) and cemented to the surface.
 - a. If cement does not circulate to the surface, the appropriate BLM office shall be notified and a temperature survey utilizing an electronic type temperature survey with surface log readout will be used or a cement bond log shall be run to verify the top of the cement. Temperature survey will be run a minimum of six hours after pumping cement and ideally between 8-10 hours after completing the cement job.
 - b. Wait on cement (WOC) time for a primary cement job is to include the lead cement slurry.
 - c. Wait on cement (WOC) time for a remedial job will be a minimum of 4 hours after bringing cement to surface or 500 pounds compressive strength, whichever is greater.
 - d. If cement falls back, remedial cementing will be done prior to drilling out that string.
- 2. The minimum required fill of cement behind the 8-5/8 inch intermediate casing is:

Option #1 (Single Stage):

As proposed. If cement does not circulate see B.1.a, c-d above. Wait on cement (WOC) time for a primary cement job is to include the lead cement slurry due to cave/karst.

Option #2:

Operator has proposed DV tool at depth of 350', but will adjust cement proportionately if moved. DV tool shall be set a minimum of 50' below previous shoe and a minimum of 200' above current shoe. Operator shall submit sundry if DV tool depth cannot be set in this range. If an ECP is used, it is to be set a minimum of 50' below the shoe to provide cement across the shoe. If it cannot be set below the shoe, a CBL shall be run to verify cement coverage.

- a. First stage to DV tool:
- Cement to circulate. If cement does not circulate, contact the appropriate BLM office before proceeding with second stage cement job. Operator should have plans as to how they will achieve circulation on the next stage.
- b. Second stage above DV tool:
- Cement to surface. If cement does not circulate, contact the appropriate BLM office. Wait on cement (WOC) time for a primary cement job is to include the lead cement slurry due to cave/karst.

If 75% or greater lost circulation occurs while drilling the intermediate casing hole, the cement on the production casing must come to surface.

3. The minimum required fill of cement behind the 5-1/2 inch production casing is:

Option #1 (Single Stage):

As proposed. Operator shall provide method of verification.

Option #2:

Operator has proposed DV tool at depth of 2500', but will adjust cement proportionately if moved. DV tool shall be set a minimum of 50' below previous shoe and a minimum of 200' above current shoe. Operator shall submit sundry if DV tool depth cannot be set in this range.

- a. First stage to DV tool:
- Cement to circulate. If cement does not circulate, contact the appropriate BLM office before proceeding with second stage cement job. Operator should have plans as to how they will achieve tie-back on the next stage.
- b. Second stage above DV tool:
- Cement as proposed. Operator shall provide method of verification.

4. If hardband drill pipe is rotated inside casing, returns will be monitored for metal. If metal is found in samples, drill pipe will be pulled and rubber protectors which have a larger diameter than the tool joints of the drill pipe will be installed prior to continuing drilling operations.

C. PRESSURE CONTROL

- 1. All blowout preventer (BOP) and related equipment (BOPE) shall comply with well control requirements as described in Onshore Oil and Gas Order No. 2 and API RP 53 Sec. 17.
- 2. In the case where the only BOP installed is an annular preventer, it shall be tested to a minimum of 2000 psi (which may require upgrading to 3M or 5M annular).
- 3. Minimum working pressure of the blowout preventer (BOP) and related equipment (BOPE) required for drilling below the surface casing shoe shall be **2000 (2M)** psi.
- 4. The appropriate BLM office shall be notified a minimum of 4 hours in advance for a representative to witness the tests.
 - a. In a water basin, for all casing strings utilizing slips, these are to be set as soon as the crew and rig are ready and any fallback cement remediation has been done. The casing cut-off and BOP installation can be initiated four hours after installing the slips, which will be approximately six hours after bumping the plug. For those casing strings not using slips or where the float does not hold, the minimum wait time before cut-off is eight hours after bumping the plug or when the cement reaches 500 psi compressive strength (including lead when specified), whichever is greater. BOP/BOPE testing can begin after the above conditions are satisfied.
 - b. The tests shall be done by an independent service company utilizing a test plug **not a cup or J-packer**.
 - c. The test shall be run on a 5000 psi chart for a 2-3M BOP/BOP, on a 10000 psi chart for a 5M BOP/BOPE and on a 15000 psi chart for a 10M BOP/BOPE. If a linear chart is used, it shall be a one hour chart. A circular chart shall have a maximum 2 hour clock. If a twelve hour or twenty-four hour chart is used, tester shall make a notation that it is run with a two hour clock.
 - d. The results of the test shall be reported to the appropriate BLM office.
 - e. All tests are required to be recorded on a calibrated test chart. A copy of the BOP/BOPE test chart and a copy of independent service company test will be submitted to the appropriate BLM office.

f. The BOP/BOPE test shall include a low pressure test from 250 to 300 psi. The test will be held for a minimum of 10 minutes if test is done with a test plug and 30 minutes without a test plug. This test shall be performed prior to the test at full stack pressure.

D. DRILL STEM TEST

If drill stem tests are performed, Onshore Order 2.III.D shall be followed.

E. WASTE MATERIAL AND FLUIDS

All waste (i.e. drilling fluids, trash, salts, chemicals, sewage, gray water, etc.) created as a result of drilling operations and completion operations shall be safely contained and disposed of properly at a waste disposal facility. No waste material or fluid shall be disposed of on the well location or surrounding area.

Porto-johns and trash containers will be on-location during fracturing operations or any other crew-intensive operations.

JAM 110714

VIII. PRODUCTION (POST DRILLING)

A. WELL STRUCTURES & FACILITIES

Placement of Production Facilities

Production facilities should be placed on the well pad to allow for maximum interim recontouring and revegetation of the well location.

Exclosure Netting (Open-top Tanks)

Immediately following active drilling or completion operations, the operator will take actions necessary to prevent wildlife and livestock access, including avian wildlife, to all open-topped tanks that contain or have the potential to contain salinity sufficient to cause harm to wildlife or livestock, hydrocarbons, or Resource Conservation and Recovery Act of 1976-exempt hazardous substances. At a minimum, the operator will net, screen, or cover open-topped tanks to exclude wildlife and livestock and prevent mortality. If the operator uses netting, the operator will cover and secure the open portion of the tank to prevent wildlife entry. The operator will net, screen, or cover the tanks from the location or the tanks no longer contain substances that could be harmful to wildlife or livestock. Use a maximum netting mesh size of 1 ½ inches. The netting must not be in contact with fluids and must not have holes or gaps.

Chemical and Fuel Secondary Containment and Exclosure Screening

The operator will prevent all hazardous, poisonous, flammable, and toxic substances from coming into contact with soil and water. At a minimum, the operator will install and maintain an impervious secondary containment system for any tank or barrel containing hazardous, poisonous, flammable, or toxic substances sufficient to contain the contents of the tank or barrel and any drips, leaks, and anticipated precipitation. The operator will dispose of fluids within the containment system that do not meet applicable state or U. S. Environmental Protection Agency livestock water standards in accordance with state law; the operator must not drain the fluids to the soil or ground. The operator will design, construct, and maintain all secondary containment systems to prevent wildlife and livestock exposure to harmful substances. At a minimum, the operator will install effective wildlife and livestock exclosure systems such as fencing, netting, expanded metal mesh, lids, and grate covers. Use a maximum netting mesh size of 1 ½ inches.

Open-Vent Exhaust Stack Exclosures

The operator will construct, modify, equip, and maintain all open-vent exhaust stacks on production equipment to prevent birds and bats from entering, and to discourage perching, roosting, and nesting. (*Recommended exclosure structures on open-vent exhaust stacks are in the shape of a cone.*) Production equipment includes, but may not be limited to, tanks, heater-treaters, separators, dehydrators, flare stacks, in-line units, and compressor mufflers.

Containment Structures

Proposed production facilities such as storage tanks and other vessels will have a secondary containment structure that is constructed to hold the capacity of 1.5 times the largest tank, plus freeboard to account for precipitation, unless more stringent protective requirements are deemed necessary.

Painting Requirement

All above-ground structures including meter housing that are not subject to safety requirements shall be painted a flat non-reflective paint color, <u>Shale Green</u> from the BLM Standard Environmental Color Chart (CC-001: June 2008).

IX. INTERIM RECLAMATION

During the life of the development, all disturbed areas not needed for active support of production operations should undergo interim reclamation in order to minimize the environmental impacts of development on other resources and uses.

Within six (6) months of well completion, operators should work with BLM surface management specialists (Jim Amos: 575-234-5909) to devise the best strategies to reduce the size of the location. Interim reclamation should allow for remedial well operations, as well as safe and efficient removal of oil and gas.

During reclamation, the removal of caliche is important to increasing the success of revegetating the site. Removed caliche that is free of contaminants may be used for road repairs, fire walls or for building other roads and locations. In order to operate the well or complete workover operations, it may be necessary to drive, park and operate on restored interim vegetation within the previously disturbed area. Disturbing revegetated areas for production or workover operations will be allowed. If there is significant disturbance and loss of vegetation, the area will need to be revegetated. Communicate with the appropriate BLM office for any exceptions/exemptions if needed.

All disturbed areas after they have been satisfactorily prepared need to be reseeded with the seed mixture provided below.

Upon completion of interim reclamation, the operator shall submit a Sundry Notices and Reports on Wells, Subsequent Report of Reclamation (Form 3160-5).

X. FINAL ABANDONMENT & RECLAMATION

At final abandonment, well locations, production facilities, and access roads must undergo "final" reclamation so that the character and productivity of the land are restored.

Earthwork for final reclamation must be completed within six (6) months of well plugging. All pads, pits, facility locations and roads must be reclaimed to a satisfactory revegetated, safe, and stable condition, unless an agreement is made with the landowner or BLM to keep the road and/or pad intact.

After all disturbed areas have been satisfactorily prepared, these areas need to be revegetated with the seed mixture provided below. Seeding should be accomplished by drilling on the contour whenever practical or by other approved methods. Seeding may need to be repeated until revegetation is successful, as determined by the BLM.

Operators shall contact a BLM surface protection specialist prior to surface abandonment operations for site specific objectives (Jim Amos: 575-234-5909).

SEED MIXTURE 2 (SANDY LOCATIONS)

The holder shall seed all disturbed areas with the seed mixture listed below. The seed mixture shall be planted in the amounts specified in pounds of pure live seed (PLS)* per acre. There shall be <u>no</u> primary or secondary noxious weeds in the seed mixture. Seed will be tested and the viability testing of seed will be done in accordance with State law(s) and within nine months prior to purchase: Commercial seed will be certified or registered seed. The seed container will be tagged in accordance with State law(s) and available for inspection by the authorized officer.

Seed will be planted using a drill equipped with a depth regulator to ensure proper depth of planting where drilling is possible. The seed mixture will be evenly and uniformly planted over the disturbed area (smaller/heavier seeds have a tendency to drop to the bottom of the drill and are planted first; the holder shall take appropriate measures to ensure this does not occur). Where drilling is not possible, seed will be broadcast and the area shall be raked or chained to cover the seed. When broadcasting the seed, the pounds per acre are to be double the amounts listed below. The seeding will be repeated until a satisfactory stand is established as determined by the authorized officer. Evaluation of growth will not be made before completion of at least one full growing season after seeding.

Species to be planted in pounds of pure live seed* per acre (note: if broadcasting seed, amounts are to be doubled):

Species	Pound/acre
Plains Bristlegrass (Setaria macrostachya)	2.0
Sand Lovegrass (Eragrostis trichodes)	1.0
Sand Dropseed (Sporobolus cryptandrus)	1.0

Pounds of pure live seed = (Pounds of seed) x (Percent purity) x (Percent germination)