State of New Mexico

Form C-101 Revised July 18, 2013

1625 N. French Dr., Hobbs, NM 88240 Phone: (575) 393-6161 Fax: (575) 39 WM OIL CONSERVATION

<u>District II</u>
S111 S. First St., Artesia, NM 88210

ARTESIA DISTRICT

811 S. First St., Artesia, NM 88210

Oil Conservation Division

☐AMENDED REPORT

Phone: (575) 748-1283 Fax: (575) 748-9720 District III 1000 Rio Brazos Road, Aztec, NM 87410

NOV 20 2014

1220 South St. Francis Dr.

Phone: (505) 334-6178 Fax: (505) 334-6170 District IV

1220 S. St. Francis Dr., Santa Fe, NM 87505

Title: Agent for Great Western Drilling Company

Phone: 432-934-7680

E-mail Address: billy@pwllc.net

Date:

RECEIVED

Santa Fe. NM 87505

APPLICATION FOR PERMIT TO DRILL, RE-ENTER, D Operator Name and Address Great Western Drilling Company 700 W. Louisiana 700 W. Louisiana								² OGRID Number 9338					
Midland, TX 79701							³ API Number 30-015-20169						
Property Code 2339/6 Property N Thorpe Sears						ame 6. Well No.				Well No. 001			
	213	91/			rface Location	n							
UL - Lot Section Township P 18 18S			Range Lot Idn Feet from 1094					Fe	eet From	E/W Line East	County Eddy		
			<u></u>	8. Propose	d Bottom Hol	le Loca	tion						
UL – Lot	Section To	ownship	Range	Lot Idn					eet From	E/W Line	County		
				% Poo	ol Information	L n			<u> </u>				
				Pool Name SWD; Devonian							Pool Code 96101		
				Additions	ıl Well Inforn	nation							
11. Work T	ype		12. Well Type S	^{2.} Well Type ^{13.} Cable/Rot						15. Ground Level Elevation 3412			
			Proposed Depth 18. Formation			on 19. Contractor			^{20.} Spud Date				
N Depth to Ground	water	1		Distance from nearest fresh water w						ASAP to nearest surface water			
-	l feet		Distair	1853 feet			Distance to nea				1200 feet		
─────────────────────────────────────	sing a close	ed-laan sy	stem in lieu of	lined nits							<u> </u>		
∆ ,,, c ,,,,, pc a	sing a clos	cu loop sy.		_	ing and Cemo	ent Pro	ogram						
Туре	Hole Siz	ze C	Casing Size Casing Weight/ft			Setting Depth			Sacks of Cement		Estimated TOC		
Surface	15 1/	2	14		1.		58 50		Surface-In Place				
Int	12 1/-	4	8 5/8	24	24 12		210 900		Surface-In Plac				
Inj/Prod	7 7/8	3	5 1/2	17	17 98			/ 1200			Surface		
			Casing	g/Cement Pro	gram: Additi	ional C	Comments	s	•				
		Original (C102 not correct	Open Hole com	pletion in Devon	ian 980	0-10500	C10	8 in_preparati	on stage			
			22.	Proposed Blov	wout Preventi	ion Pr	ogram						
Type Hydraulic Double/ Blinds /Pipe Rams				Working Pressure			Test Pressure			Manufacturer			
Hydraulic Dou	ble/ Blinds /	Pipe Rams	1	5000			5000)		Cam	eron/Schaffer		
23. I hereby certif		formation gi	ven above is true	e and complete to	the best		OIL	CON	SERVATION	ON DIV	ISION		
of my knowledge and belief. I further certify that I have complied with 19.15,14.9 (A) NMAC and/or						OIL CONSERVATION DIVISION							
19.15.14.9 (B) N Signature:	MAC □,i	f applicable			Appr	oved By	· //	1)	Cher				
Signature: 4													

Approved Date:

Conditions of Approval Attached

Expiration Date:

DISTRICT 1
1625 N. French Dr., Hobbs, NM 88240
Phone: (575) 393-6161 Fax: (575) 393-0720
DISTRICT II
BILS First St. Artesia NM 88210

Phone: (373) 393-6120 DISTRICT II 811 S, First St., Arnesia, NM 88210 Phone: (375) 748-1283 Fax: (575) 748-9720 DISTRICT III 1000 Rio Brazos Road, Aztec, NM 87410 Phone: (505) 334-6178 Fax: (505) 334-6170

DISTRICT IV 1220 S, St. Francis Dr., Santa Fe, NM 87505 Phone: (505) 476-3460 Fax: (505) 476-3462 State of New Mexico
Energy, Minerals & Natural Resources Department
OIL CONSERVATION DIVISION
1220 South St. Francis Dr.
Santa Fe, New Mexico 87505

Form C-102 Revised August 1, 2011 Submit one copy to appropriate District Office

DAMENDED REPORT

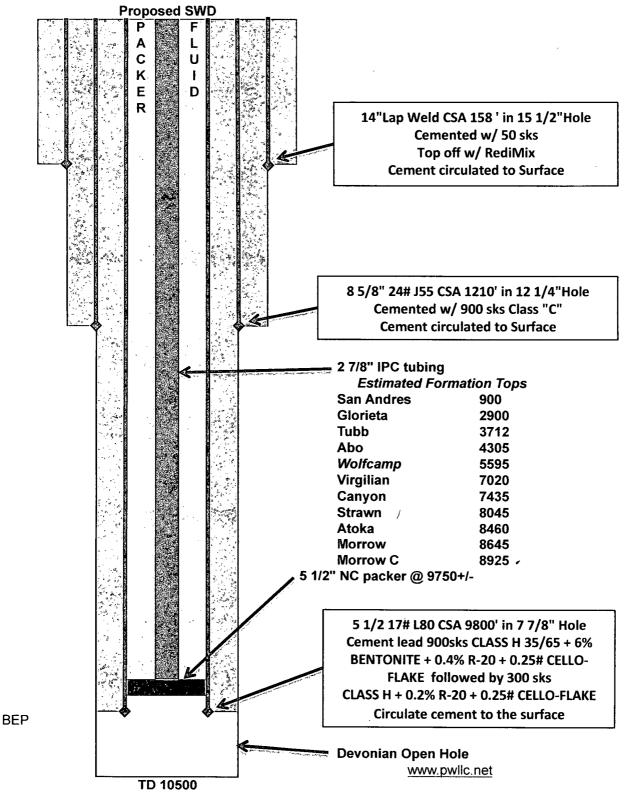
WELL LOCATION AND ACREAGE DEDICATION PLAT

	PLNumber			Pool Code		Pool Name						
30-015			6101	─ ┐	SWD; Devonian							
Property C	Code /	13916			Property !	 	7		Well Number			
<u> </u>	3	13714	Thorpe Sears SWD Operator Name						l Elevation			
OGRIĐAO.			GREA	T WES		LILLING COM	IPANY					
9338	<u> </u>	L			Surface Lo							
UL or lot No.	Section	Township	Range	Lot Idn	Feet from th		Feet from the	East/West line	County			
		18-S	26-E		1094	SOUTH	913	EAST	EDDY			
	<u> </u>	J	<u> </u>	Rottom H	ale Location If F	Different From Surface	<u> </u>		Ĺ			
UL or lot No.	Section	Township	·····		Feet from th		Feet from the	East/West line	County			
		,										
Dedicated Acres	Joint or	r Infill C	I Consolidation Co	ode C	order No.							
40												
		· · · · · · · · · · · · · · · · · · ·	·			EN CONSOLIDATED OR A						
							that this counteased proposed well at the of such me pooling a heretofor Signature Billy Times	to the best of my knowledge organization either owns a warmineral interest in the land i bottom hole location or has is location pursuant to a contineral or working interest, orgreement or a compulsory premented by the division. E. Prichard - Prichard	orking interest or including the including the a right to drill this stract with an owner or to a voluntary sooling order			
GEODETIC CO NAD 27 SURFACE L Y= 6342: X= 4748: LAT.=32.74 LONG.=104.4	NME OCATION 22.1 N 82.5 E	Y= 634. X= 516 LAT.=32.7	3 NME LOCATION 284.4 N		EDGE OF CULTIVATION	2.5. S.T. 913	I hereby was plott me or un and corre Date of 'Signatur	Things Old Securit	shown on this plat surveys made by the same is true 2014 ISURVEYOR:			

Great Western Drilling Company

Thorpe-Sears SWD #1

Unit Letter "P", Section 18, T18S, R26E Eddy County, New Mexico 990 FSL X 990 FEL



N MEXICO OIL CONSERVATION COMMISSI WELL LOCATION AND ACREAGE DEDICATION PLAT

Form C-102 Supersedes C-128 Effective 1-1-65

All distances must be from the outer boundaries of the Section. The Fundmental Oil Corp. Unit Letter Township 18 R-26-E Eddy Actual Footage Location of Well: South East feet from the feet from the Ground Level Elev. Producing Formation Dedicated Acreage: 3412 MAVIANT 1. Outline the acreage dedicated to the subject well by colored pencil or hachure marks on the plat below. 2. If more than one lease is dedicated to the well, outline each and identify the ownership thereof (both as to working interest and royalty). AUG 2 8 1968 3. If more than one lease of different ownership is dedicated to the well, have the interests of allowers we consolidated by communitization, unitization, forte-pooling etc? If answer is "yes," type of consolidation By Lease Agreement AUG 2 6 1968 If answer is "no," list the owners and tract descriptions which have actually been consolidate (UE, receive side of this form if necessary.)_ No allowable will be assigned to the well until all interests have been consolidated (by communitization, unitization, forced-pooling, or otherwise) or until a non-standard unit, eliminating such interests, has been approved by the Commission. CERTIFICATION I hereby certify that the information contained herein is true and complete to the best of my knowledge and belief. 18 I hereby certify that the well location shown on this plat was plotted from field Hatherine McCrary notes of actual surveys made by me or under my supervision, and that the same is true and correct to the best of my knowledge and belief. Date Surveyed August 15, 1968 Registered Professional Engineer and/or Land Surveyor 542

1320 1650

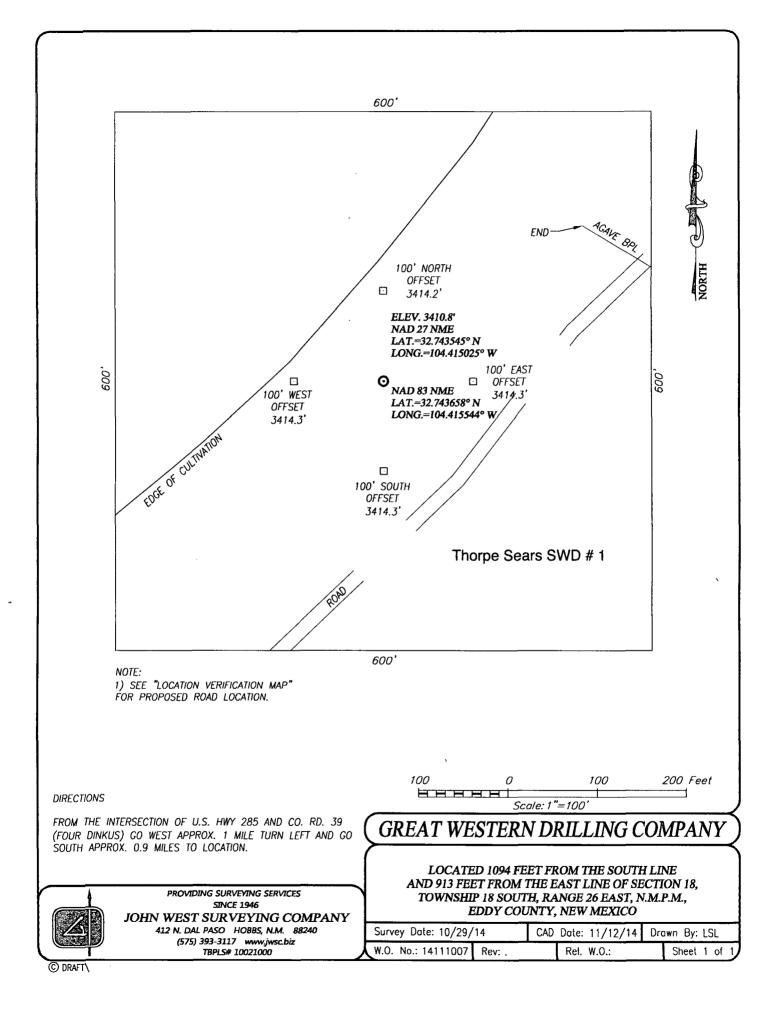
1980 2310 2640

2000

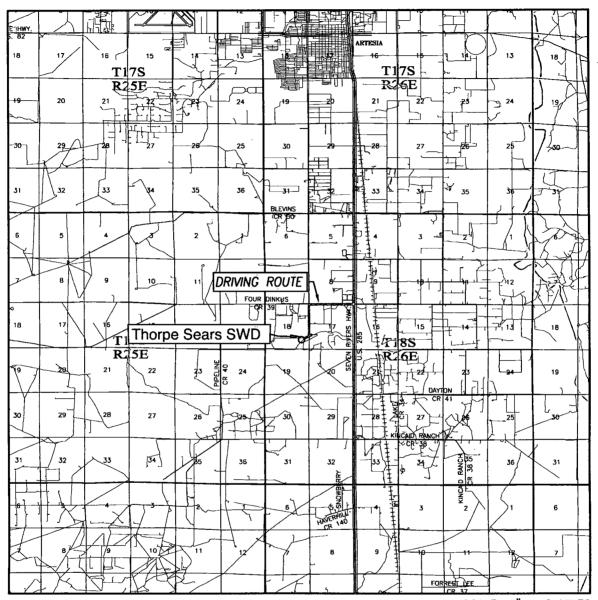
1500

1000

500



VICINITY MAP



SCALE: 1" = 2 MILES DRIVING ROUTE: SEE LOCATION VERIFICATION MAP

SEC18	<u> TWP. 18–S</u> RGE. <u>26–E</u>								
SURVEY_	N.M.P.M.								
COUNTY	EDDY STATE NEW MEXICO								
DESCRIP	TION <u>1094' FSL & 913' FEL</u>								
ELEVATIO	N3411'								
OPERATO	R GREAT WESTERN DRILLING COMPANY								
LEASE	Thorpe Sears SWD								



PROVIDING SURVEYING SERVICES
SINCE 1946
JOHN WEST SURVEYING COMPANY
412 N. DAL PASO HOBBS, N.M. 88240

N. DAL PASO HOBBS, N.M. 882 (575) 393-3117 www.jwsc.biz TBPLS# 10021000

NM OIL CONSERVATION

ARTESIA DISTRICT

NOV 2 0 2014

RECEIVED

Great Western Drilling Company Ogrid # 9338 Thorpe Sears SWD # 1 API # 30-015-20169 1034 FSL X 913 FEL Unit Letter"P", Section 18, T18S, R26E **Eddy County, New Mexico**

Great Western Drilling proposes to drill out cement plugs to original TD of 8970 feet and to drill to a new TD 10500 feet.

5 1/2" casing will be run and cemented at 9800 feet.

Original C102 dated August 15, 1968 was found to be in error. Well was surveyed in 2014 and new C102 is enclosed.

Well will be re-entered and new hole will be drilled using cut brine.