Form 3160-5 (August 2007)

■ Notice of Intent

Subsequent Report

☐ Final Abandonment Notice

UNITED STATES DEPARTMENT OF THE INTERIOR BUREAU OF LAND MANAGEMENT

FORM APPROVED OMB NO. 1004-0135 Expires: July 31, 2010

SUNDRY NOTICES AND REPORTS ON WELLS Do not use this form for proposals to drill or to re-enter an	NMLC029426B
abandoned well. Use form 3160-3 (APD) for such proposals.	6. If Indian, Allottee or Tribe

	II. Use form 3160-3 (APD) for such proposals.	6. If Indian, Allottee or Tribe Name
SUBMIT IN TRI	IPLICATE - Other instructions on reverse side.	7. If Unit or CA/Agreement, Name and/or No.
Type of Well Oil Well	her	8. Well Name and No. H E WEST B 25
Name of Operator LINN ENERGY	Contact: TERRY CALLAHAN E-Mail: tcallahan@linnenergy.com	9. API Well No. 30-015-05059
3a. Address 600 TRAVIS STREET, SUITE HOUSTON, TX 77002	3b. Phone No. (include area code) Ph: 281-840-4272	10. Field and Pool, or Exploratory GRAYBURG JACKSON;SR-Q-G-S
4. Location of Well (Footage, Sec., 7	C., R., M., or Survey Description)	11. County or Parish, and State
Sec 3 T17S R31E Mer NMP S 32.858200 N Lat, 103.850360		EDDY COUNTY, NM
12. CHECK APPI	ROPRIATE BOX(ES) TO INDICATE NATURE OF N	IOTICE, REPORT, OR OTHER DATA
TYPE OF SUBMISSION	TYPE OF ACTION	

13. Describe Proposed or Completed Operation (clearly state all pertinent details, including estimated starting date of any proposed work and approximate duration thereof. If the proposal is to deepen directionally or recomplete horizontally, give subsurface locations and measured and true vertical depths of all pertinent markers and zones. Attach the Bond under which the work will be performed or provide the Bond No. on file with BLM/BIA. Required subsequent reports shall be filed within 30 days following completion of the involved operations. If the operation results in a multiple completion or recompletion in a new interval, a Form 3160-4 shall be filed once testing has been completed. Final Abandonment Notices shall be filed only after all requirements, including reclamation, have been completed, and the operator has determined that the site is ready for final inspection.) NM OIL CONSERVATION

Plug Back

□ Deepen

☐ Fracture Treat

■ New Construction

Plug and Abandon

PLEASE FIND ATTACHED A COPY OF LINN'S H E WEST B 4 BATTERY (EDDY COUNTY, NM).

ARTESIA DISTRICT

■ Water Shut-Off

■ Well Integrity

m/Security Plan

Site Facility Diagra

THE WELLS INCLUDED IN THE ABOVE BATTERY ARE LISTED BELOW:

□ Acidize

☐ Alter Casing

Casing Repair

□ Change Plans

Convert to Injection

DEC 03 2014

API Well Name Well Number Type Lease Status 30-015-05059 H E WEST B #025 Oil Federal Active 30-015-25921 H E WEST B #031 Oil Federal Active 30-015-25989 H E WEST B #034 Oil Federal Active 30-015-26033 H E WEST B #041 Oil Federal Active 30-015-26044 H E WEST B #042 Oil Federal Active 30-015-26791 H E WEST B #049 Oil Federal Active 30-015-27109 H E WEST B #050 Oil Federal Active

Accepted for Record Purposes. RECEIVED Approval Subject to Onsite Inspection.

□ Production (Start/Resume)

□ Temporarily Abandon

■ Reclamation

Recomplete

☐ Water Disposal

Accepted for record AND NMOCD

 I hereby certify that the foregoing is true and correct Electronic Submission #226476 verified by the BLM Well Information System For LINN ENERGY, sent to the Carlsbad
Committed to AFMSS for processing by KURT SIMMONS on 12/03/2013 () Name(Printed/Typed) TERRY CALLAHAN **AUTHORIZED REPRESENTATIVE**

11/12/2013

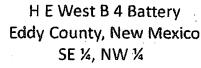
THIS SPACE FOR FEDERAL OR STATE OFFICE USE

Approved By Title Date Conditions of approval, if any, are attached. Approval of this notice does not warrant or certify that the applicant holds legal or equitable title to those rights in the subject lease which would entitle the applicant to conduct operations thereon Office


Title 18 U.S.C. Section 1001 and Title 43 U.S.C. Section 1212; make it a crime for any person knowingly and willfully to make to any department or agency of the United States any false, fictitious or fraudulent statements or representations as to any matter within its jurisdiction

Additional data for EC transaction #226476 that would not fit on the form

32. Additional remarks, continued

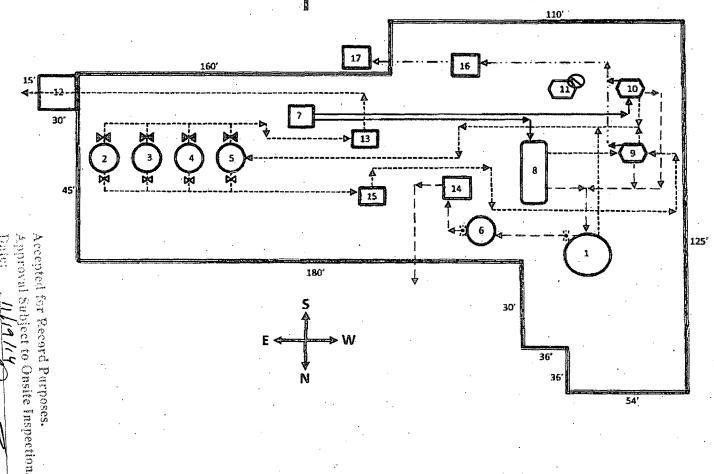


Sec 10 -T17S - R31E



Site Facility Diagram
Linn Operating, Inc.
Site Facility Plan Located at
Hobbs, New Mexico
Field Office
2130 West Bender
Hobbs, New Mexico 88240
Office Hours 7:00 AM-4:00 PM MST
Monday-Thursday and every other Friday.

Prepared by Jay McCraw Odessa, TX September 2012



Entrance

- Flow Line
- - Water Line
- ---- Oil Line
- Gas Line
- --- Burm
- Water Tank Valve
 Open not Sealed
- Open/Closed
 Sealed Closed or open for circulating
- Sealed Closed
- Other than for water drain Load Line Valve Sealed and or locked
- Out of Service
- 1-Fiberglass Gun Barrel 750 BBL
- 2-Welded Steel Tank 500 BBL # 42710
- 3-Welded Steel Tank 500 BBL # 112709
- 4-Welded Steel Tank 210 BBL # 960006
- 5-Welded Steel Tank 210 88L # 960005
- 6-Fiberglass Water Tank 210 BBL
- 7-Header
- 8-8 Ft X 15 Ft Free Water Knock Out
- 9-6 Ft X 20 Ft Heater Treater Production
- 10-4 Ft X 20 Ft Heater Treater Test
- 11-4 Ft X 20 Ft Heater Treater OOS
- 12-Plains Pipeline Lact Booster Pump
- 13-Lact Pump SN-042277020
- 14-Water Transfer Pump
- 15-Circulating Pump
- 16-Gas Compressor (Electric)
- 17-GSM Frontier Meter ID 061-65-001