Submit 3 Copies To Appropriate District State of New Mexico	Form C-103
Office Energy, Minerals and Natural Resou	WELL API NO. June 19, 2008
1625 N. French Dr., Hobbs, NM 87240 District II OIL CONSERVATION DIVIS	
District III 1301 W. Grand Ave., Artesia, NM 88210 1220 South St. Francis Dr.	5. Indicate Type of Lease
1000 Rio Brazos Rd., Aztec, NM 87410 Santa Fe, NM 87505	STATE x FEE
District IV 1220 S. St. Francis Dr., Santa Fe, NM	6. State Oil & Gas Lease No.
87505	
SUNDRY NOTICES AND REPORTS ON WELLS ((DO NOT USE THIS FORM FOR PROPOSALS TO DRILL OR TO DEEPEN OR PLUG B, DIFFERENT RESERVOIR. USE "APPLICATION FOR PERMIT" (FORM C-101) FOR SUC PROPOSALS.)	
1. Type of Well: Oil Well	8. Well Number
2. Name of Operator	9. OGRID Number
XTO Energy, Inc.	005380
3. Address of Operator	10. Pool name or Wildcat
200 N. Loraine, Ste. 800 Midland, TX 79701 4. Well Location	WC-015 G-07 S252906P; Upper WC
Unit Letter P : 200 feet from the South li	ine and 750 feet from the East line
Section 6 Township 25s Range 11. Elevation (Show whether DR, RKB,	29E NMPM County Eddy RT. GR. etc.)
11. Elevation (Snow whether DK, RKB,	Ar, On, etc.)
12. Check Appropriate Box to Indicate Nature of	f Notice Report or Other Data
	The state, respect, or e the Butture
NOTICE OF INTENTION TO:	SUBSEQUENT REPORT OF:
ERFORM REMEDIAL WORK PLUG AND ABANDON REMEDIA	AL WORK ALTERING CASING
	NCE DRILLING OPNS. P AND A
<u></u> '	CEMENT JOB
DOWNHOLE COMMINGLE	JEMEN 1005
OVINTIOLE GOIMMINGLE	
OTHER: Pool Change X OTHER:	
13. Describe proposed or completed operations. (Clearly state all pertinent det	ails, and give pertinent dates, including estimated date
of starting any proposed work). SEE RULE 1103. For Multiple Completi-	, , ,
or recompletion.	3-25-15
XTO Energy, Inc would like to request a pool change on the G	Soldenchild 6 State #1H to:
Pool Name: WC-015 G-07 S252906P; Upper Wolfacmp Pool Code: 98126	# ` ` ` ·
FOOI CODE: 98126	
This pool has been okay'd for this area by NMOCD istrict 1 H	Hobbs Geologist: Paul Kautz.
	NM OIL CONSERVAT
	ARTESIA DISTRICT
	APR 0 3 2015
Spud Date: Rig Release Date:	711111111111111111111111111111111111111
hereby certify that the information above is true and complete to the best of my	v knowledge and helief RECEIVED
\mathcal{A}_{1}	
IGNATURE ATTAIN KADARU TITLE	Regulatory Analyst DATE 4/1/2015
ype or print name <u>Stephanie Rabadue</u> E-mail address	e_rabadue@xtoenergy.com s:PHONE_432-620-6714_
/ >	
or State Use Only	- C
APPROVED BY	BSylewis on DATE 4/8/15

DISTRICT III

1000 Rio Brazos Road, Aziec, NM 8 P P R Phone: (505) 334-6178 Fax: (505) 334-6170

DISTRICT IV 1220 S. St. Francis Dr., Santa Fe, NM 87505 Phone. (505) 476-3460 Fax: (505) 476-365 ECEIVED

State of New Mexico

1625 N. French Dr., Hobbs, NM 88240

Phone: (575) 393-6161 Fax: (575) 293-0770 NSERVETION, Minerals & Natural Resources Department

SITS. First St., Artesis NN 88210

OIL CONSERVATION DIVISION

OIL CONSERVATION DIVISION State of New Mexico

1220 South St. Francis Dr. Santa Fe, New Mexico 87505

Form C-102 Revised August 1, 2011 Submit one copy to appropriate District Office

□AMENDED REPORT

WELL LOCATION AND ACREAGE DEDICATION PLAT

API Number	Pool Code	Pool Name			
30-015-43063	WC - OB (9-	-07 S25290607 / 1ppor W			
Property Code	Property Name	Woll Number			
(981210)	GOLDENCHILD 6 STATE	1H ·			
OGRIDNO.	Operator Name	Elevation			
006380	XTO ENERGY	2912'			

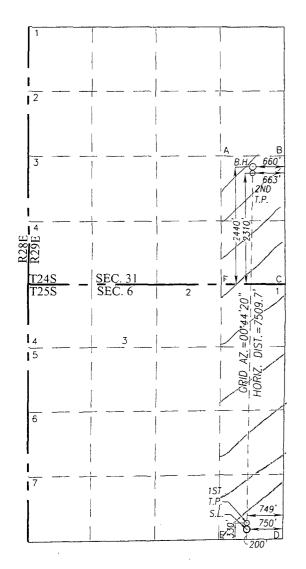
Surface Location

UL or lot No.	Section	Township	Range	Lot Idn	Feet from the	North/South line	Feet from the	East/West line	County
P	6	25-S	29-E		200	SOUTH	750	EAST	EDDY

Bottom Hole Location If Different From Surface

UL or lot No.	Section	Township	Range	Lot Idn	Feet from the	North/South line	Feet from the	East/West line	County
I	31	24-S	29-E		2440	SOUTH	660	EAST	EDDY
Dedicated Acres	Joint or	Infill C	onsolidation C	ode Ord	er No.	·		<u>.</u>	
240	239.4	7							

NO ALLOWABLE WILL BE ASSIGNED TO THIS COMPLETION UNTIL ALL INTERESTS HAVE BEEN CONSOLIDATED OR A NON-STANDARD UNIT HAS BEEN APPROVED BY THE DIVISION



SCALE: 1"=2000"

BOTTOM HOLE LOCATION BOTTOM HOLE LOCATION NAD 27 NME NAD 83 NME Y= 426832.3 N Y= 426890.8 N $\dot{x} = 639137.2 E$ X= 597953.0 E LAT.=32.173206° N LAT. = 32.173083° N LONG.=104.017243° W LONG.=104.016755° W

SECOND TAKE POINT SECOND TAKE POINT NAD 27 NME NAD 83 NME Y= 426702.4 N Y= 426760.9 N X= 639135.6 E X= 597951.4 E LAT.=32.172849° N LAT.=32.172726° N LONG. = 104.017250° W LONG. = 104.016762° W

CORNER COORDINATES TABLE NAD 27 NME

A - Y = 427057.5 N, X =597288.3 F - Y= 427063.5 N, X= 598610.7 E - Y= 424397.5 N, X= 598636.7 E - Y= 419138.4 N, X= 598604.7 Y= 419114.6 N, X= 597277.1 E Y= 424388.4 N, X= 597307.8 E

CORNER COORDINATES TABLE NAD 83 NME

427116.0 N, X= 638472.5 E Y= 427122.1 N, X= 639794.9 E Y= 424456.0 N, X= 639821.0 E Y= 419196.7 N, X= 639789.1 E - Y= 419172.9 N, X= 638461.4 E Y= 424446.9 N, X= 638492.0 E

FIRST TAKE POINT NAD 83 NME Y= 419513.3 N X= 639042.1 E LAT.=32.152927° N LONG.=104.017621' W


FIRST TAKE POINT NAD 27 NME Y= 419455.0 N X= 597857.7 E IAT = 32.152803° N LONG. = 104.017133° W

GEODETIC COORDINATES NAD 83 NME SURFACE LOCATION Y= 419383.4 N X= 639040.4 E LAT.=32.152570° N LONG. = 104.017627 W

GEODETIC COORDINATES NAD 27 NME SURFACE LOCATION Y= 419325.0 N X= 597856.0 E LAT.=32.152446° N LONG. = 104.017140° W

OPERATOR CERTIFICATION


I hereby certify that the information herein is true and complete to the best of my knowledge and belief, and that this organization either owns a working interest or unEDDYsed mineral interest in the land including the proposed bottom hole location or has a right to drill this well at this location pursuant to a contract with an owner of such mineral or working interest, or to a voluntary pooling agreement or a compulsory pooling order heretofore entered by the division.



- to badue & x-beneray.

SURVEYOR CERTIFICATION

I hereby certify that the well location shown on this plat was plotted from field notes of actual surveys made by me or under my supervision, and that the same is true and correct to the best of my belief.



JWSC W.O.: 15,11 0101