DISTRICT I
1625 N. French Dr., Hobbs, NM 88240
Phone: (575) 393-6161 Fax: (575) 393-0720
DISTRICT II
811 S. First St., Artesia, NM 88210
Phone: (575) 748-1283 Fax: (575) 748-9720
DISTRICT III
1000 Rio Brazos Road, Aztec, NM 87410
Phone: (505) 334-6178 Fax: (505) 334-6170
DISTRICT IV
1220 S. St. Francis Dr., Santa Fe, NM 87505
Phone: (505) 476-3460 Fax: (505) 476-3462

State of New Mexico NM OIL CONSERVATION State of New Mexico ARTESIA DISTRICT State of New Mexico ARTESIA DISTRICT 2 2015 Energy, Minerals & Natural Resources Department OIL CONSERVATION DIVISION 1220 South St. Francis Dr. RECEIVED Santa Fe, New Mexico 87505

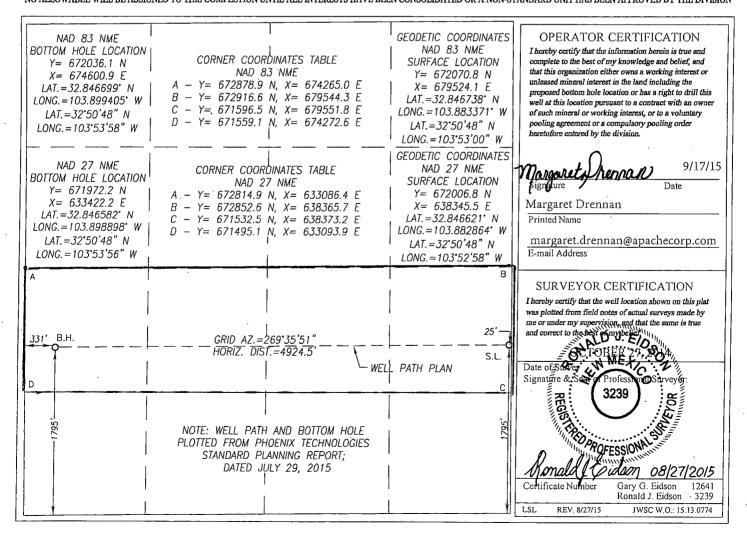
Form C-102
Revised August 1, 2011
Submit one copy to appropriate
District Office

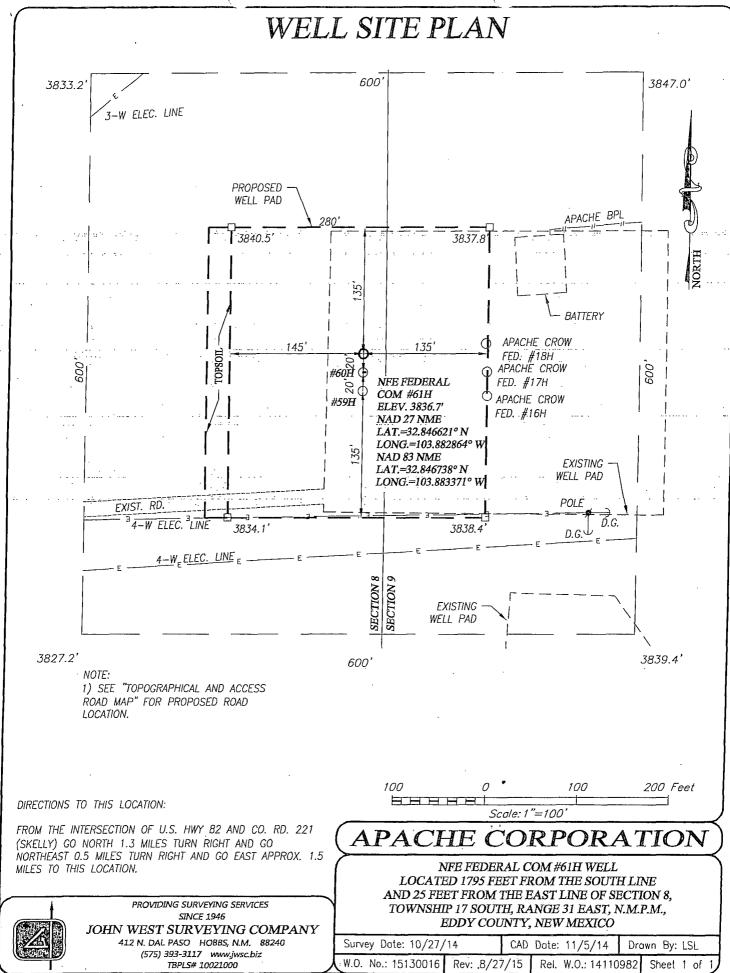


WELL LOCATION AND ACREAGE DEDICATION PLAT

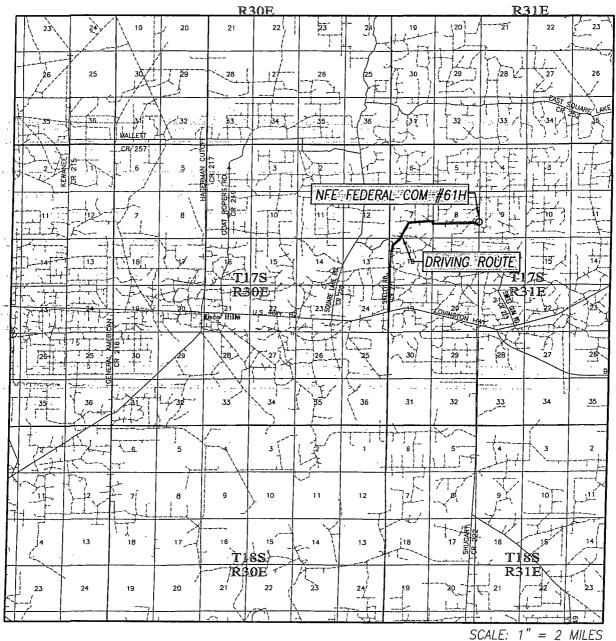
API Number 30-015-43250				Pool Code Pool Name 96831 Cedar Lake; Glorieta-Yeso						
Property Code 39330			Property Name NFE FEDERAL COM						Well Number 61H	
OGRID No. 873			Operator Name APACHE CORPORATION					l.	Elevation 3837'	
					Surface Locat	ion			•	
UL or lot No.	Section	Township	Range	Lot Idn	Feet from the	North/South line	Feet from the	East/West line	County	
Ι	8	17-S	31-E		1795	SOUTH	25	EAST	EDDY	
				Bottom Hole	e Location If Diff	erent From Surface				
UL or lot No.	Section	Township	Range	Lot Idn	Feet from the	North/South line	Feet from the	East/West line	County	
L	8	17-S	31-E		1795	SOUTH	331	WEST	EDDY	
Dedicated Acres	Joint or	Infill Co	onsolidation Co	ode Orde	er No.		·		·	
160										

NO ALLOWABLE WILL BE ASSIGNED TO THIS COMPLETION UNTIL ALL INTERESTS HAVE BEEN CONSOLIDATED OR A NON-STANDARD UNIT HAS BEEN APPROVED BY THE DIVISION





VICINITY MAP



DRIVING ROUTE: SEE TOPOGRAPHICAL AND ACCESS ROAD MAP

SEC. <u>8</u>	IWP. <u>17-S</u> RGE. <u>31-E</u>	_
SURVEY	N.M.P.M.	_
COUNTY	EDDY STATE NEW MEXIC	0
DESCRIPTION	I <u>1795' FSL & 25' FE</u>	L
ELEVATION _	3837'	
OPERATOR _	APACHE CORPORATION	
LEASE	NFE FEDERAL COM	_



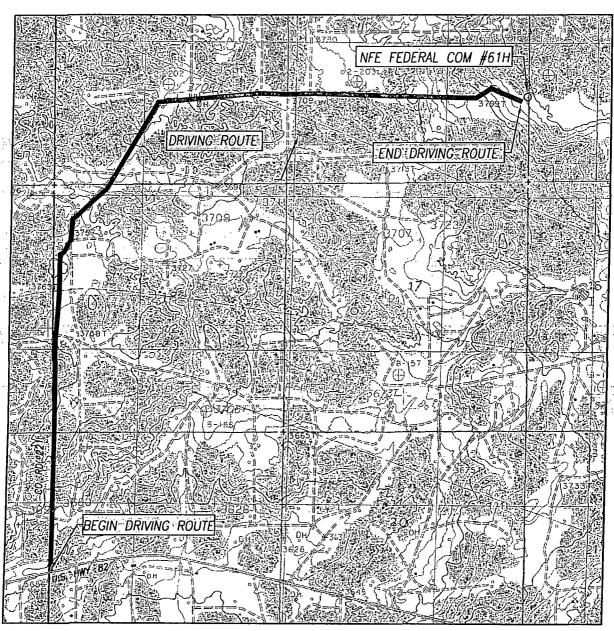
PROVIDING SURVEYING SERVICES

SINCE 1946

JOHN WEST SURVEYING COMPANY

412 N. DAL PASO HOBBS, N.M. 88240 (575) 393-3117 www.jwsc.biz TBPLS# 10021000

TOPOGRAPHICAL AND ACCESS ROAD MAP



SCALE: 1" = 2000'

CONTOUR INTERVAL: LOCO HILLS, N.M. -- 10'

SEC. 8 TWP. 17—S RGE. 31—E

SURVEY N.M.P.M.

COUNTY EDDY STATE NEW MEXICO

DESCRIPTION 1795' FSL & 25' FEL

ELEVATION 3837'

OPERATOR APACHE CORPORATION

LEASE NFE FEDERAL COM

U.S.G.S. TOPOGRAPHIC MAP

LOCO HILLS, N.M.

DIRECTIONS TO THIS LOCATION:

FROM THE INTERSECTION OF U.S. HWY 82 AND CO. RD. 221 (SKELLY) GO NORTH 1.3 MILES TURN RIGHT AND GO NORTHEAST 0.5 MILES TURN RIGHT AND GO EAST APPROX. 1.5 MILES TO THIS LOCATION.



PROVIDING SURVEYING SERVICES
SINCE 1946
HN WEST SURVEYING COMPANY

JOHN WEST SURVEYING COMPANY
412 N. DAL PASO HOBBS, N.M. 88240
(575) 393-3117 www.jwsc.biz
TBPLS# 10021000