
Form 3160-5	UNIT	ED STATES	OC	D Artesia	1		APPROVED	
(March 2012)	NT OF THE INTERIOR				OMB No. 1004-0137 Expires: October 31, 2014			
BUREAU OF LAND MANAGEME			GEMENT			5. Lease Serial No. NMLC-029395B		
	RY NOTICES A				6. If Indian, All		Name	
	this form for pr vell. Use Form				1			
	UBMIT IN TRIPLIC				7. If Unit of CA	/Agreement, N	Name and/or No.	
Type of Well								
Cil Well Gas Well Other						8. Well Name and No. LEE FEDERAL #79		
2. Name of Operator Apache Corporation				· · ·	9. API Well No 30-015-42190			
3a. Address 303 Veterans Airpark Ln #3000 yidland, TX 79705			Phone No. (include 32-818-1167	area code)	10. Field and Po Red Lake; Glo	-	-	
Location of Well (Footage, 1 , Sec. 20, T17S, R31E, 1710'FSL&	Sec., T., R., M., or Surve				11. County or P	arish, State	·	
_, Sec. 20, T17S, R31E, 1710" FSL &	330' FWL				Eddy, NM			
12.	CHECK THE APPRO	OPRIATE BOX(ES) TO INDICATE 1	NATURE OF	F NOTICE, REPORT OF	OTHER DA	 ТА	
TYPE OF SUBMISSION	J			TYPE OF ACTION			<u> </u>	
Notice of Intent	Acidize	e	Deepen]	Production (Start/Resu	me)	Water Shut-Off	
_		-	Fracture Treat	-			Well Integrity	
Subsequent Report		-	New Construc		Recomplete Temporarily Abandon	L_J	Other	
Final Abandonment Notic		rt to Injection	Plug Back	<u>ן</u>	Water Disposal			
Attach the Bond under whi following completion of th testing has been completed determined that the site is n	ch the work will be pe e involved operations, . Final Abandonment eady for final inspection	ete horizontally, rformed or provid If the operation Notices must be f on.)	give subsurface locat de the Bond No. on fi results in a multiple c filed only after all req	tions and mea ile with BLM completion or	asured and true vertical d I/BIA. Required subsequ r recompletion in a new in ncluding reclamation, hav	epths of all per ent reports mu aterval, a Form we been comple	n 3160-4 must be filed one eted and the operator has	
Attach the Bond under whi following completion of th testing has been completed determined that the site is n	ch the work will be pe e involved operations, . Final Abandonment eady for final inspection	ete horizontally, rformed or provid If the operation Notices must be f on.)	give subsurface locat de the Bond No. on fi results in a multiple c filed only after all req	tions and mea ile with BLM completion or	asured and true vertical d I/BIA. Required subsequ r recompletion in a new in ncluding reclamation, hav	epths of all per ent reports mu aterval, a Form	riment markers and zones ast be filed within 30 days in 3160-4 must be filed one eted and the operator has 11/20/15 record	
Attach the Bond under whi following completion of th testing has been completed determined that the site is n	ch the work will be pe e involved operations. . Final Abandonment eady for final inspection n completed. Please	ete horizontally, rformed or provid If the operation in Notices must be f on.) see attachemer	give subsurface locat de the Bond No. on fi results in a multiple c filed only after all req nts.	tions and meri ite with BLM completion or puirements, in cepted t	asured and true vertical d I/BIA. Required subsequ r recompletion in a new in ncluding reclamation, hav	epths of all per ent reports mu nterval, a Form re been complet apted for NMOC	riment markers and zones ist be filed within 30 days in 3160-4 must be filed one eted and the operator has 11/20/15 record D	
Attach the Bond under whi following completion of th testing has been completed determined that the site is n	ch the work will be pe e involved operations. . Final Abandonment eady for final inspection n completed. Please	ete horizontally, rformed or provid If the operation in Notices must be f on.) see attachemer OIL CONSE ARTESIA DJS	give subsurface locat de the Bond No. on fi results in a multiple c filed only after all req nts. ERVATIONACC TRICT API	tions and meri ite with BLM completion or juirements, it cepted to proval \$	asured and true vertical d I/BIA. Required subsequ r recompletion in a new in ncluding reclamation, hav ,	epths of all per ent reports mu nterval, a Form re been complete apted for NMOC poses. ite Inspe	riment markers and zones ast be filed within 30 days in 3160-4 must be filed on eted and the operator has in 20/15 record D	
Attach the Bond under whi following completion of th testing has been completed determined that the site is n	ch the work will be pe e involved operations. . Final Abandonment eady for final inspection n completed. Please	ete horizontally, rformed or provid If the operation in Notices must be f on.) see attachemer	give subsurface locat de the Bond No. on fi results in a multiple c filed only after all req nts. ERVATIONACC TRICT API 2015 If E	cepted f proval S LM Obj	asured and true vertical d f/BIA. Required subsequ r recompletion in a new in ncluding reclamation, hav ,	epths of all per ent reports mu nterval, a Form re been comple apted for NMOC poses. ite Inspe t achieve	rinent markers and zones as be filed within 30 days in 3160-4 must be filed on eted and the operator has $\frac{1}{20}/15^{-1}$ record D ection. ed,	
Attach the Bond under whi following completion of th testing has been completed determined that the site is n	ch the work will be pe e involved operations. . Final Abandonment eady for final inspection n completed. Please	ete horizontally, rformed or provid If the operation in Notices must be f on.) see attachemer OIL CONSE ARTESIA DIST NOV 16	give subsurface locat de the Bond No. on fi results in a multiple c filed only after all req nts. ERVATIONACC TRICT API 2015 If B adc Dat	cepted f proval S LM Obj	asured and true vertical d VBIA. Required subseque r recompletion in a new in ncluding reclamation, have for Record Pur Subject to Ons jectives are no work may be r 1.7-1.5	epths of all per ent reports mu nterval, a Form re been complete apted for NMOC poses. ite Inspet t achieve equired.	riment markers and zones ist be filed within 30 days in 3160-4 must be filed on eted and the operator has 11/20/15 record D ection. ed,	
Attach the Bond under whi following completion of th testing has been completed determined that the site is n	ch the work will be pe e involved operations. . Final Abandonment eady for final inspection n completed. Please	ete horizontally, rformed or provid If the operation in Notices must be f on.) see attachemer OIL CONSE ARTESIA DJS	give subsurface locat de the Bond No. on fi results in a multiple c filed only after all req nts. TRICT App 2015 If B actor Dat ED	cepted f proval S LM Obj	asured and true vertical d I/BIA. Required subseque r recompletion in a new in ncluding reclamation, hav for Record Pur Subject to Ons jectives are no work may be r I/. 7-/5	epths of all per ent reports mu nterval, a Form re been complete apted for NMOC poses. ite Inspet t achieve equired.	riment markers and zones ist be filed within 30 days in 3160-4 must be filed on eted and the operator has 11/20/15 record D ection. ed,	
Attach the Bond under whi following completion of th testing has been completed determined that the site is n	ch the work will be pe e involved operations. . Final Abandonment eady for final inspection n completed. Please	ete horizontally, rformed or provid If the operation in Notices must be f on.) see attachemer OIL CONSE ARTESIA DIST NOV 16	give subsurface locat de the Bond No. on fi results in a multiple c filed only after all req nts. TRICT App 2015 If B actor Dat ED	cepted f proval S LM Obj ditional ce:	asured and true vertical d VBIA. Required subseque r recompletion in a new in ncluding reclamation, have for Record Pur Subject to Ons jectives are no work may be r 1.7-1.5	epths of all per ent reports mu nterval, a Form re been complete apted for NMOC poses. ite Inspet t achieve equired.	riment markers and zones ist be filed within 30 days in 3160-4 must be filed on eted and the operator has 11/20/15 record D ection. ed,	
Attach the Bond under whi following completion of th testing has been completed determined that the site is n interim reclamation has been	ch the work will be pe e involved operations. . Final Abandonment eady for final inspection n completed. Please NM	ete horizontally, rformed or provid If the operation in Notices must be f on.) see attachemer OIL CONSE ARTESIA DIS NOV 16 RECEIV	give subsurface locat de the Bond No. on fi results in a multiple o filed only after all req nts. TRICT App 2015 If B ado ED Dat Sig	cepted f proval S LM Obj ditional ce:	asured and true vertical d VBIA. Required subseque r recompletion in a new in ncluding reclamation, have for Record Pur Subject to Ons jectives are no work may be r 1.7-1.5	epths of all per ent reports mu nterval, a Form re been complete apted for NMOC poses. ite Inspet t achieve equired.	riment markers and zones ist be filed within 30 days in 3160-4 must be filed on eted and the operator has 11/20/15 record D ection. ed,	
Attach the Bond under whi following completion of th testing has been completed determined that the site is n Interim reclamation has been 14. 1 hereby certify that the foreg	ch the work will be pe e involved operations. . Final Abandonment eady for final inspection n completed. Please NM	ete horizontally, rformed or provid If the operation in Notices must be f on.) see attachemer OIL CONSE ARTESIA DIS NOV 16 RECEIV	give subsurface locat de the Bond No. on fi results in a multiple c filed only after all req nts. ERVATIONACC TRICT App 2015 If E 2015 Jf E Dat ED Sig	cepted f proval S LM Obj ditional se:	asured and true vertical d VBIA. Required subseque r recompletion in a new in ncluding reclamation, have for Record Pur Subject to Ons jectives are no work may be r 1.7-1.5	epths of all per ent reports munterval, a Form rebeen complete MD apted for NMOC rposes. ite Inspet t achieve equired.	riment markers and zones ist be filed within 30 days in 3160-4 must be filed on eted and the operator has 11/20/15 record D ection. ed,	
Attach the Bond under whi following completion of th testing has been completed determined that the site is n Interim reclamation has been 14. 1 hereby certify that the foreg	ch the work will be pe e involved operations. Final Abandonment eady for final inspection completed. Please NMC	ete horizontally, rformed or provid If the operation in Notices must be f on.) see attachemer OIL CONSE ARTESIA DIS NOV 16 RECEIV	give subsurface locat de the Bond No. on fi results in a multiple of filed only after all req nts. TRICT App 2015 If B ado ED Sig	cepted f proval S LM Obj ditional se:	asured and true vertical d I/BIA. Required subsequer recompletion in a new in neluding reclamation, have for Record Pure Subject to Ons jectives are no work may be r I/. 7-/ 5 definition work may be r	epths of all per ent reports munterval, a Form rebeen complete MD apted for NMOC rposes. ite Inspet t achieve equired.	riment markers and zones ist be filed within 30 days in 3160-4 must be filed on eted and the operator has 11/20/15 record D ection. ed,	
Attach the Bond under whi following completion of th testing has been completed determined that the site is n Interim reclamation has been Interim reclamation ha	ch the work will be pe e involved operations. . Final Abandonment eady for final inspection in completed. Please NMC	ete horizontally, rformed or provid If the operation in Notices must be f on.) see attachemer OIL CONSE ARTESIA DIS NOV 1 6 RECEIV Name (Printed/T)	give subsurface locat de the Bond No. on fi results in a multiple of filed only after all req nts. ERVATIONACO TRICT App 2015 If B ado ED Sig yped) Title Date	cepted f proval S built on al proval S built on al proval S built on al ce: nature: Project Env 07/06/2015	asured and true vertical d I/BIA. Required subsequer recompletion in a new in neluding reclamation, have for Record Pure Subject to Ons jectives are no work may be r I/. 7-/ 5 definition work may be r	epths of all per ent reports munterval, a Form rebeen complete MD apted for NMOC rposes. ite Inspet t achieve equired.	riment markers and zones ist be filed within 30 days in 3160-4 must be filed on eted and the operator has 11/20/15 record D ection. ed,	
Attach the Bond under whi following completion of th testing has been completed determined that the site is r Interim reclamation has been Interim reclamation ha	ch the work will be pe e involved operations. . Final Abandonment eady for final inspection in completed. Please NMC	ete horizontally, rformed or provid If the operation in Notices must be f on.) see attachemer OIL CONSE ARTESIA DIS NOV 1 6 RECEIV Name (Printed/T)	give subsurface locat de the Bond No. on fi results in a multiple of filed only after all req nts. ERVATIONACO TRICT App 2015 If B ado ED Sig yped) Title Date	cepted f proval S built on al proval S built on al proval S built on al ce: nature: Project Env 07/06/2015	asured and true vertical d //BIA. Required subsequer recompletion in a new in neluding reclamation, have for Record Pure Subject to Ons jectives are no work may be r //. 7-/ 5 demonstration tronmental Scientist - A	epths of all per ent reports munterval, a Form rebeen complete MD apted for NMOC rposes. ite Inspet t achieve equired.	riment markers and zones ist be filed within 30 days in 3160-4 must be filed on eted and the operator has 11/20/15 record D ection. ed,	
Attach the Bond under whi following completion of th testing has been completed determined that the site is n Interim reclamation has been Interim reclamation ha	ch the work will be pe e involved operations. Final Abandonment eady for final inspection in completed. Please NM (oing is true and correct. <u>Internet in the second correct</u> . <u>Internet in the second correct</u> . THI	ete horizontally, rformed or provid If the operation in Notices must be f on.) see attachemer OIL CONSE ARTESIA DIS NOV 1 6 RECEIV Name (Printed/T) S SPACE F(this notice does not	give subsurface locat de the Bond No. on fi results in a multiple of filed only after all req ints. ERVATIONA co TRICT App 2015 If E ado Date Date Date DR FEDERAL Date	cepted f proval S built on al proval S built on al proval S built on al ce: nature: Project Env 07/06/2015	asured and true vertical d //BIA. Required subsequer recompletion in a new in neluding reclamation, have for Record Pure Subject to Ons jectives are no work may be r //. 7-/ 5 demonstration tronmental Scientist - A	epths of all per ent reports munterval, a Form rebeen complete MD apted for NMOC rposes. ite Inspet t achieve equired.	riment markers and zones ist be filed within 30 days in 3160-4 must be filed on eted and the operator has 11/20/15 record D ection. ed,	
Attach the Bond under whi following completion of th testing has been completed determined that the site is r Interim reclamation has been 14. I hereby certify that the foreg Jennifer Van Curen Signature Approved by Conditions of approval, if any, are	ch the work will be pe e involved operations. Final Abandonment eady for final inspection completed. Please NMC oing is true and correct.	ete horizontally, rformed or provid If the operation in Notices must be fon.) see attachemer OIL CONSE ARTESIA DIS NOV 1 6 RECEIV Name (Printed/T) S SPACE FO this notice does not hts in the subject la	give subsurface locat de the Bond No. on fi results in a multiple of filed only after all req iled only after all req ints. ERVATIONA co TRICT App 2015 If E ado Date Date DR FEDERAL OR FEDERAL OU Warrant or certify ease which would	cepted f proval S SLM Obj ditional se: nature: Project Env 07/06/2015 OR STAT	asured and true vertical d //BIA. Required subsequer recompletion in a new in ncluding reclamation, have ,	epths of all per ent reports munterval, a Form re been complete apted for NMOC poses. ite Inspect t achieve equired. Q. Q.	riment markers and zones as be filed within 30 days in 3160-4 must be filed ond eted and the operator has in 20/15 record D ection. ed,	


•

APACHE CORPORATION INTERIM RECLAMATION

LEE FEDERAL #79; L. Sec. 20, T17S, R31E; 1710' FSL & 330' FWL; 30-015-42190; NMLC-029395B



Overview of well pad at entrance on SE corner



East side of well pad showing new caliche delivered for construction of berm.



i

APACHE CORPORATION INTERIM RECLAMATION



South end of well pad showing fresh material delivered for construction of berms.




North side of well pad showing IR area and berm between well pad and IR.



1.

APACHE CORPORATION INTERIM RECLAMATION



West side of well pad showing IR and berming between IR and well pad.



Corners rounded off to gain more in reclamation since these areas are not used for daily operations.

Remaining surface needed for daily operations is 201' x 175' or 0.81 acres.

Other information: well pad clean of spills, pump jack shale green, and secondary containment netted.

