			OCD Arte	ะรโซ			
Form 3160-5 UNITED STATES (March 2012) DEPARTMENT OF THE INTERIOR BUREAU OF LAND MANAGEMENT				FORM APPROVED OMB No. 1004-0137 Expires: October 31, 2014 5. Lease Serial No. 4 ( 4 4 4			
					5. Lease Serral MO. NMCC - 0787753		
SUNDRY NOTICES AND REPORTS ON WELLS Do not use this form for proposals to drill or to re-enter an abandoned well. Use Form 3160-3 (APD) for such proposals.					6. If Indian, Allottee or Tribe Name		
SUBMIT IN TRIPLICATE - Other instructions on page 2.				7. If Unit of CA/Agreement, Name and/or No.			
I. Type of Well Gas Well Other					8. Well Name and No. BARNSDALL FEDERAL		
2. Name of Operator Apache Corporation				·····	9, API Well No. 30	015-47264	
3a. Address 303 Veterans Alipark Ln #3000 Midland, TX 79705			(include area	code)	10 Field and Pool or E	Exploratory Area	~
Midland, TX 79705 432-818-1167 4. Location of Well (Footage, Sec., T.R., M., or Survey Description)			11, County or Parish,				
HS'FUL- 90'FEL		7 717	<u>s R 29</u>	E	Eddy, NM		
12. CHEC	K THE APPROPRIATE BOX	(ES) TO IND	ICATE NATL	JRE OF NOTIC	e, report or oth	ER DATA	-
TYPE OF SUBMISSION TYPE OF AC					ION		-
Notice of Iment	Acidize	Alter Casing Fracture Treat Z Rec			uction (Start/Resume) innation	Water Shut-Off Wetl Integrity	-
Subsequent Report	Casing Repair			Reco	mplete	Other	
Final Abandonment Notice	Change Plans		Plug and Abandon Plug Back		Temporarily Abandon Water Disposal		-
determined that the site is ready for Interim reclamation has been compl		nts.					
NM OIL CONSERV ARTESIA DISTRIC NUV 1 6 2015 ACCEPTED TO TOCOTO NMOCD RECEIVED			5 5	Accepted for Record Purposes. Approval Subject to Onsite Inspection. If BLM Objectives are not achieved, additional work may be required. Date: //-/2-/S Signature: Annes A. Comm			
14. I hereby certify that the foregoing is true and correct. Name (Printed/T)ped)							
Bruce Baker			Title Environmental Technician				
Signature Bruce Bally			Date				
	THIS SPACE FO	OR FEDE	RAL OR S	STATE OFF			_
Approved by Conditions of approval, if any, are attached. Approval of this notice does not warrant or c that the applicant holds legal or equitable title to those rights in the subject lease which we entitle the applicant to conduct operations thereon.					Ĩ	Date	-
Title 18 U.S.C. Section 1001 and Title 43 ficilitious or fraudulent statements or repre	U.S.C. Section 1212, make it a cr			y and willfully t	o make to any departmen	I or agency of the United States any fals	<b>—</b>
(Instructions on page 2)							=

· .

.


ē

1

٠

## **APACHE CORPORATION INTERIM RECLAMATION**

## BARNSDALL FEDERAL #20; S.27,T17S,R29E; 715' FNL & 900' FEL; 30-015-42364; NMLC-028775B



OVERVIEW OF WELL PAD OF WELL PAD




WEST EDGE OF WELL PAD. POLY LINE RUNS ACROSS CENTER SO CREW PUSHED SOIL UP TO RESEMBLE LANDSCAPE OVER TIME AND ALSO CONCEAL LINE. BERMED AND SEEDED.



## **APACHE CORPORATION INTERIM RECLAMATION**



SOUTH EDGE OF WELL PAD. THIS AREA IS RECLAIMED TO MATCH EXTERIOR LANDSCAPE. THIS AREA HAS BEEN SEEDED.




THIS IS ON THE SOUTH SIDE (PASTURE SIDE) SHOWING BERM TO PROTECT IR.

....



2

## **APACHE CORPORATION INTERIM RECLAMATION**



EAST EDGE OF WELL PAD. THIS IS ALONG THE ROAD, BUT RECLAIMED ANYWAY SINCE IT IS NOT NEEDED. BERMED AND SEEDED.

REMAINING SURFACE FOR DAILY OPERATIONS IS 225' X 170' (0.88ac).

OTHER INFORMATION: WELL PAD CLEAN OF TRASH AND CONTAMINANTS, PUMP JACK SHALE GREEN

