Form 3160-5 (March 2012)

OCD ArtesiSERVATION UNITED STATES OIL CONSERVATION DEPARTMENT OF THE INTERIORRESIA DISTRICT BUREAU OF LAND MANAGEMENT BUREAU OF LAND MANAGEMENT 16 2015

OMB No. 1004-0137 Expires: October 31, 2014 S. Lease Serial No.

FORM APPROVED

SUNDRY NOTICES AND REPORTS ON WELLS Do not use this form for proposals to drill or to re-enter all bandoned well. Use Form 3160-3 (APD) for such proposals.

VMLC-029 6. If Indian, Allottee or Tribe Name

		·· ···············			
•	T IN TRIPLICATE - Other	7, If Unit of CA/Agree	7. If Unit of CA/Agreement, Name and/or No.		
I. Type of Well Oil Well Gas Well Other			8. Well Name and No. TOWY FEDERAL #		
2. Name of Operator Apache Corporation			-015-41989		
303 Veterans Airpark Ln #3000		3b. Phone No. (inchide area co 432-818-1167	ode) 10. Field and Pool or E Cedar Lake	10. Field and Pool or Exploratory Area	
4. Location of Well (Footage, Sec., T., 1650 FSL + 8	R., M., or Survey Description) T3.SEC18 T17S		E Eddy, NM	
12. CHEC	K THE APPROPRIATE BO	OX(ES) TO INDICATE NATUR	LE OF NOTICE, REPORT OR OTH	ER DATA	
TYPE OF SUBMISSION TY			YPE OF ACTION		
Notice of Intent	Acidize Alter Casing	Deepen Fracture Treat	Production (Start/Resume) Reclamation	Water Shut-Off Well Integrity	
Subsequent Report	Casing Repair Change Plans Convert to Injection	New Construction Plug and Abandon Plug Back	Recomplete Temporarily Abandon Water Disposal	Other	
Interim reclamation has been comp	leted. Please see attachen	nents.		•	
ii . Luop) /// led for record NMOCD	A If a C	accepted for Record approval Subject to BLM Objectives are dditional work may Date: 1/-7-/5	Onsite Inspection. e not achieved, be required.	
14. I hereby certify that the foregoing is t	rue and correct. Name (Printer	d(T)(ped)			
Bruce Baker		Title Environ	mental Technician		
Signature Buck Be	Lu	Date			

that the applicant holds legal or equitable title to those rights in the subject lease which would entitle the applicant to conduct operations thereon. Title 18 U.S.C. Section 1001 and Title 43 U.S.C. Section 1212, make it a crime for any person knowingly and willfully to make to any department or agency of the United States any false, fictitious or fraudulent statements or representations as to any matter within its jurisdiction.

Office


THIS SPACE FOR FEDERAL OR STATE OFFICE USE

Conditions of approval, if any, are allached. Approval of this notice does not warrant or certify

Approved by

APACHE CORPORATION INTERIM RECLAMATION

TONY FEDERAL 48; S.18,T17S,R31E; 1650' FSL & 800' FWL; 30-015-41989; NMLC-029395A




OVERVIEW OF WELL PAD




NORTH EDGE OF WELL PAD ALONG ENTRANCE.CORNERS HAVE BEEN ROUNDED OFF TO PREVENT EROSION AND ALSO GAIN MORE RECLAMATION OF AREA THAT WILL NOT BE NEEDED FOR DAILY OPERATIONS



APACHE CORPORATION INTERIM RECLAMATION



EAST EDGE OF WELL PAD BEHIND PUMPJACK



SOUTH AREA BETWEEN APACHE AND LINN WELL. SAND DUNE REPLACED TO RESTORE NATURAL LANDSCAPE.

WELL PAD IS 180' X 190' (0.79ac).

OTHER INFORMATION: WELL PAD CLEAN OF TRASH AND CONTAMINANTS, PUMP JACK SHALE GREEN

