District I 1625 N. French Dr., Hobbs, NM 88240 District II 811 S., First St., Artesia, NM 88210 District III '\ 1000 Rio Brazos Rd., Aztec, NM 87410 District IV ~ -1220 S. St. Francis Dr., Santa Fe, NM 87505

.

State of New Mexico Energy, Minerals & Natural Resources

> Oil Conservation Division 1220 South St. Francis Dr. Santa Fe, NM 87505

Form C-104 Revised August 1, 2011

Submit one copy to appropriate District Office

AMENDED REPORT

	I.	RE	QUE	ST FO	R ALL	OWABLE A	AND AUTH	łOF	RIZATION	тот	RANSP	ORT		
Operator Key Energy									<sup>2</sup> OGRID Nu	mber	19797			
P. O. Box 9 Eunice, NM	9								<sup>3</sup> Reason for Sale Skim Oi					
20 015 22402				ol Name 5/1/67		<sup>6</sup> Pool Code 96100								
<sup>7</sup> Property 0 016521	Code		<sup>8</sup> Pro BKE	operty Na CSWD #1	me	autare)					<sup>9</sup> Well Number #1			
II. <sup>10</sup> Sur	face I	locatio	n											
Ul or lot no.SectionTownshipH1323S			•	Range 27E	Lot Idn	Feet from the 2310			Feet from the 860	East/ E	East/West line Count E Eddy			
11 Bot	ttom H	Hole La	ocatio	n		L								
UL or lot no.			nship	Range	Lot Idn	Feet from the	North/South	line	Feet from the	eet from the East/Wes		County		
<sup>12</sup> Lse Code	<sup>13</sup> Pro	<u>l</u> ducing Ma Code	ethod		nnection ate	<sup>15</sup> C-129 Pern	nit Number	<sup>16</sup> C	C-129 Effective	Date	<sup>17</sup> C-12	<sup>7</sup> C-129 Expiration Date		
III. Oil a	nd Ga	s Tran	isport	ers			•					i i		
<sup>18</sup> Transpor OGRID			-			<sup>19</sup> Transpor and Ad				-		<sup>20</sup> O/G/W		
251346					I	Dorado Transpo 9101 Up Ri			28	370	46	2809182		
	21 12 12 - 14					Corpus Christi,	Texas 78403							
								ON	SERVATION			<u>.</u>		
<u> </u>							ARTES	JA D	ISTRICT		=	· · · · · · · · · · · · · · · · · · ·		
							D <sub>L</sub> J	14	2015		····	and the second		
	25						REC	CEIV	VED					
1	1.000													

## IV. Well Completion Data

<sup>21</sup> Spud Date	<sup>22</sup> Ready Date	<sup>23</sup> TD	<sup>24</sup> PBTD	<sup>25</sup> Perforations	<sup>26</sup> DHC, MC		
<sup>27</sup> Hole Size	28 Casin	<sup>28</sup> Casing & Tubing Size		t	<sup>30</sup> Sacks Cement		
	<u> </u>						


. 2.

V. Well Test Data

<sup>31</sup> Date New Oil	<sup>32</sup> Gas Delivery Date	<sup>33</sup> Test Date	<sup>34</sup> Test Length	<sup>35</sup> Tbg. Pressure	<sup>36</sup> Csg. Pressure				
<sup>37</sup> Choke Size	<sup>38</sup> Oil	<sup>39</sup> Water	<sup>40</sup> Gas		<sup>41</sup> Test Method				
been complied with a complete to the best of	t the rules of the Oil Conserv and that the information gives of my knowledge and belief.	vation Division have 1 above is true and		CONSERVATION DIVIS					
Signature:	Blenns_		Approved by: Accepted for record						
Printed name Sam Blevins			Title:	NMOCD					
Title: Arca Manager			Approval Date:	12-14-15					
E-mail Address: sblevins@keyenergy.	com								
Date 12/10/2015	Phone: 575-394-1395								

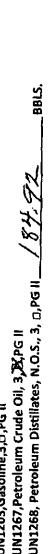
÷.2

Jucket # 1-1631409574



THIS TICKET COVERS ALL CLAIMS FOR ALLOWANCE. THE OIL REPRESENTED BY THIS TICKET WAS RECEIVED AND RUN AS THE PROPERTY OF DORADO TRANSPORTATION, LLC.

EMERGENCY CONTACT: 1-800-424-9300 CHEMTREC



...




## 9101 UP RIVER ROAD P.O. BOX 578 CORPUS CHRISTI, TX 78403

AREA	DRIVER	NO.	TRUCK	NQ.	TRALER N	0.		KET MBER		
ů.	1	91	17	ξų.	, 4	•2	Ę	31085	د رېځ	
LEAS	E NO.	DES	if #	—	DEST. N	we		<u></u>		
15 Jul	6101	2	· 1 3		D-1	4-				
	e e i	- NE	.t .	5	±AV €	r: 10	- I.J.			
OWNER										BBLS.
LEASE										<b>6</b>
				;	_			•		
MONT		<u>-</u>	YEAR	T	METER	NO OF	1		_	
. 1		년								
TANK		T	NK HEI	ант		NK SIZ	Ē	1		X
1						jî .				20
	QRAVITY		P	B.	S. & W.	BOT	TOM	THIEFING		N
τ.	I	<i>t</i> -E-		1	. Set	1		11		=
	EAL NO.'S	-	-+F [] []		*		F VEL		<u>IN.</u>	5
OFF	يني <u>ب</u> ر ا	- -	15	Г.   .	FT. 1	N.	× N	TEMP	*F	ີ ຕໍ
ON			211						<u> </u>	þg
	11.~0) 7		+	Ļ	1 );	·	۲ <u>ر.</u> ا		*F	Ϋ́o,
157.	124		ł		A	· /	(	1.		Dil, 3 Ites,
MEAS.			anu	BER:	140	P	<u>th</u>	a		de (
SHUT LL, LL, LL, LL, LL, LL, LL, LL, LL, LL				OWNERS WITNESS:						
	- · ,		GAU		J.	, <b>,</b>	r		 Gasoline	Petroleu
SHUT	· ·		OWN	1					UN1203.Gasoline.3.0.PG II	UN1267, Petroleum Crude Oil, 3, Ţ6 II UN1268, Petroleum Distillates, N.O.S., 3, D,PG

THIS TICKET COVERS ALL CLAIMS FOR ALLOWANCE, THE OIL REPRESENTED BY THIS TICKET WAS RECEIVED AND RUN AS THE PROPERTY OF DORADO TRANSPORTATION, LLC.

•

EMERGENCY CONTACT: 1-800-424-9300 CHEMTREC



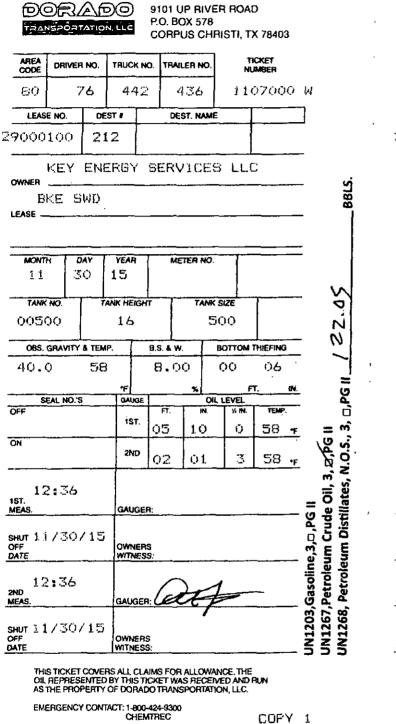
EMERGENCY CONTACT: 1-600-424-9300 CHEMTREC

COPY 1

EMERGENCY CONTACT: 1-800-424-9300 CHEMTREC

COPY 1





HIGH BS&W

I

DORADO

TRAN	ISPORT	ATION	LC			OX 57 PUS C		STI, T	X 7840	3	
AREA	DRIVER	NO.	TRUCK	NO.	TRA	ILER N	<b>)</b> .		icket Umber		
80		76	44	442		436		1107		00	W
LEAS	ENO.	DE	ST #	A	DE	ST. NA	ME				1
29000	00 ti	2	12								-
ŀ	EY I	ENE	RGY	SE	RV	ICE	S	Li.C	ـــــــــــــــــــــــــــــــــــــ		-
owner Bk	e si	ND									
LEASE											
MONT	N 7 0	AY	YEAR		-	ETER N	0				•
11	30		15				<b>.</b>				1
TANK	NO.	T/	NK HEIG	IHT	Т	TA	NK S	ZE	T		0
0050	0		16			ļ	300	Э			22.05
OBS.	GRAVITY	& TEM	Р	B.S. & W. BOTT				NOTION	THEFIN	6	
40.0	)	58		8	. 00	0	Ŏ	0	06		~
<u>s</u>	EAL NO.'S		"F	ĒĪ		<u>«</u>	Ół I		т.	IN.	
OFF				1	FT.			% IN.	TEM	».—	- C
			1ST.	05	<u>5</u>	10		0	58	۴	् = "
ON			2ND	þ:	2	oi		3	58	•F	/g /g
12 1st. meas.	:36		GAUG	ER:							i II e Oil, 3, llates. N
SHUTII	/30/	15								_	,3,0,PG m Crud um Dist
	:36		GAUGI		l	Æ	t	-			JN1203,Gasoline,3,0,PG    JN1267,Petroleum Crude Oil, 3, B/PG    M1268, Petroleum Distillates. N.O.S. 3, 6
SHUT11	/30/	15	OWNE			1					JN1203, JN1267, IN1268,

9101 UP RIVER ROAD

P.O. BOX 578

THIS TICKET COVERS ALL CLAIMS FOR ALLOWANCE. THE OIL REPRESENTED BY THIS TICKET WAS RECEIVED AND RUN AS THE PROPERTY OF DORADO TRANSPORTATION, LLC.

EMERGENCY CONTACT: 1-800-424-9300 CHEMTREC COPY :

HIGH BS&W