Form 3160-5 August 2007)	UNITED STATE EPARTMENT OF THE I UREAU OF LAND MANA				APPROVED	
DI B	OMB NO. 1004-0135 Expires: July 31, 2010					
	NOTICES AND REPO			5. Lease Serial No. NMNM96836		
Do not use th abandoned we	is form for proposals to ell. Use form 3160-3 (AF	o drill or to re-enter an PD) for such proposals. •		6. If Indian, Allottee	or Tribe Name	
SUBMIT IN TRI	IPLICATE - Other instru	ctions on reverse side.		7. If Unit or CA/Agree	cement, Name and/or No.	
1. Type of Well Gas Well Ot	her			8. Well Name and No. SPRUCE FEDERAL 3		
2. Name of Operator COG OPERATING LLC	Contact: E-Mail: kcastillo@	KANICIA CASTILLO	LLO 9. API Well No. 30-015-40197			
3a. Address 600 WEST ILLINOIS AVE MIDLAND, TX 79701		3b. Phone No. (include area of Ph: 432-685-4332	code)	10. Field and Pool, or Exploratory REDLAKE;GLORIETA YESO		
4. Location of Well (Footage, Sec., 7	C., R., M., or Survey Description	n)		11. County or Parish,	, and State	
Sec 25 T17S R27E Mer NMP	1328FSL 1501FWL			EDDY COUNT	Y, NM	
12. CHECK APP	ROPRIATE BOX(ES) T	O INDICATE NATURE (OF NOTICE, R	EPORT, OR OTHE	ER DATA	
TYPE OF SUBMISSION		ТҮР	E OF ACTION			
Notice of Intent	C Acidize	Deepen	Produc	tion (Start/Resume)	UWater Shut-Off	
	Alter Casing	Fracture Treat	🛛 Reclan	nation	Well Integrity	
🛛 Subsequent Report	Casing Repair	New Construction	Recom	plete	Other	
C I AT and a mark Nation	Change Plans	Plug and Abandon	n 🗖 Tempo	rarily Abandon		
 Final Abandonment Notice 13. Describe Proposed or Completed Op If the proposal is to deepen direction Attach the Bond under which the wo following completion of the involved 	Convert to Injection peration (clearly state all pertine ally or recomplete horizontally wrk will be performed or provide	ent details, including estimated st y, give subsurface locations and n e the Bond No. on file with BLM	heasured and true v BIA. Required su	proposed work and appro ertical depths of all perti obsequent reports shall be	nent markers and zones. e filed within 30 days	
13. Describe Proposed or Completed Op If the proposal is to deepen direction Attach the Bond under which the wo following completion of the involved testing has been completed. Final A determined that the site is ready for f	Convert to Injection peration (clearly state all pertine hally or recomplete horizontally ork will be performed or provide d operations. If the operation re bandonment Notices shall be fi final inspection.)	ent details, including estimated st , give subsurface locations and n e the Bond No. on file with BLM esults in a multiple completion or	arting date of any p neasured and true v //BIA. Required su recompletion in a	proposed work and appro ertical depths of all perti obsequent reports shall be new interval, a Form 31	nent markers and zones. e filed within 30 days 60-4 shall be filed once	
13. Describe Proposed or Completed Op If the proposal is to deepen direction Attach the Bond under which the wo following completion of the involvec testing has been completed. Final A determined that the site is ready for f Interim Reclamation complete	Convert to Injection peration (clearly state all pertine hally or recomplete horizontally ork will be performed or provide d operations. If the operation re bandonment Notices shall be fi final inspection.)	ent details, including estimated st , give subsurface locations and n e the Bond No. on file with BLM esults in a multiple completion or	arting date of any p neasured and true v //BIA. Required su recompletion in a	proposed work and appro ertical depths of all perti obsequent reports shall be new interval, a Form 31	nent markers and zones. e filed within 30 days 60-4 shall be filed once	
13. Describe Proposed or Completed Op If the proposal is to deepen direction Attach the Bond under which the wo following completion of the involved testing has been completed. Final A determined that the site is ready for f Interim Reclamation complete Downsized:	Convert to Injection beration (clearly state all pertine hally or recomplete horizontally ork will be performed or provid d operations. If the operation re bandonment Notices shall be fi final inspection.)	ent details, including estimated st r, give subsurface locations and n e the Bond No. on file with BLM esults in a multiple completion of iled only after all requirements, in	Arting date of any p measured and true v VBIA. Required su recompletion in a nocluding reclamation	proposed work and appro ertical depths of all perti absequent reports shall be new interval, a Form 310 on, have been completed, ed for Record	nent markers and zones. e filed within 30 days 60-4 shall be filed once and the operator has Purposes	
 Bescribe Proposed or Completed Op If the proposal is to deepen direction Attach the Bond under which the wo following completion of the involved testing has been completed. Final A determined that the site is ready for f Interim Reclamation complete Downsized: 90ft on the North side 	Convert to Injection beration (clearly state all pertine hally or recomplete horizontally ork will be performed or provid d operations. If the operation re bandonment Notices shall be fi final inspection.)	ent details, including estimated st r, give subsurface locations and n e the Bond No. on file with BLM esults in a multiple completion of iled only after all requirements, in	Arting date of any p easured and true y //BIA. Required su recompletion in a holuding reclamation Accepte N Approva	ed for Record	nent markers and zones. e filed within 30 days 60-4 shall be filed once and the operator has Purposes. Dnsite Inspection	
13. Describe Proposed or Completed Op If the proposal is to deepen direction Attach the Bond under which the wo following completion of the involved testing has been completed. Final A determined that the site is ready for f Interim Reclamation complete Downsized:	Convert to Injection beration (clearly state all pertine hally or recomplete horizontally ork will be performed or provid d operations. If the operation re bandonment Notices shall be fi final inspection.)	ent details, including estimated st , give subsurface locations and n e the Bond No. on file with BLM esults in a multiple completion or	Accepte N Approva If BLM C	ed for Record al Subject to C bjectives are	nent markers and zones. e filed within 30 days 60-4 shall be filed once and the operator has Purposes. Onsite Inspecti not achieved.	
 13. Describe Proposed or Completed Op If the proposal is to deepen direction Attach the Bond under which the wo following completion of the involved testing has been completed. Final A determined that the site is ready for f Interim Reclamation complete Downsized: 90ft on the North side & 	Convert to Injection beration (clearly state all pertine hally or recomplete horizontally ork will be performed or provid d operations. If the operation re bandonment Notices shall be fi final inspection.)	ent details, including estimated st , give subsurface locations and n e the Bond No. on file with BLM esults in a multiple completion of iled only after all requirements, in OIL CONSERVATIO	Accepte N Approva If BLM C Accepte N Approva	ed for Record	nent markers and zones. e filed within 30 days 60-4 shall be filed once and the operator has Purposes. Onsite Inspection not achieved.	
 13. Describe Proposed or Completed Op If the proposal is to deepen direction Attach the Bond under which the wo following completion of the involved testing has been completed. Final A determined that the site is ready for f Interim Reclamation complete Downsized: 90ft on the North side & 	Convert to Injection beration (clearly state all pertine hally or recomplete horizontally ork will be performed or provid d operations. If the operation re bandonment Notices shall be fi final inspection.)	ent details, including estimated st , give subsurface locations and n e the Bond No. on file with BLM esults in a multiple completion of iled only after all requirements, in OIL CONSERVATIO ARTESIA DISTRICT	Accepte N Approva If BLM C Accepte N Approva	ed for Record al Subject to C Discussion and approximately a second new interval, a Form 31 on, have been completed, al Subject to C Disc tives are al work may to 12 - 12 - 15	nent markers and zones. e filed within 30 days 60-4 shall be filed once and the operator has Purposes. Onsite Inspection not achieved.	
 13. Describe Proposed or Completed Op If the proposal is to deepen direction Attach the Bond under which the wo following completion of the involved testing has been completed. Final A determined that the site is ready for f Interim Reclamation complete Downsized: 90ft on the North side 95ft on the East side 	Convert to Injection beration (clearly state all pertine hally or recomplete horizontally rk will be performed or provide d operations. If the operation re bandonment Notices shall be fi final inspection.)	ent details, including estimated st , give subsurface locations and n e the Bond No. on file with BLM esults in a multiple completion on iled only after all requirements, in OIL CONSERVATIO ARTESIA DISTRICT DEC 1 8 2015 RECEIVED #227755 verified by the BLM OPERATING LLC, sent to th	Accepte Accepte N Approva If BLM C addition Date: Signatur Well Informatio	ed for Record al Subject to C Dbjectives are al work may k 22-12-12-15 re:	nent markers and zones. e filed within 30 days 60-4 shall be filed once and the operator has Purposes. Disite Inspection not achieved, De required.	
 13. Describe Proposed or Completed Op If the proposal is to deepen direction Attach the Bond under which the wo following completion of the involved testing has been completed. Final A determined that the site is ready for f Interim Reclamation complete Downsized: 90ft on the North side & 	Convert to Injection beration (clearly state all pertine ially or recomplete horizontally rk will be performed or providu d operations. If the operation re bandonment Notices shall be fi final inspection.)	ent details, including estimated st , give subsurface locations and n e the Bond No. on file with BLM esults in a multiple completion on iled only after all requirements, in OIL CONSERVATIO ARTESIA DISTRICT DEC 1 8 2015 RECEIVED #227755 verified by the BLM OPERATING LLC, sent to th for processing by KURT Sin	Accepte Accepte N Approva If BLM C addition Date: Signatur Well Informatio	ed for Record al Subject to C Dbjectives are al work may k 22-12-12-15 re:	nent markers and zones. e filed within 30 days 60-4 shall be filed once and the operator has Purposes. Onsite Inspection not achieved, De required.	
 13. Describe Proposed or Completed Op If the proposal is to deepen direction Attach the Bond under which the wo following completion of the involved testing has been completed. Final A determined that the site is ready for f Interim Reclamation complete Downsized: 90ft on the North side 8 95ft on the East side White Hard Hard Hard Hard Hard Hard Hard Hard	Convert to Injection beration (clearly state all pertine ially or recomplete horizontally rk will be performed or providu d operations. If the operation re bandonment Notices shall be fi final inspection.)	ent details, including estimated st , give subsurface locations and n e the Bond No. on file with BLM esults in a multiple completion on led only after all requirements, in OIL CONSERVATIO ARTESIA DISTRICT DEC 1 8 2015 RECEIVED #227755 verified by the BLM OPERATING LLC, sent to th for processing by KURT Sin Title PRI	Accepte Accepte N Approva If BLM C addition Date: Signatur Well Information MONS on 12/03	ed for Record al Subject to C Dbjectives are al work may k 22-12-12-15 re:	nent markers and zones. e filed within 30 days 60-4 shall be filed once and the operator has Purposes. Onsite Inspection not achieved, De required.	
 13. Describe Proposed or Completed Op If the proposal is to deepen direction Attach the Bond under which the wo following completion of the involved testing has been completed. Final A determined that the site is ready for f Interim Reclamation complete Downsized: 90ft on the North side & 95ft on the East side White Action 1900000 14. 1 hereby certify that the foregoing is Name(PrintedTyped) KANICIA 	Convert to Injection beration (clearly state all pertine ially or recomplete horizontally doperations. If the operation ro- bandonment Notices shall be fi final inspection.)	ent details, including estimated st , give subsurface locations and n e the Bond No. on file with BLM esults in a multiple completion on led only after all requirements, in OIL CONSERVATIO ARTESIA DISTRICT DEC 1 8 2015 RECEIVED #227755 verified by the BLM OPERATING LLC, sent to th for processing by KURT Sin Title PRI	Accepte Accepte N Approva If BLM C addition Date: Signatur Well Informatio e Carlsbad MONS on 12/03 EPARER	broposed work and appropriate the sequent reports shall be new interval, a Form 31 be new interval, a	nent markers and zones. e filed within 30 days 60-4 shall be filed once and the operator has Purposes. Onsite Inspection not achieved, De required.	
13. Describe Proposed or Completed Op If the proposal is to deepen direction Attach the Bond under which the wo following completion of the involved testing has been completed. Final A determined that the site is ready for f Interim Reclamation complete Downsized: 90ft on the North side 8 95ft on the East side 30ft on the East side 30ft on the East side 14. Thereby certify that the foregoing is Name (<i>Printed/Typed</i>) KANICIA Signature (Electronic is	Convert to Injection beration (clearly state all pertine ially or recomplete horizontally doperations. If the operation ro- bandonment Notices shall be fi final inspection.)	ent details, including estimated st , give subsurface locations and n e the Bond No. on file with BLM esults in a multiple completion on lied only after all requirements, in OIL CONSERVATIO ARTESIA DISTRICT DEC 1 8 2015 RECEIVED #227755 verified by the BLM OPERATING L C, sent to th for processing by KURT SM Title PRI Date 11/2	Accepte Accepte N Approva If BLM C addition Date: Signatur Well Informatio e Carlsbad MONS on 12/03 EPARER	broposed work and appropriate the sequent reports shall be new interval, a Form 31 be new interval, a	nent markers and zones. e filed within 30 days 60-4 shall be filed once and the operator has Purposes. Onsite Inspection not achieved, De required.	
 13. Describe Proposed or Completed Op If the proposal is to deepen direction Attach the Bond under which the wo following completion of the involved testing has been completed. Final A determined that the site is ready for f Interim Reclamation complete Downsized: 90ft on the North side 8 95ft on the East side Ware (Printed/Typed) KANICIA 	Convert to Injection Convert to Injection Convert to Injection Clearly state all pertine clarky or recomplete horizontally or will be performed or provide d operations. If the operation re bandonment Notices shall be fi final inspection.) Convert to Injection Convert to Injection Convert to Injection Convert to Injection Converting Convert	ent details, including estimated st , give subsurface locations and n e the Bond No. on file with BLM esults in a multiple completion on lied only after all requirements, in OIL CONSERVATIO ARTESIA DISTRICT DEC 1 8 2015 RECEIVED #227755 verified by the BLM OPERATING L C, sent to th for processing by KURT SIM Title PRI Date 11/2 OR FEDERAL OR STA Title	Accepte Accepte N Approva If BLM C addition Date: Signatur Well Informatio e Carlsbad MONS on 12/03 EPARER	broposed work and appropriate the sequent reports shall be new interval, a Form 31 be new interval, a	nent markers and zones. e filed within 30 days 60-4 shall be filed once and the operator has Purposes. Onsite Inspectinot achieved, De required. C. C.	

÷ - - €

** OPERATOR-SUBMITTED ** OPERATOR-SUBMITTED ** OPERATOR-SUBMITTED **

•	, NM	OIL CONSERVAT	ION
	State of New Mexico	ARTESIA DISTRICT	Form C-102
1625 N. FRENCH DR., HOBBS, NM 88240	Energy, Minerals & Natural Resources Department		Revised July 16, 2010
1301 W. GRAND AVENUE, ARTESIA, NM 88210	OIL CONSERVATION DIVISION	DEC 1 8 2015	Submit to Appropriate District Office
DISTRICT III 1000 RIO BRAZOS RD., AZTEC, NM 87410	1220 South St. Francis Dr.	DECEIVED	
DISTRICT IV 11885 S. ST. FRANCIS DR., SANTA FE, NM 875	Santa Fe, New Mexico 87505	RECEIVED	D AMENDED REPORT
WEL	L LOCATION AND ACREAGE DEDICAT	ION PLAT	

.

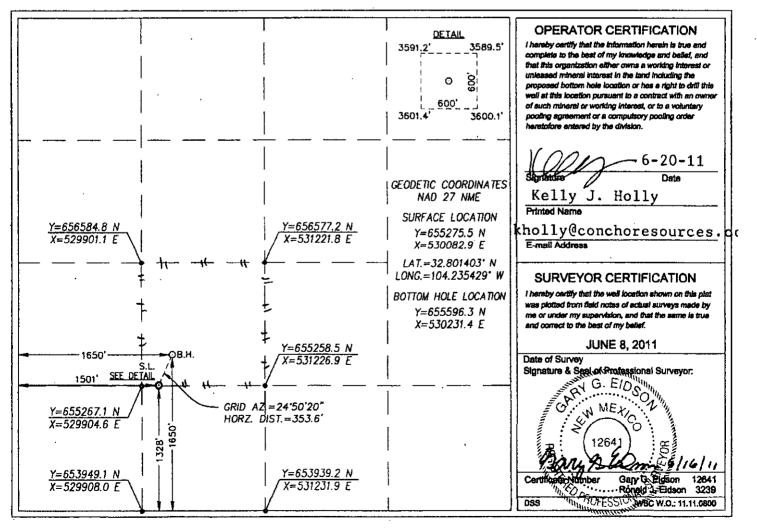
API Number	Pool Code	Pool Name			
30-015	96836	Red Lake; Glorieta-Yes	o, Northeast		
Property Code	· · · · · · · · · · · · · · · · · · ·	Well Number			
	SPRU	3			
OGRID No.		Elevation			
229137	COG O	3596'			
	Si	urface Location			

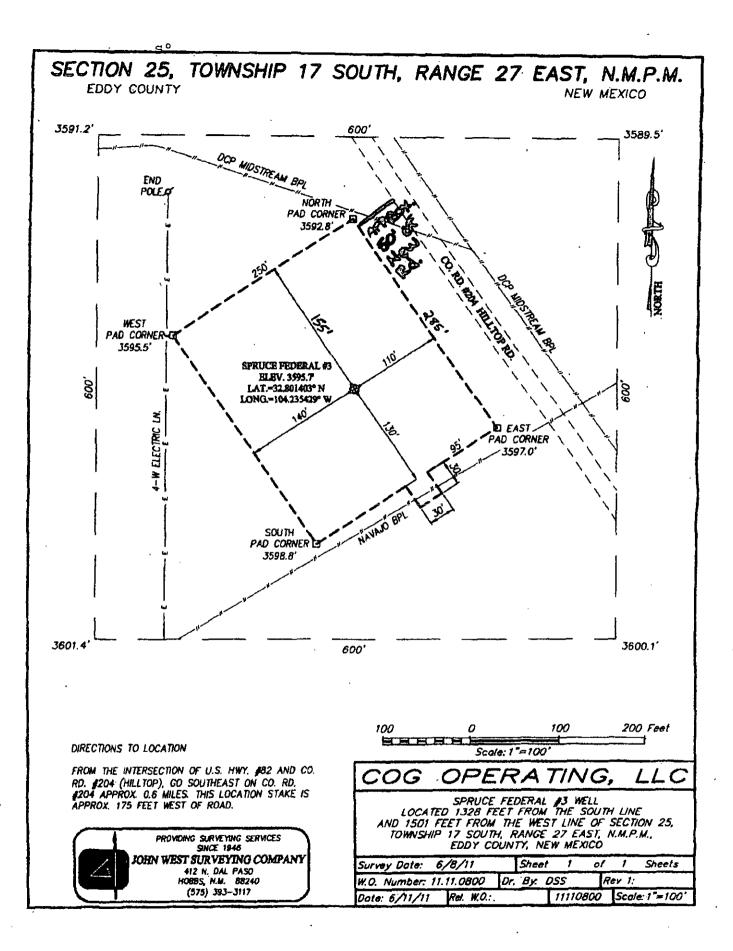
UL or lot No.	Section	Township	Range	Lot idn	Feet from the	North/South line	Feet from the	East/West line	County
к	25	17-S	27-E		1328	SOUTH	1501	WEST	EDDY

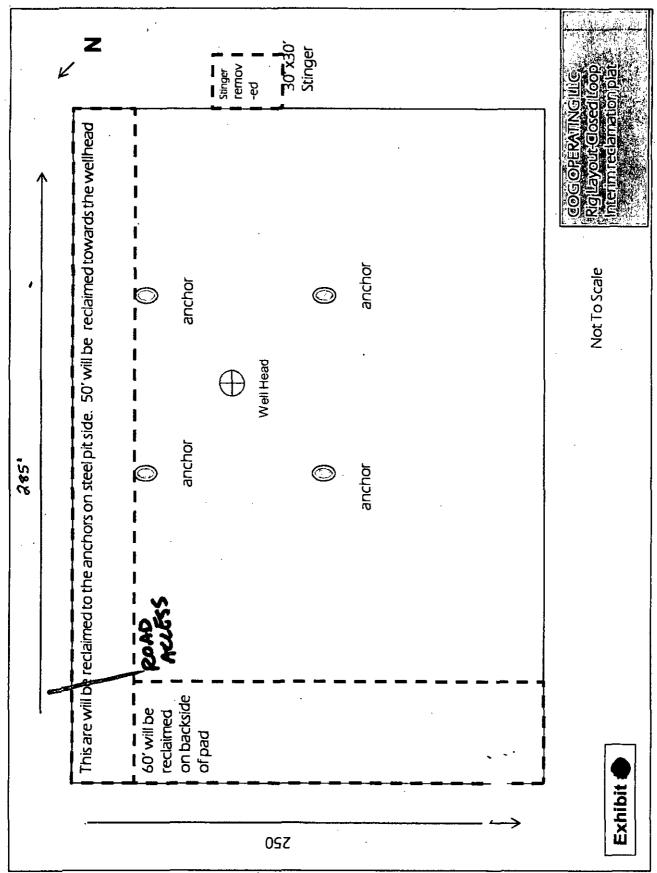
Bottom Hole Location If Different From Surface

UL or lot No. K	Section 25	Township 17-S	Range 27-E	Lot idn	Feet from the 1650	North/South line SOUTH	Feet from the 1650	East/West line WEST	County EDDY
Dedicated Acres 40	Joint o	Infili C	onsolidation C	ode Ord	er No.				

NO ALLOWABLE WILL BE ASSIGNED TO THIS COMPLETION UNTIL ALL INTERESTS HAVE BEEN CONSOLIDATED OR A NON-STANDARD UNIT HAS BEEN APPROVED BY THE DIVISION







rÇ

ጉ