Form 3160-5 (August 2007)

## UNITED STATES DEPARTMENT OF THE INTERIOR

OCD-A	RTESIA
-------	--------

FORM APPROVED

TORMINGTED	
OMB NO. 1004-0135	
Expires: July 31, 2010	
Expires. July 31, 2010	

BUREAU OF LAND MANAGEMENT	Expires. July 51, 2010			
BOILETO OF BITTO WITH THE BITTO	<ol><li>Lease Serial No.</li></ol>			
SUNDRY NOTICES AND REPORTS ON WELLS	NMNM81708			
o not use this form for proposals to drill or to re-enter an	C ICL F All of The N			
andoned well. Hee form 3160-3 (APD) for such proposals	6. If Indian, Allottee or Tribe Name			

SUNDRY NOTICES AND REPORTS ON WELLS			5. Lease Serial No. NMNM81708				
Do not use this form for proposals to drill or to re-enter an abandoned well. Use form 3160-3 (APD) for such proposals.				6. If Indian, Allottee or Tribe Name			
SUBMIT IN TRIPLICATE - Other instructions on reverse side.					7. If Unit or CA/Agreement, Name and/or No. NMNM127934		
1. Type of Well  ☑ Oil Well ☐ Gas Well ☐ Other					8. Well Name and No. FEDERAL FC COM 2H		
2. Name of Operator Contact: TINA HUFRTA					9. API Well No.		
YATES PETROLEUM CORPORATIONs-Mail: tinah@yatespetroleum.com					30-015-26907  10. Field and Pool, or Exploratory		
3a. Address       3b. Phone         105 SOUTH FOURTH STREET       Ph: 575-         ARTESIA, NM 88210       Fx: 575-7			48-4168 LONG D			Exploratory SLOR-YESO	
4. Location of Well (Footage, Sec., T., R., M., or Survey Description)					11. County or Parish, and State		
Sec 24 T20S R24E SWSW 760FSL 660FWL					EDDY COUNTY, NM		
12. CHECK APPI	ROPRIATE BOX(ES) TO	) INDICATE	NATURE OF	NOTICE, R	EPORT, OR OTHE	R DATA	
TYPE OF SUBMISSION	TYPE OF ACTION						
☐ Notice of Intent	☐ Acidize	□ Dee	pen	☐ Product	tion (Start/Resume)	■ Water Shut-Off	
·"	☐ Alter Casing	☐ Fra	cture Treat	Reclam	ation	□ Well Integrity	
Subsequent Report	☐ Casing Repair	□ Nev	v Construction	□ Recomp	Recomplete Other		
☐ Final Abandonment Notice	☐ Change Plans	☐ Plug and Abandon ☐		☐ Tempor	rarily Abandon	Production Facility Changes	
	Convert to Injection	Plu	☐ Plug Back ☐ Water		Disposal	<del>-</del>	
If the proposal is to deepen direction: Attach the Bond under which the wo following completion of the involved testing has been completed. Final Al determined that the site is ready for f Yates Petroleum Corporation	rk will be performed or provide i operations. If the operation re bandonment Notices shall be fil inal inspection.) is submitting the attached	the Bond No. o sults in a multip ed only after all updated site	n file with BLM/BIA le completion or rec requirements, include e facility diagram	A. Required su ompletion in a ding reclamatio	bsequent reports shall be new interval, a Form 316	filed within 30 days 0-4 shall be filed once and the operator has	
•	NM OIL CON	DISTRICT	Å	ecented f	or Record Purpo	ses.	
	,,,,n 9	1 2016	-	Approval Subject to Onsite Inspection.			
	Date: 3/11/16						
RECEIVED				6	Ogide Omet		
·	REC	,EXVIII		,	,		
14. I hereby certify that the foregoing is	s true and correct. Electronic Submission # For YATES PETRI Committed to AFMSS fo	OLEUM CORP	ORATION, sent t	to the Carlsb	ad		
Name(Printed/Typed) TINA HUERTA			Title REG REPORTING SUPERVISOR				
Signature (Electronic S	Submission)	•	Date 03/04/2	2016			
·	THIS SPACE FO	OR FEDERA	AL OR STATE	OFFICE U	SE	1000 000	
					- · · · · · · · · · · · · · · · · · · ·		
Approved By			Title		<u> </u>	Date	
Conditions of approval, if any, are attache certify that the applicant holds legal or equal which would entitle the applicant to condu	uitable title to those rights in the		Office				

Title 18 U.S.C. Section 1001 and Title 43 U.S.C. Section 1212, make it a crime for any person knowingly and willfully to make to any department or agency of the United States any false, fictitious or fraudulent statements or representations as to any matter within its jurisdiction.



105 South 4th Street \* Artesia, NM 88210 (575) 748-1471 -Owen Meinke -March, 2016

## Federal FC Com #2H

760' FSL & 660' FWL \* Sec 24 - T20S-R24E\* Unit M API - 30-015-26907 Eddy County, NM



(<sub>\$</sub>)

Free Water Knock Dut

S = Seperator

Jean Closed
 Jean Closed
 Jean Closed

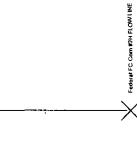
🔯 = Orl "Hallburton" Maler

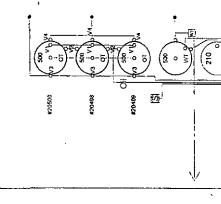
C = Gas Meter

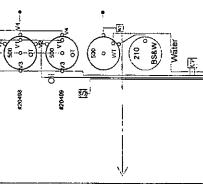
(T) = Cuculating Pump S = Seperator M ≥ Water Pump

# Heater Treater

WELL LOCATION

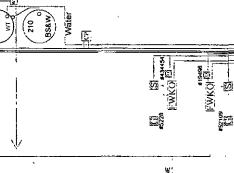






Bottom Sediment & Water (Slop Tank)

BS&W 210



Prickly Pear AIE Federal #1 FLOW LINE

This diagram is subject to the Yates Petroleum Corporation August 1983 Security Plan

which is on file at 105 South 4th Street, Artesia, NM

Accepted for Record Purposes.

## Production Phase:

Valve 3 Tank Open Valve 4 Tank Scaled Closed Tank #20409 Valve I Tank Open Valve 2 Tank Open

Jalve 1 Tank Sealed Closed Valve 2 Tank Scaled Closed Valve 3 Tank Scaled Closed Jalve 4 Tank Sealed Closed

Fank #20409

Sales Phase:

Valve 2 Tank Open Valve 3 Tank Sealed Closed Valve 1 Tank Seated Closed Fank #20498

Valve I Tank Open Valve 2 Tank Open Valve 3 Tank Open Valve 4 Tank Scaled Closed

Tank #20498

Valve 4 Tank Sealed Closed

Tank #20500 Valve T Tank Scaled Closed Valve 2 Tank Scaled Closed Valve 3 Tank Scaled Closed Valve 4 Tank Scaled Closed

Valve 3 Tank Sealed Closed Valve 4 Tank Sealed Closed Tank #20500 Valve 1 Tank Sealed Closed Valve 2 Tank Open

Approval Subject to Onsite Inspection.

Date: 3/11/6