District I State of New Mexico 1625 N. French Dr., Hobbs, NM 88240 Phone: (575) 393-6161 Fax: (575) 393-0720 District II 811 S. First St., Artesia, NM 88210 Phone: (575) 748-1283 Fax: (575) 748-9720 District III 1000 Rio Brazos Road, Aztec, NM 87410 Phone: (505) 334-6178 Fax: (505) 334-6170 District IV

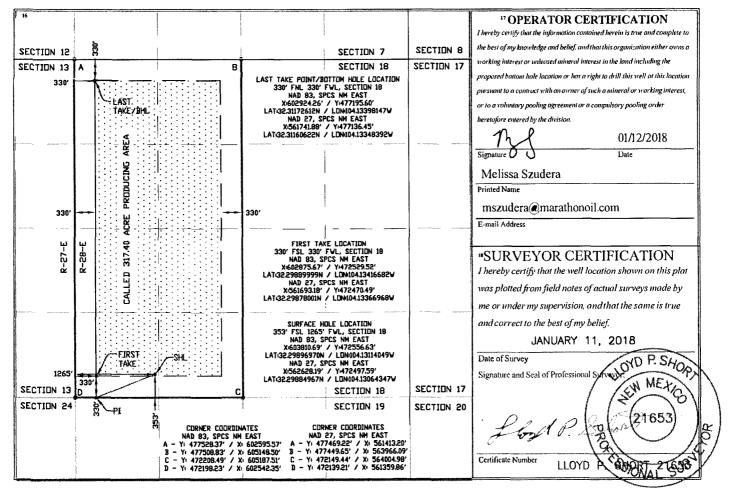
1220 S. St. Francis Dr., Santa Fe, NM 87505 Phone: (505) 476-3460 Fax: (505) 476-3462

Energy, Minerals & Natural Resources Donarole CONSESTATION to appropriate OIL CONSERVATION DIVISION ARTESIA DISTRICT District Office JAN 16 2018 AMENDED REPORT 1220 South St. Francis Dr.

Santa Fe, NM 87505

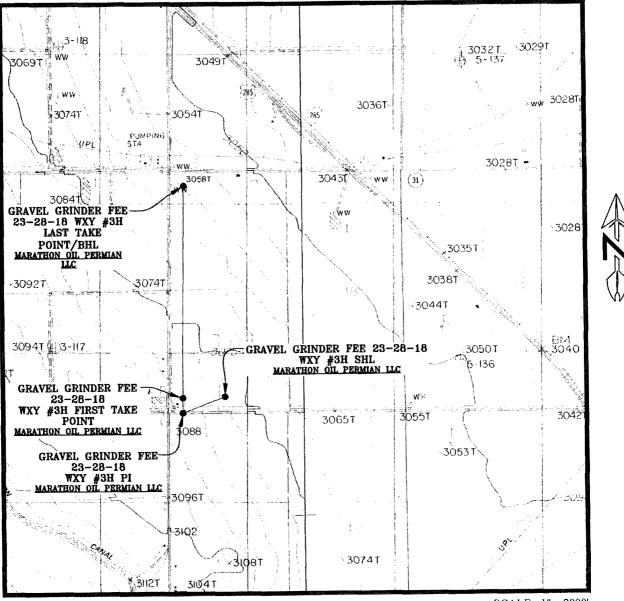
Phone: (505) 476-3460 Fax: (505) 476-3462					RECEIVED					
WELL LOCATION AND ACREAGE DEDICATION PLAT										
API Numb		² Pool Code		³ Pool Name						
30-015-4		98220)	PURPLE SAGE; WOLFCAMP						
⁴ Property Code		⁵ Property Name						⁶ Well Number		
320615	GRA	GRAVEL GRINDER FEE 23-28-18 WXY					3H			
⁷ OGRID No.			⁸ Operator Name					⁹ Elevation		
372098		MARATHON OIL PERMIAN LLC					3080'			
" Surface Location										
UL or lot no. Section	n Township	Range	Lot Idn	Feet from the	North/South line	Feet from the	East	/West line	County	
M (LOT 4) 18	T23S	R28E		353	SOUTH	1265	WES	ST	EDDY	
"Bottom Hole Location If Different From Surface										
UL or lot no. Section	1 Township	Range	Lot Idn	Feet from the	North/South line	Feet from the	East	/West line	County	
D (LOT 1) 18	T23S	R28E		330	NORTH	330	WES	ST	EDDY	
¹² Dedicated Acres ¹³ Joint	or Infill ¹⁴ Co	onsolidation Co	ode ¹⁵ Or	der No.						
317.40										

No allowable will be assigned to this completion until all interests have been consolidated or a non-standard unit has been approved by the division.



Form C-102

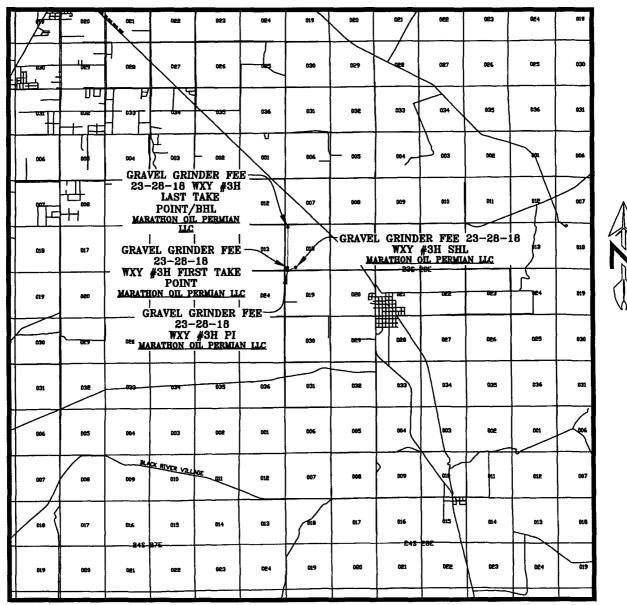
LOCATION VERIFICATION MAP



SEC. 18 TWP. 23-S RGE. 28-E SURVEY: N.M.P.M. COUNTY: EDDY DESCRIPTION: 353' FSL & 1265' FWL ELEVATION: 3080' OPERATOR: MARATHON OIL PERMIAN LLC LEASE: GRAVEL GRINDER FEE 23-28-18 U.S.G.S. TOPOGRAPHIC MAP: OTIS, N.M. SCALE: 1" = 2000' CONTOUR INTERVAL = 5'

PREPARED BY: R-SQUARED GLOBAL, LLC 1309 LOUISVILLE AVENUE, MONROE, LA 71201 316-323-6900 OFFICE JOB No. R3813_001

VICINITY MAP



SEC. 18 TWP. 23-S RGE. 28-E SURVEY: N.M.P.M. COUNTY: EDDY DESCRIPTION: 353' FSL & 1265' FWL ELEVATION: 3080' OPERATOR: MARATHON OIL PERMIAN LLC LEASE: GRAVEL GRINDER FEE 23-28-18 U.S.G.S. TOPOGRAPHIC MAP: OTIS, N.M. SCALE: 1" = 2 MILES

PREPARED BY: R-SQUARED GLOBAL, LLC 1309 LOUISVILLE AVENUE, MONROE, LA 71201 318-323-6900 OFFICE JOB No. R3813_001