District 1 1625 N. French Dr., Hobbs, NM 88240 Phone: (575) 393-6161 Fax: (575) 393-0720 District II 811 S. First St., Artesia, NM 88210 Phone: (575) 748-1283 Fax: (575) 748-9720 District III 1000 Rio Brazos Road, Aztec, NM 87410 Phone: (505) 334-6178 Fax: (505) 334-6170

1220 S. St. Francis Dr., Santa Fe, NM 87505 Phone: (505) 476-3460 Fax: (505) 476-3462

District IV

State of New Mexico

Form C-102

Energy, Minerals & Natural Resources Department

Revised August 1, 2011

OIL CONSERVATION IN OUN CONSERVATION One copy to appropriate 1220 South St. Francis Dr.

**District Office** 

Santa Fe, NM 87505

APR 10 2018

☐ AMENDED REPORT

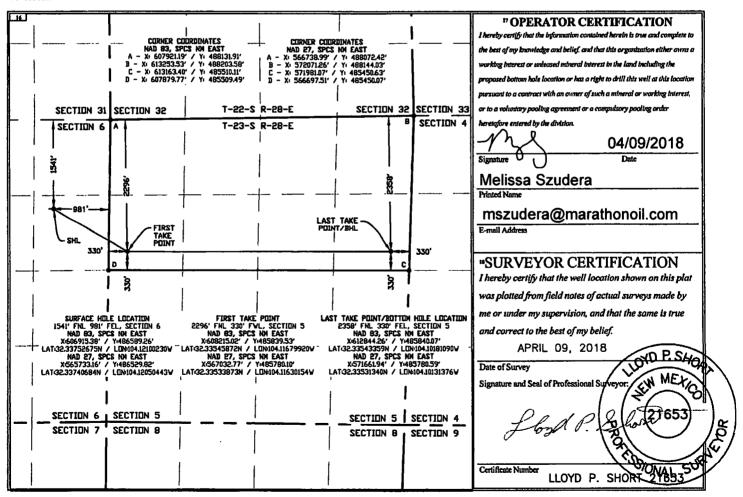
WELL LOCATION AND ACREAGE DEDICREPS DAT

<sup>1</sup> API Number		<sup>3</sup> Pool Code <sup>3</sup> Pool Name		
30-015-44873		98220	PURPLE SAGE; WOLFCAMP (GAS)	
Property Code	Property Name SQUIRREL MASTER FEE 23-28-5 WXY		<sup>6</sup> Well Number 3H	
<b>'ogrid №.</b> 372098		' O <sub>1</sub>	perator Name OIL PERMIAN LLC	Elevation 3030'

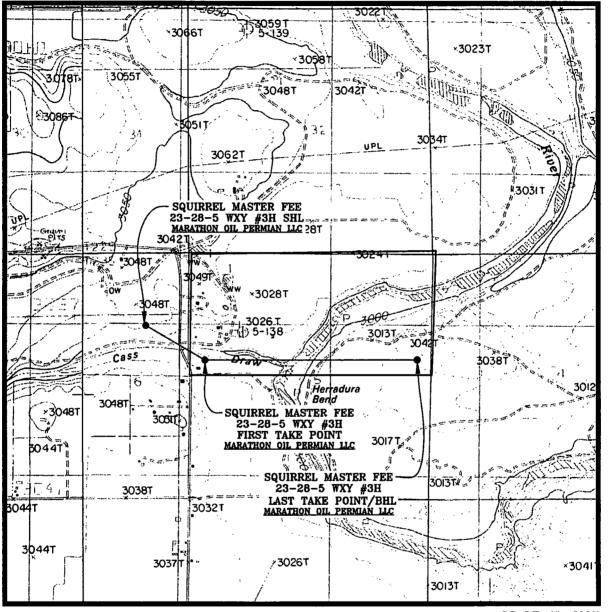
Surface Location Section Township UL or lot no. Lot ldn Feet from the North/South line Feet from the East/West line Range County 6 **23S** 28E 1541 **NORTH** 981 **EAST EDDY** Н "Bottom Hole Location If Different From Surface

UL or lot no. Section Township Lot Ide Feet from the North/South line Feet from the Fost/West line Rang County 5 **23S** 2358 **NORTH** 330 **EAST EDDY** Н 28E 12 Dedicated Acres Joint or Infill Consolidation Code <sup>5</sup> Order No. 320.00

No allowable will be assigned to this completion until all interests have been consolidated or a non-standard unit has been approved by the division.



## LOCATION VERIFICATION MAP



SEC. 6 TWP. 23-S RGE. 28-E

SURVEY: N.M.P.M. COUNTY: EDDY

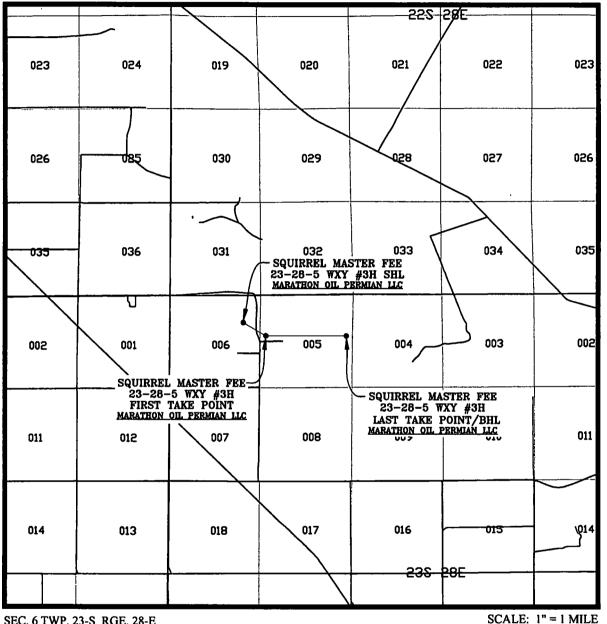
DESCRIPTION: 1541' FNL & 981' FEL

**ELEVATION: 3030'** 

OPERATOR: MARATHON OIL PERMIAN LLC LEASE: SQUIRREL MASTER FEE 23-28-5 U.S.G.S. TOPOGRAPHIC MAP: LOVING, N.M.

SCALE: 1" = 2000' CONTOUR INTERVAL = 10'

## **VICINITY MAP**



SEC. 6 TWP. 23-S RGE. 28-E

SURVEY: N.M.P.M. **COUNTY: EDDY** 

DESCRIPTION: 1541' FNL & 981' FEL

**ELEVATION: 3030'** 

OPERATOR: MARATHON OIL PERMIAN LLC LEASE: SQUIRREL MASTER FEE 23-28-5 U.S.G.S. TOPOGRAPHIC MAP: LOVING, N.M.