Form 3160-5 (June 2015)			nterior Carisda Gement Carisda		o Chica	APPROVED O. 1004-0137 anuary 31, 2018
Do.	not use thi	NOTICES AND REPO s form for proposals to ll. Use form 3160-3 (API	RTS ON WELLS COLUMN (C) drill or to re-enter an O) for such proposals.	D Ari	5. Lease Serial No. (C. Multiple—See At 6. If Indian, Allottee o	
S	UBMIT IN 1	TRIPLICATE - Other inst	ructions on page 2		7. If Unit or CA/Agree MultipleSee At	ement, Name and/or No. ttached
Type of Well Oil Well	Well 🗖 Oth				8. Well Name and No. Multiple—See Atta	iched 3
2. Name of Operator ZIMMERMAN OIL	& GAS EXF	Contact: PL INC E-Mail: gheard@oi	GAYE HEARD Ireportsinc.com		9. API Well No. MultipleSee At	<i>30 - 0/3- 0 385</i> ttached
3a. Address LOVINGTON, NM	88260		3b. Phone No. (include area code) Ph: 575-393-2727		10. Field and Pool or I HENSHAW	Exploratory Area
		, R., M., or Survey Description,)		11. County or Parish, State	
MultipleSee Attac	ched			ŀ	EDDY COUNTY, NM	
12. CHEC	CK THE AF	PPROPRIATE BOX(ES)	TO INDICATE NATURE OF	F NOTICE, I	REPORT, OR OTH	IER DATA
TYPE OF SUBMIS	SSION		TYPE OF	ACTION		
Notice of Intent		☐ Acidize	Deepen	☐ Production	on (Start/Resume)	☐ Water Shut-Off
_	4	☐ Alter Casing	☐ Hydraulic Fracturing	☐ Reclama	tion	■ Well Integrity
☐ Subsequent Repor	ı	□ Casing Repair	☐ New Construction	☐ Recompl		
☐ Final Abandonme	nt Notice	Change Plans	Plug and Abandon		rily Abandon	Surface Comminging
		Convert to Injection	☐ Plug Back	☐ Water D	isposal	
If the proposal is to dee Attach the Bond under following completion o	epen directional which the wor of the involved eted. Final Ab	ally or recomplete horizontally, k will be performed or provide operations. If the operation re- pandonment Notices must be file	nt details, including estimated starting give subsurface locations and measus the Bond No. on file with BLM/BIA sults in a multiple completion or reco ed only after all requirements, includi	red and true ver Required sub- impletion in a ne	tical depths of all pertin sequent reports must be ew interval, a Form 316	nent markers and zones. filed within 30 days 60-4 must be filed once
ETZ, NMLC063932	2					
		6S-30E 660 FSL & 660 F S-30E 1650FSL & 660 FE			RECEIVED)
EEDEDAL NIMI CO	120/31A				MOV 2 M 2	1010

MON DA SOIR

API#30-015-10447 #1-M-18-16S-31E 660 FSL & 500 FWL API#30-015-04851 #2-L-18-16S-31E 1980 FSL & 500 FWL API#30-015-21479 #3-N-18-16S-31E 330 FSL & 1330 FWL

DISTRICT II-ARTESIA O.C.D.

Request approval to community as measure gas off lease from NMLC063932 & NMLC029431A Accepted For Record

14. I hereby certify that the foregoing is true and correct. Electronic Submission #437507 verified by the BLM Well Information System
For ZIMMERMAN OIL & GAS EXPL INC, sent to the Carlsbad
Committed to AFMSS for processing by PRISCILLA PEREZ on 10/11/2018 (19PP0089SE) Name (Printed/Typed) GAYE HEARD Title **AGENT** Date 09/27/2018 (Electronic Submission) Signature THIS SPACE FOR FEDERAL OR STATE OFFICE USE

Approved By

Conditions of emproval, if any, are attached. Approval of this notice does not warrant or certify that the applicant holds legal or equitable title to those rights in the subject lease which would entitle the applicant to conduct operations thereon.

Title 18 U.S.C. Section 1001 and Title 43 U.S.C. Section 1212, make it a crime for any person knowingly and willfully to make to any department or agency of the United States any false, fictitious or fraudulent statements or representations as to any matter within its jurisdiction.

Additional data for EC transaction #437507 that would not fit on the form

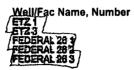
5. Lease Serial No., continued

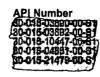


Wells/Facilities, continued

Agreement NMLC063932 NMLC063932 NMLC029431A NMLC029431A NMLC029431A







Location
Sec 13 T16S R30E SESE 660FSL 660FEL
Sec 13 T16S R30E NESE 1650FSL 660FEL
Sec 18 T16S R31E SWSW 660FSL 500FWL
Sec 18 T16S R31E NWSW 1980FSL 500FWL
Sec 18 T16S R31E SESW 330FSL 1330FWL

APPLICATION FOR LEASE GAS COMMUNGLE AND OFF LEASE MEASUREMENT.

State of New Mexico – Santa Fe Oil Conservation Division 1220 S. St Francis Drive Santa Fe, New Mexico 87505

Application proposal for ETZ & Federal leases:

Zimmerman Oil and Gas Expl Inc. is requesting approval for Lease Commingle and Off Lease Measurement of gas from the following wells and pools.

Zimmerman purchased the ETZ and Federal leases from Pete Mills in November of 2010. At the time of purchase the gas had already been commingled. During a January 2010 shut in, DCP decommissioned a section of gas pipeline and forced Zimmerman to tie in at their new tie in point approximately .3 miles south. The previous meter location was close to the ETZ battery. The reason for this application is that it was discovered recently the previous operator did not have authority to commingle.

Federal Lease NMLC-029431A

Well Name	Location	API#	Pool 33745	BOPD	OG	MCFPD	BTU
Federal 26 1	18-T16S-R31E	30-015-10447	Square Lake	N/A	N/A	20	1401.30
Federal 26 2	18-T16S-R31E	30-015-04851	Square Lake	N/A	N/A	10	1315.99
Federal 26 3	18-T16S-R31E	30-015-21479	Square Lake	N/A	N/A	25	1389.16
	NT 67 C 060000						

EIZ Lease	NIVILC-003932					
Well Name	Location	API#	Pool 33745	BOPD OG	MCFPD	BTU
ETZ 1	13-T16S-R30E	30-015-03890	Square Lake	N/A N/A	15	1382.19
ETZ 3	13-T16S-R30E	30-015-03892	Square Lake	N/A N/A	10	1385.72

*All gas is committified.

Gas metering for the ETZ and Federal Wells:

Gas volumes from each well are determined by shutting one well in and calculating the reduction in production per 24 hour period at the sales meter. Production is allocated on a monthly basis based on the most recent individual well test of oil, gas, and water.

The well being tested is shut in for a period of time, 24 – 48 hours. The reduction in gas through the DCP sales meter is then calculated to a 24 hour day basis, mcfd. This is assigned as allocation to the shut in well. Gas from the combined wells route to the DCP cop gas sales meter 4/2017 where total gas for the facilities is metered and custody transfer is made.

There is a central tank battery for the Federal wells located approximately midway between the Federal #1 and the Federal #2 wells. The ETZ central tank battery is located just south west of the ETZ #1 well. A compressor is located just south of the gas commingle point, close to the ETZ#1.

The BLM's interest in these wells, are the same and the BTU's are equivalent. Waste is not induced and no correlative rights are impaired. Each wells allocation will be calibrated regularly. The BLM and OCD will be notified of any future changes in the facilities.

Process and Flow Descriptions:

Attached is a map that displays the ETZ and Federal leases and well locations in Section 18-T16S-R31E & 13-T16S-R30E. The working interest, royalty interest and overriding royalty interest owners are identical. Also is a diagram for the ETZ and Federal production facilities. The flow of produced fluids is shown in detail. The benefit of surface commingling is that all the wells are within Sec 18, T16S, R31E, and Sec 13, T16S, R31E.

Zimmerman Oil and Gas Expl. Inc. understands the requested approval will not constitute the granting of any right-of-way or construction rights not granted by the lease instrument.

Signe	d:	
Printe	d Name:	
Title:	Regulator	y Compliance Associate

Date: 09/19/2018

Economic Justification Work Sheet ETZ and Federal Tank Batteries

Commingling proposal for leases: NMLC063932 and NMLC029431A:

Royalty Rate 80%

		• •	0			
ETZ#1	N/A	N/A	N/A	15	1230	\$2.08
ETZ #3	N/A	N/A	N/A	10	1230	\$2.08
Federal Lease	NMLC029431A	Royalty Rate 80%				
Well Name	BOPD	Oil Gravity @60 deg	Value/bbl	MCFPD	Dry BTU_	Value/mcf
Federal 26 #1	N/A	N/A	N/A	20	1296	\$2.08
Federal 26 #2	N/A	N/A	N/A	10	1296	\$2.08
Federal 26 #3	N/A	N/A	N/A	25	1296	\$2.08
ETZ Lease N Federal Lease	NMLC029431A	Royalty Rate 80% Royalty Rate 80%	V-1 (b.b.)	MCEDD	Day PTU	Value/maf
Facility Name	BOPD	Oil Gravity @60 deg	Value/bbl	MCFPD	Dry BTU	Value/mcf
ETZ & Federal	N/A	N/A	N/A	80	1253.5	\$2.08

Oil Gravity @60 deg Value/bbl MCFPD

Dry BTU

Value/mcf

Economics:

Tank Batteries

80 MCFD * 2.08 \$/MCF * .8 Value Obtained * .8 Royalty Interest * 30 Days/Month = \$3194.88 per Month

Expenses include:

Electricity - \$80/month Chemicals - \$60/month Pumping - \$180/month Total - \$320/month

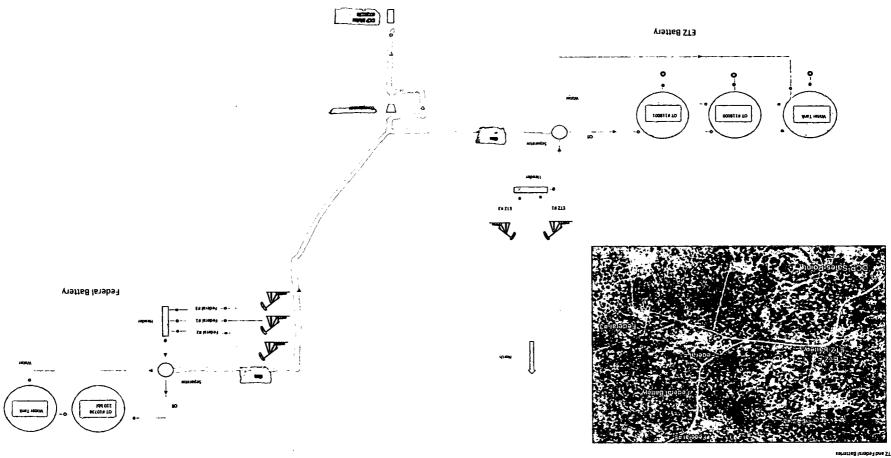
ETZ Lease NMLC063932

Well Name BOPD

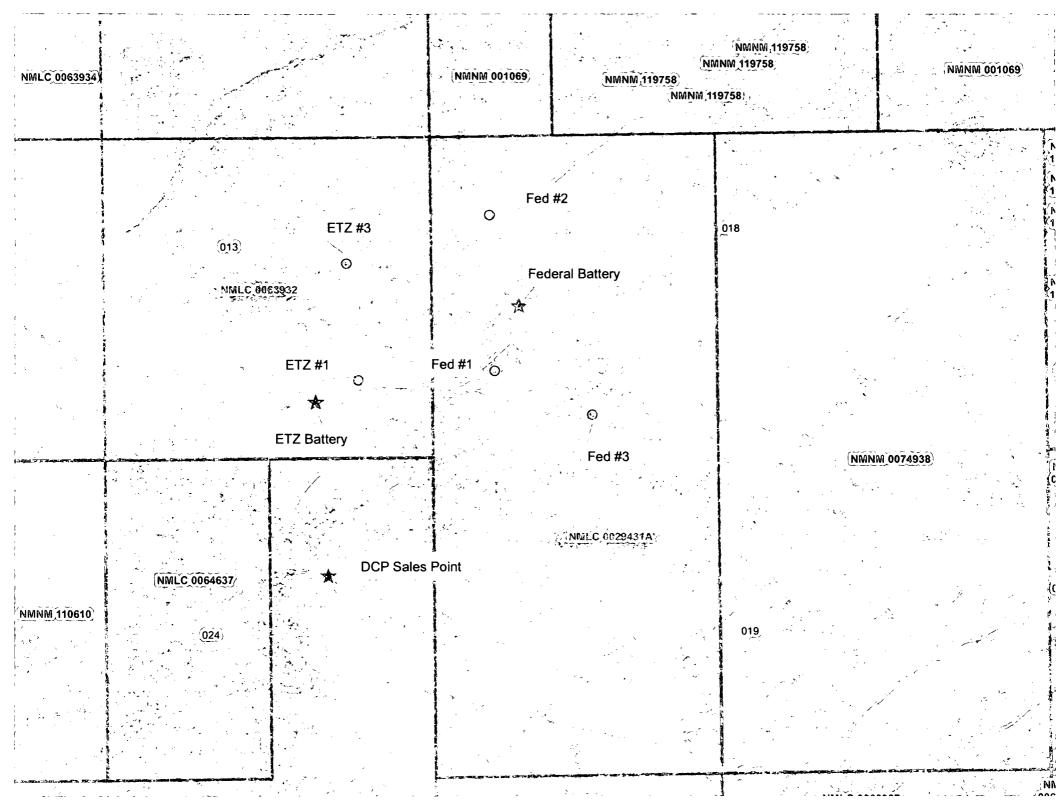
Signe	d:
Printe	d Name:
Title:	Regulatory Compliance Associate

Date: 09/19/2018

^{*}Values based on July 2018 gas sales statement.



kgw3 es.D. & Go narmemmiX esinettsell langbell bne ST3



BUREAU OF LAND MANAGEMENT CASE RECORDATION (LIVE) SERIAL REGISTER PAGE

Run Date/Time: 11/27/18 01:51 PM

Page 1 of 2

01 02-25-1920;041STAT0437;30USC226

311111: O&G LSE NONCOMP PUB LAND

Total Acres 280.620

Serial Number NMLC-0 029431A

Commodity 459: Case Disposition: AUTHORIZED

Case Type

OIL & GAS

Case File Juris:

Serial Number: NMLC-- 0 029431A

Int Rel Name & Address COG OPERATING LLC 600 W ILLINOIS AVE MIDLAND TX 797014882 LESSEE 25.000000000 **DEVON ENERGY PROD CO LP** 333 W SHERIDAN AVE OKLAHOMA CITY OK 731025010 **OPERATING RIGHTS** 0.000000000 PO BOX 1370 ARTESIA NM 882111370 **OPERATING RIGHTS** 0.000000000 LARUE C E PIONEER NATURAL RES USA INC 1401 17TH ST #1200 **DENVER CO 80202** LESSEE 75.000000000 Serial Number: NMLC-- 0 029431A

Nr Suff Subdivision Mer Twp Rng Sec SType District/Resource Area County Mgmt Agency 23 0160S 0310E 018 **ALIQ** E2SW; CARLSBAD FIELD OFFICE EDDY **BUREAU OF LAND MGMT** CARLSBAD FIELD OFFICE **BUREAU OF LAND MGMT** 23 0160S 0310E 018 LOTS 3-4: EDDY 23 0160S 0310E 019 E2NW; CARLSBAD FIELD OFFICE **EDDY BUREAU OF LAND MGMT** ALIQ 23 0160S 0310E 019 LOTS 1-2; CARLSBAD FIELD OFFICE **EDDY** BUREAU OF LAND MGMT

Serial Number: NMLC-- 0 029431A

Act Date	Code	Action	Action Remarks	Pending Office
12/31/1938	387	CASE ESTABLISHED		
12/31/1938	496	FUND CODE	05;145003	
12/31/1938	530	RLTY RATE - 12 1/20		·
12/31/1938	868	EFFECTIVE DATE		
10/01/1959	553	CASE CREATED BY ASGN	OUT OF NMLC029431;	
04/03/1961	102	NOTICE SENT-PROD STATUS		
08/10/1977	396	TRF OF INTEREST FILED	V WELCH EST/SHELTON	
02/13/1981	651	HELD BY PROD - ALLOCATED	C40T060	
02/13/1981	660	MEMO OF 1ST PROD-ALLOC	C40T060	
12/05/1983	140	ASGN FILED	SHELL OIL/SHELL WTN	
12/13/1984	139	ASGN APPROVED	EFF 01/01/84;	
01/21/1985	963	CASE MICROFILMED/SCANNED	CNUM 551,572 GLC	
10/03/1986	140	ASGN FILED	(1) SHELL/PETRUS	
11/25/1986	104	ADDTL INFO RQSTD	PETRUS OIL	
03/31/1987	269	ASGN DENIED	SHELL/PETRUS	
04/27/1987	140	ASGN FILED	SHELL WESTERN/PETRUS	
07/17/1987	139	ASGN APPROVED	EFF 05/01/87;	
07/31/1987	140	ASGN FILED	PETRUS/PRIMARY FUELS	
07/31/1987	932	TRF OPER RGTS FILED		
11/04/1987	104	ADDTL INFO RQSTD	PRIMARY FUELS	
12/28/1987	140	ASGN FILED	PETRUS/PRIMARY FUELS	
12/29/1987	957	TRF OPER RGTS DENIED		
04/12/1988	139	ASGN APPROVED	EFF 01/01/88;	
10/18/1988	932	TRF OPER RGTS FILED		
11/08/1988	933	TRF OPER RGTS APPROVED	EFF 11/01/88;	
03/03/1989	396	TRF OF INTEREST FILED	M YATES/YATES ET AL	
02/14/1990	940	NAME CHANGE RECOGNIZED	PETRUS/BRIDGE OIL	
10/23/1990	140	ASGN FILED	PRIMARY/GEODYNE NOM	

NO WARRANTY IS MADE BY BLM FOR USE OF THE DATA FOR **PURPOSES NOT INTENDED BY BLM**

BUREAU OF LAND MANAGEMENT CASE RECORDATION (LIVE) SERIAL REGISTER PAGE

Page 1 of 3 Run Date/Time: 11/27/18 01:54 PM

01 02-25-1920;041STAT0437;30USC226

Total Acres

Commodity 459: OIL & GAS

Case Type 310781: O&G RENEWAL LEASE - PD

160.000

Serial Number NMLC-0 063932

Case Disposition: AUTHORIZED

Case File Juris:

Serial Number: NMLC-- 0 063932

Name & Address			Int Rel %	Interest
COG OPERATING LLC	600 W ILLINOIS AVE	MIDLAND TX 797014882	OPERATING RIGHTS	0.000000000
KELLY GLADYS	504 W QUAY	ARTESIA NM 88210	LESSEE	50.000000000
MERIT ENE MGT PARTNERS I LP	13727 NOEL RD #500	DALLAS TX 75240	OPERATING RIGHTS	0.000000000
MERIT ENE MGT PARTNERS II LP	13727 NOEL RD #500	DALLAS TX 75240	OPERATING RIGHTS	0.000000000
MERIT ENERGY PTNRS	13727 NOEL RD #500	DALLAS TX 75240	OPERATING RIGHTS	0.000000000
MERIT ENERGY PTNRS III LP	13727 NOEL RD #500	DALLAS TX 75240	OPERATING RIGHTS	0.000000000
MERIT ENERGY PTNRS VII LP	13727 NOEL RD #500	DALLAS TX 75240	OPERATING RIGHTS	0.000000000
RUBICON OIL & GAS II LLP	508 W WALL ST STE 500	MIDLAND TX 797015062	OPERATING RIGHTS	0.00000000
RUBICON OIL & GAS II LLP	508 W WALL ST STE 500	MIDLAND TX 797015062	LESSEE	25.000000000
SLASH EXPLORATION LP	PO BOX 1973	ROSWELL NM 882021973	LESSEE	25.000000000
SLASH EXPLORATION LP	PO BOX 1973	ROSWELL NM 882021973	OPERATING RIGHTS	0.00000000
		Serial Number:	NMLC 0 0639	32
Mer Twp Rng Sec SType	Nr Suff Subdivision	District/Resource Area	County N	Agmt Agency
23 0160S 0300E 013 ALIQ	SE;	CARLSBAD FIELD OFFICE	EDDY B	UREAU OF LAND MGMT

Serial Number: NMLC-- 0 063932

Act Date	Code	Action	Action Remarks	Pending Office
12/13/1938	387	CASE ESTABLISHED		
12/13/1938	496	FUND CODE	05;145003	
12/13/1938	868	EFFECTIVE DATE		
01/29/1941	553	CASE CREATED BY ASGN	OUT OF NMLC029423;	
11/15/1956	102	NOTICE SENT-PROD STATUS		
11/04/1958	650	HELD BY PROD - ACTUAL		
11/04/1958	658	MEMO OF 1ST PROD-ACTUAL		
12/01/1959	242	LEASE RENEWED	THRU 11/30/69;	
12/01/1959	549	RLTY RATE 12.5-256 SCB C		
12/01/1959	868	EFFECTIVE DATE	LAST RENEWAL;	
12/03/1959	232	LEASE COMMITTED TO UNIT	NMNM70961X; HENSHAW DE	
08/05/1969	314	RENEWAL APLN FILED		
03/05/1970	039	POST AUTH APLN DENIED	RENEWAL LSE APLN	
10/17/1981	909	BOND ACCEPTED	EFF 11/17/80;NM0947	
12/05/1983	932	TRF OPER RGTS FILED		
02/21/1984	933	TRF OPER RGTS APPROVED	EFF 01/01/84;	
10/08/1986	932	TRF OPER RGTS FILED		
12/30/1986	932	TRF OPER RGTS FILED		
01/26/1987	933	TRF OPER RGTS APPROVED	EFF 01/01/87;	
01/26/1987	933	TRF OPER RGTS APPROVED	EFF 11/01/86;	
02/03/1987	963	CASE MICROFILMED/SCANNED	CNUM 102,309 DS	
02/25/1987	932	TRF OPER RGTS FILED		
03/06/1987	933	TRF OPER RGTS APPROVED	EFF 03/01/87;	
11/23/1987	932	TRF OPER RGTS FILED		

NO WARRANTY IS MADE BY BLM FOR USE OF THE DATA FOR **PURPOSES NOT INTENDED BY BLM** Bureau of Land Management Carlsbad Field Office 620 East Greene Street Carlsbad, New Mexico 88220 575-234-5972

ETZ and Federal 26 Wells (see list below) Zimmerman Oil & Gas Exploration Inc. November 28, 2018 Condition of Approval Lease Commingling & Off lease sales of production

- 1. This approval is subject to like approval by the New Mexico Oil Conservation Division.
- 2. This agency shall be notified of any spill or discharge as required by NTL-3A.
- 3. This agency reserves the right to modify or rescind approval whenever it determines continued use of the approved method may adversely affect the surface or subsurface environments.
- 4. This approval does not constitute right-of-way approval for any off-lease activities. Within 30 days, an application for right-of-way approval must be submitted to the Realty Section if not already done.
- 5. Approval for combining production from various sources is a privilege which is granted to lessees for the purpose of aiding conservation and extending the economic life of leases. Applicants should be cognizant that failure to operate in accordance with the provisions outlined in the Authorized Officer's conditions of approval and/or subsequent stipulations or modifications will subject such approval to revocation.
- 6. Gas measurement for allocation must be measured as per Onshore Order #5 or 43 CFR 3175 and API requirements for sales meters, or as approved in this approval to commingle production.
- 7. Oil measurement for allocation must be measured as per Onshore Order #4 or 43 CFR 3174 and API requirements for oil measurement, or as approved in this approval to commingle production.
- All gas and oil subject to royalty shall be measured as per federal regulations and shall be reported to ONRR as required.

 All gas which is vented, flared or used on lease shall be reported as per 43 CFR 3179 to ONRR. All gas which is vented of flared shall be subject to royalty, unless prior approval was given by the authorized officer. These volumes are royalty bearing and shall be reported on OGOR "B" as disposition code."33" for royalty-bearing flared gas and disposition code of the code

DC 63 = Vented gas - royalty due

- 9. This agency shall be notified of any change in sales method or location of sales point.
- 10. Additional wells and/or leases/CAs require additional commingling approvals.
- 11. Notify this office 24 Hrs. prior to any meter proving to allow time for an inspector to witness.
- 12. Submit meter numbers upon installation of meters and also provide updated facility diagram with meters numbers.
- 13. Coriolis meters (CMS) will be proven, as per API, BLM, and NMOCD specifications, when installed, once per month for the first 3 months (to establish a consistent repeatability factor), and then CMS meter proving frequency requirement will be as per applicable BLM regulations, notwithstanding further guidance from the local BLM authorized officer. The factor obtained will be used to allocate the production volumes.

14. This approval does not authorize any by passes around any allocation meter or metering separator, this is to include the use of headers to divert production other production equipment other than the approve measurement points.

ETZ Federal 1H	3001503890, San Andres	NMLC063932
ETZ Federal 3H	3001503892, San Andres/Queen	NMLC063932
Federal 26 1H	3001510447, San Andres	NMLC029431A
Federal 26 2H	3001504851, San Andres/Queen	NMLC029431A
Federal 26 3H	3001521479, San Andres	NMLC029431A
Lease NMLC063932	Royalty Rate Sch C 12.5 - 25%	
Lease NMI C029431A	Royalty Rate 12.5%	