BUF	UNITED STATE PARTMENT OF THE I REAU OF LAND MAN	NTERIOR OC		OME Expir e Serial No.	M APPROVED 1 No. 1004-0137 es: July 31, 2010 M 3 2 6 3 6	
Do not use this	NOTICES AND REPC form for proposals t Use Form 3160-3 (A	ORTS ON WELLS o drill or to re-enter a PD) for such proposa	6. If In	dian, Allottee ór T		
SUBMIT IN TRIPLICATE – Other instructions on page 2. 1. Type of Well			7. If Ui	7. If Unit of CA/Agreement, Name and/or No.		
Oil Well Gas	Well 🔲 Other			Name and No. Federal 11 8T		
2. Name of Operator CHEVRON USA INC			9. API	9. API Well No. 30-015-33056-00		
3a. Address 5301 DEAUVILLE BLVD, RM. N4707 MIDLAND, TX, 79706		3b. Phone No. (include area c 432-687-7786		10. Field and Pool or Exploratory Area		
4. Location of Well (Footage, Sec., T. Sec 11, T23S, R28E, 545' FNL, 800' FEL		11. Co	11. Country or Parish, State Eddy County, NM			
12. CHE	CK THE APPROPRIATE BO	X(ES) TO INDICATE NATUR	RE OF NOTICE, REP	ORT OR OTHER	DATA .	
TYPE OF SUBMISSION		T	YPE OF ACTION			
Notice of Intent	Acidize	Deepen Fracture Treat	Production (S	tart/Resume)	Water Shut-Off Well Integrity	
Subsequent Report	Change Plans	New Construction	Recomplete	Abandon	Other	
Final Abandonment Notice	Convert to Injection	Plug Back	Water Dispos	al .		
Chevron USA, Inc respectfully requ		s follows:	nts, menuonig rectama	tion, have been co	mpleted and the operator has	
Chevron USA, Inc respectfully requ 1. Notify BLM 24 hours prior to MIF 2. MIRU, pull rods, NU BOP, pull tu 3. Set CIBP @ 5800' 4. Spot 145 sx CL C cement f/ 580 be verified via the NMOCD website 5. Spot 25 sx CL C cement f/ 3398' 5. Spot 30 sx CL C cement f/ 2724' 7. Spot 65 sx CL C cement f/ 556' t 8. Cut off wellhead 3' below grade,	uests to abandon this well a RU, in accordance with appl ubing 0' t/ 4500' (Perfs, Brushy Ca e). WOC, tag @ 4718' or be ' t/ 3171' (DV Tool) ' t/ 2453' (Delaware, B. Salt V surface (T. Salt, Shoe, Fre Verify Cement To Surface.	s follows: icable COAs anyon, and possible perfs ba etter, pressure test to 500 ps) esh Water) install required dry hole mar	sed off well informa for 10 minutes	tion received from	n RockCliff, but which could no	
Chevron USA, Inc respectfully requ 1. Notify BLM 24 hours prior to MIF 2. MIRU, pull rods, NU BOP, pull tu 3. Set CIBP @ 5800' 4. Spot 145 sx CL C cement f/ 580' be verified via the NMOCD website 5. Spot 25 sx CL C cement f/ 3398' 6. Spot 30 sx CL C cement f/ 2724' 7. Spot 65 sx CL C cement f/ 556' t 8. Cut off wellhead 3' below grade, All cement plugs will be class "C" o	uests to abandon this well a RU, in accordance with appl ubing 0' t/ 4500' (Perfs, Brushy Ca e). WOC, tag @ 4718' or be ' t/ 3171' (DV Tool) ' t/ 2453' (Delaware, B. Salt V surface (T. Salt, Shoe, Fre Verify Cement To Surface.	s follows: icable COAs anyon, and possible perfs ba etter, pressure test to 500 ps) esh Water) install required dry hole mar	sed off well informa i for 10 minutes ker as per COA's, tr	tion received fror urn over to reclar	n RockCliff, but which could no nation.	
Chevron USA, Inc respectfully requ 1. Notify BLM 24 hours prior to MIF 2. MIRU, pull rods, NU BOP, pull tu 3. Set CIBP @ 5800' 4. Spot 145 sx CL C cement f/ 580' be verified via the NMOCD website 5. Spot 25 sx CL C cement f/ 3398' 6. Spot 30 sx CL C cement f/ 2724' 7. Spot 65 sx CL C cement f/ 556' t 8. Cut off wellhead 3' below grade.	uests to abandon this well a RU, in accordance with appl ubing 0' t/ 4500' (Perfs, Brushy Ca e). WOC, tag @ 4718' or be ' t/ 3171' (DV Tool) ' t/ 2453' (Delaware, B. Salt V surface (T. Salt, Shoe, Fre Verify Cement To Surface.	s follows: icable COAs anyon, and possible perfs ba etter, pressure test to 500 ps) esh Water) install required dry hole mar	sed off well informa i for 10 minutes ker as per COA's, ti SEE	tion received fror urn over to reclar	n RockCliff, but which could no nation.	
Chevron USA, Inc respectfully requ 1. Notify BLM 24 hours prior to MIF 2. MIRU, pull rods, NU BOP, pull tu 3. Set CIBP @ 5800' 4. Spot 145 sx CL C cement f/ 580' be verified via the NMOCD website 5. Spot 25 sx CL C cement f/ 3398' 6. Spot 30 sx CL C cement f/ 2724' 7. Spot 65 sx CL C cement f/ 556' t 8. Cut off wellhead 3' below grade.	uests to abandon this well a RU, in accordance with appl ubing 0' t/ 4500' (Perfs, Brushy Ca a). WOC, tag @ 4718' or be ' t/ 3171' (DV Tool) ' t/ 2453' (Delaware, B. Salt t/ surface (T. Salt, Shoe, Fre Verify Cement To Surface, or "H" with a closed loop sys	s follows: icable COAs anyon, and possible perfs ba etter, pressure test to 500 ps) esh Water) install required dry hole mar item used.	sed off well informa i for 10 minutes ker as per COA's, ti SEE	tion received from urn over to reclar ATTACH DITIONS	n RockCliff, but which could no nation. BOF APPROVAL RECEIVED JUN 2.5 2019	
Chevron USA, Inc respectfully requ 1. Notify BLM 24 hours prior to MIF 2. MIRU, pull rods, NU BOP, pull tu 3. Set CIBP @ 5800' 4. Spot 145 sx CL C cement f/ 580' be verified via the NMOCD website 5. Spot 25 sx CL C cement f/ 3398' 6. Spot 30 sx CL C cement f/ 2724' 7. Spot 65 sx CL C cement f/ 556' t 8. Cut off wellhead 3' below grade, All cement plugs will be class "C" o	uests to abandon this well a RU, in accordance with appl ubing 0' t/ 4500' (Perfs, Brushy Ca a). WOC, tag @ 4718' or be ' t/ 3171' (DV Tool) ' t/ 2453' (Delaware, B. Salt t/ surface (T. Salt, Shoe, Fre Verify Cement To Surface, or "H" with a closed loop sys	s follows: icable COAs anyon, and possible perfs ba etter, pressure test to 500 ps) esh Water) install required dry hole mar item used.	sed off well informa i for 10 minutes ker as per COA's, tr SEE CON	tion received from urn over to reclar ATTACH DITIONS	n RockCliff, but which could no nation. BOF APPROVAL RECEIVED JUN 2.5 2019	
Chevron USA, Inc respectfully requ 1. Notify BLM 24 hours prior to MIF 2. MIRU, pull rods, NU BOP, pull tu 3. Set CIBP @ 5800' 4. Spot 145 sx CL C cement f/ 580' be verified via the NMOCD website 5. Spot 25 sx CL C cement f/ 3398' 6. Spot 30 sx CL C cement f/ 2724' 7. Spot 65 sx CL C cement f/ 556' t 8. Cut off wellhead 3' below grade, All cement plugs will be class "C" o	uests to abandon this well a RU, in accordance with appl ubing 0' t/ 4500' (Perfs, Brushy Ca e). WOC, tag @ 4718' or be ' t/ 3171' (DV Tool) ' t/ 2453' (Delaware, B. Salt t/ surface (T. Salt, Shoe, Fre Verify Cement To Surface, or "H" with a closed loop sys	s follows: icable COAs anyon, and possible perfs ba etter, pressure test to 500 ps) esh Water) install required dry hole mar tem used. $\frac{1}{T_{typed}}$ Title P&A Er	sed off well informa i for 10 minutes ker as per COA's, tr SEE CON ngineer/Project Man	tion received from urn over to reclar ATTACH DITIONS	n RockCliff, but which could no nation. ED FOR OF APPROVAL	
Chevron USA, Inc respectfully required to the second state of the	uests to abandon this well a RU, in accordance with appl ubing 0' t/ 4500' (Perfs, Brushy Ca a). WOC, tag @ 4718' or be ' t/ 3171' (DV Tool) ' t/ 2453' (Delaware, B. Salt t/ surface (T. Salt, Shoe, Fre Verify Cement To Surface, or "H" with a closed loop sys true and correct. Name (Printed THIS SPACE I	s follows: icable COAs anyon, and possible perfs ba etter, pressure test to 500 ps) esh Water) install required dry hole mar tem used. <i>t</i> (<i>Typed</i>) Title P&A Er Date 04/12/2 FOR FEDERAL OR ST	sed off well informa i for 10 minutes ker as per COA's, tr SEE CON ngineer/Project Man	tion received from urn over to reclar ATTACH DITIONS	n RockCliff, but which could no nation. ED FOR OF APPROVAL RECEIVED JUN 2, 5 2019 ISTRICT II-ARTESIAO.C.T	
Chevron USA, Inc respectfully requ 1. Notify BLM 24 hours prior to MIF 2. MIRU, pull rods, NU BOP, pull to 3. Set CIBP @ 5800' 4. Spot 145 sx CL C cement f/ 580 be verified via the NMOCD website 5. Spot 25 sx CL C cement f/ 3398' 6. Spot 30 sx CL C cement f/ 2724' 7. Spot 65 sx CL C cement f/ 556' t 8. Cut off wellhead 3' below grade, All cement plugs will be class "C" of 14. Thereby certify that the foregoing is Nick Glann Signature	uests to abandon this well a RU, in accordance with appl ubing 0' t/ 4500' (Perfs, Brushy Ca e). WOC, tag @ 4718' or be ' t/ 3171' (DV Tool) ' t/ 2453' (Delaware, B. Salt t/ surface (T. Salt, Shoe, Fre Verify Cement To Surface, or "H" with a closed loop sys true and correct. Name (<i>Printed</i> THIS SPACE I Approval of this notice does title to those rights in the subject	s follows: icable COAs anyon, and possible perfs ba etter, pressure test to 500 ps) esh Water) install required dry hole mar tem used. <i>t/Typed)</i> Title P&A Er Date 04/12/2 FOR FEDERAL OR S	sed off well informa i for 10 minutes ker as per COA's, tr SEE CON ngineer/Project Man	tion received from urn over to reclar ATTACH DITIONS ager	n RockCliff, but which could no nation. ED FOR OF APPROVAL RECEIVED JUN 2, 5 2019 ISTRICT II-ARTESIAO.C.T	
Chevron USA, Inc respectfully required to the second secon	uests to abandon this well a RU, in accordance with applubing 0' t/ 4500' (Perfs, Brushy Ca a). WOC, tag @ 4718' or be ' t/ 3171' (DV Tool) ' t/ 2453' (Delaware, B. Salt t/ surface (T. Salt, Shoe, Fre Verify Cement To Surface, or "H" with a closed loop sys THIS SPACE I THIS SPACE I Common d. Approval of this notice does title to those rights in the subject sthereon.	s follows: icable COAs anyon, and possible perfs ba etter, pressure test to 500 ps) esh Water) install required dry hole mar tem used. <i>t(Typed)</i> Title P&A Er Date 04/12/2 FOR FEDERAL OR S ⁻ not warrant or certify t lease which would Office crime for any person knowingly	sed off well informa for 10 minutes ker as per COA's, to SEE CON agineer/Project Man 1019 FATE OFFICE L SALT T-D	tion received from urn over to reclar ATTACH DITIONS ager JSE	n RockCliff, but which could no nation. ED FOR OF APPROVAL JUN 2.5 2019 JUN 2.5 2019 ISTRICTILARTESIAO.C.E	

,

GENERAL INSTRUCTIONS

This form is designed for submitting proposals to perform certain well operations and reports of such operations when completed as indicated on Federal and Indian lands pursuant to applicable Federal law and regulations. Any necessary special instructions concerning the use of this form and the number of copies to be submitted, particularly with regard to local area or regional procedures and practices, are either shown below, will be issued by or may be obtained from the local Federal office.

SPECIFIC INSTRUCTIONS

Item 4 - Locations on Federal or Indian land should be described in accordance with Federal requirements. Consult the local Federal office for specific instructions.

Item 13 - Proposals to abandon a well and subsequent reports of abandonment should include such special information as is required by the local Federal office. In addition, such proposals and reports should include reasons for the abandonment; data on any former or present productive zones or other zones with present significant fluid contents not sealed off by cement or otherwise; depths (top and bottom) and method of placement of cement plugs; mud or other material placed below, between and above plugs; amount, size, method of parting of any casing, liner or tubing pulled and the depth to the top of any tubing left in the hole; method of closing top of well and date well site conditioned for final inspection looking for approval of the abandonment.

NOTICES

The Privacy Act of 1974 and the regulation in 43 CFR 2.48(d) provide that you be furnished the following information in connection with information required by this application.

AUTHORITY: 30 U.S.C. 181 et seq., 351 et seq., 25 U.S.C. 396; 43 CFR 3160.

PRINCIPAL PURPOSE: The information is used to: (1) Evaluate, when appropriate, approve applications, and report completion of subsequent well operations, on a Federal or Indian lease; and (2) document for administrative use, information for the management, disposal and use of National Resource lands and resources, such as: (a) evaluating the equipment and procedures to be used during a proposed subsequent well operation and reviewing the completed well operations for compliance with the approved plan; (b) requesting and grantingapproval to perform those actions covered by 43 CFR 3162.3-2, 3162.3-3, and 3162.3-4; (c) reporting the beginning or resumption of production, as required by 43 CFR 3162.4-1(c)and (d) analyzing future applications to drill or modify operations in light of data obtained and methods used.

ROUTINE USES: Information from the record and/or the record will be transferred to appropriate Federal, State, local or foreign agencies, when relevant to civil, criminal or regulatory investigations or prosecutions in connection with congressional inquiries or to consumer reporting agencies to facilitate collection of debts owed the Government.

EFFECT OF NOT PROVIDING THE INFORMATION: Filing of this notice and report and disclosure of the information is mandatory for those subsequent well operations specified in 43 CFR 3162.3-2, 3162.3-3, 3162.3-4.

The Paperwork Reduction Act of 1995 requires us to inform you that:

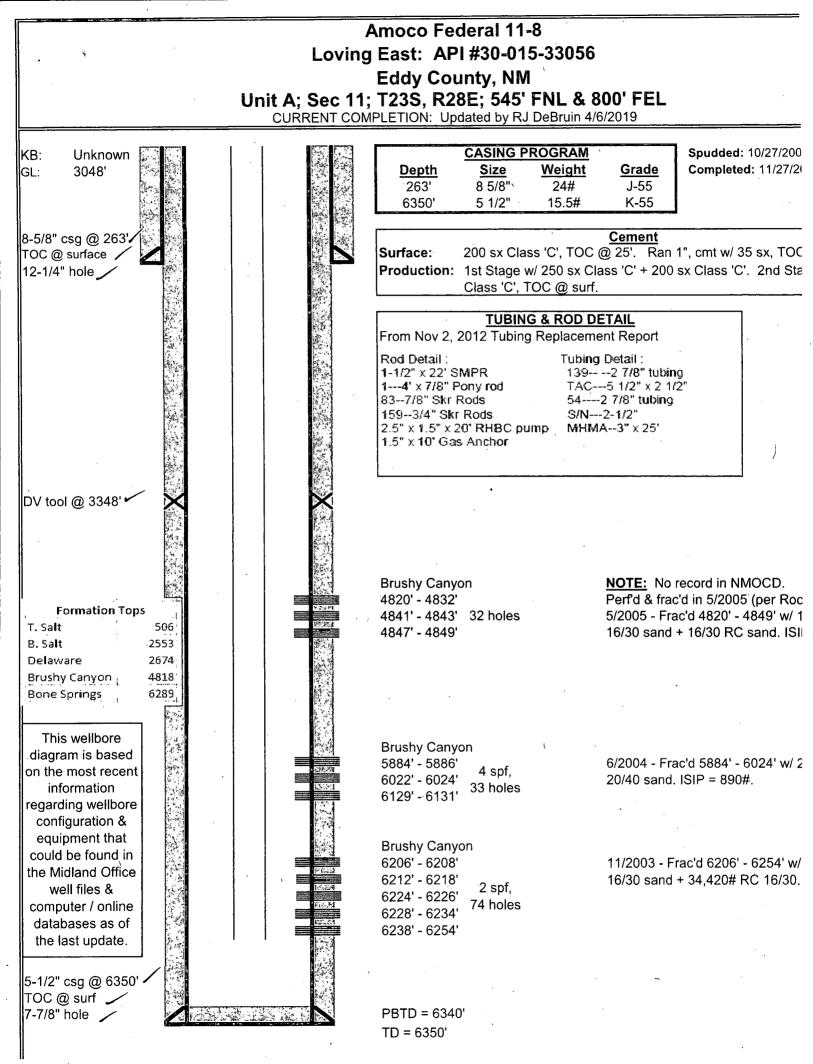
The BLM collects this information to evaluate proposed and/or completed subsequent well operations on Federal or Indian oil and gas leases.

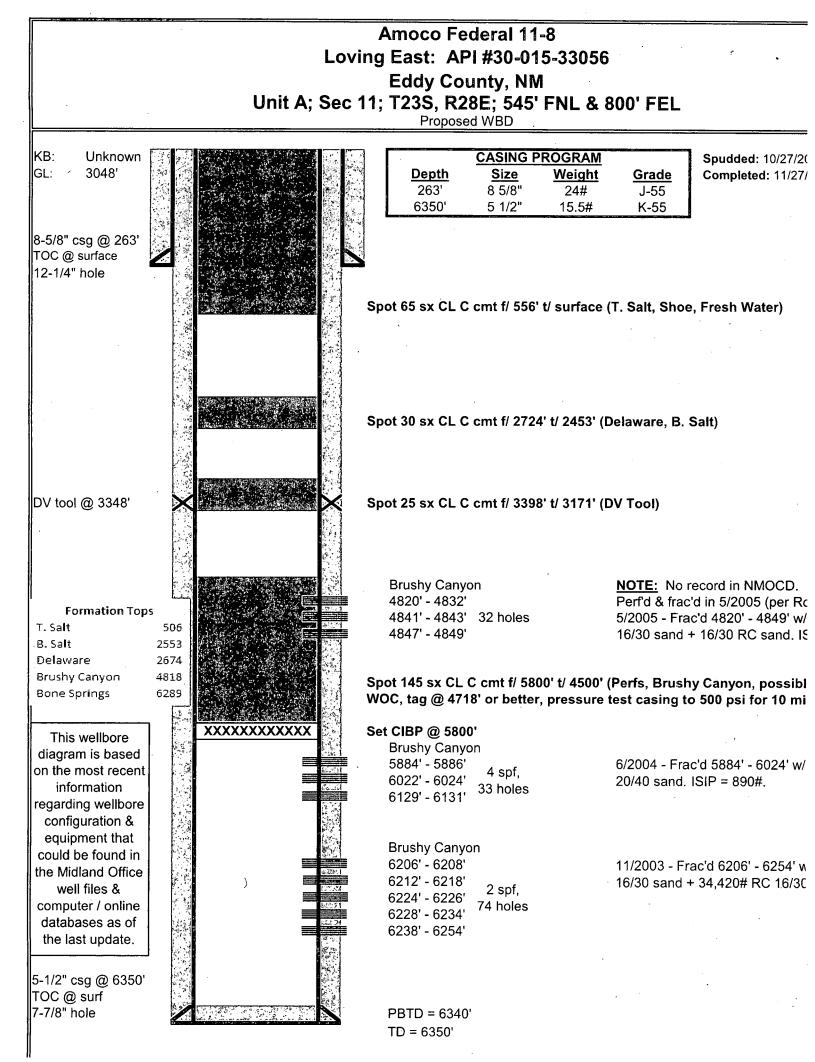
Response to this request is mandatory.

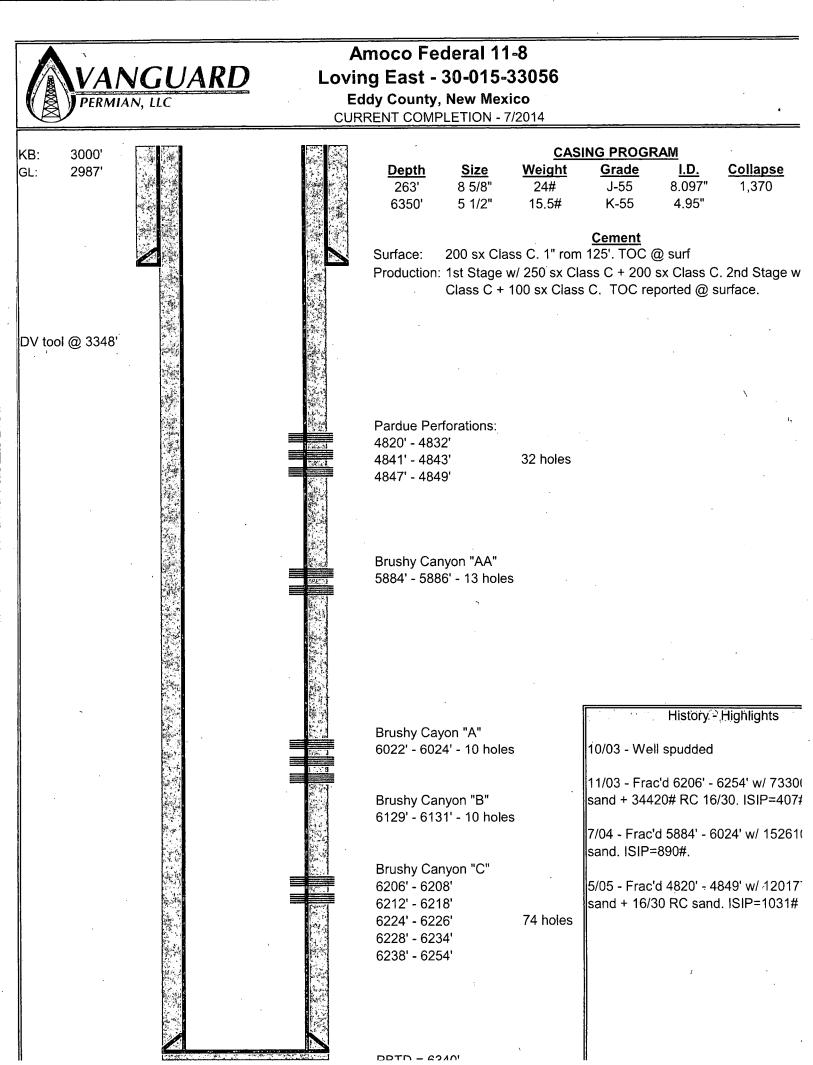
The BLM would like you to know that you do not have to respond to this or any other Federal agency-sponsored information collection unless it displays a currently valid OMB control number.

a fin the second second second

BURDEN HOURS STATEMENT: Public reporting burden for this form is estimated to average 8 hours per response, including the time for reviewing instructions, gathering and maintaining data, and completing and reviewing the form. Direct comments regarding the burden estimate or any other aspect of this form to U.S. Department of the Interior, Bureau of Land Management (1004-0137), Bureau Information Collection Clearance Officer (WO-630), 1849 C St., N.W., Mail Stop 401 LS, Washington, D.C. 20240







BUREAU OF LAND MANAGEMENT Carlsbad Field Office 620 East Greene Street Carlsbad, New Mexico 88220 575-234-5972

Permanent Abandonment of Federal Wells Conditions of Approval

Failure to comply with the following Conditions of Approval may result in a Notice of Incidents of Noncompliance (INC) in accordance with 43 CFR 3163.1.

1. Plugging operations shall commence within <u>minety (90)</u> days from the approval date of this Notice of Intent to Abandon.

If you are unable to plug the well by the 90th day provide this office, prior to the 90th day, with the reason for not meeting the deadline and a date when we can expect the well to be plugged. Failure to do so will result in enforcement action.

The rig used for the plugging procedure cannot be released and moved off without the prior approval of the authorized officer. Failure to do so may result in enforcement action.

2. <u>Notification</u>: Contact the appropriate BLM office at least 24 hours prior to the commencing of any plugging operations. For wells in Chaves and Roosevelt County, call 575-627-0272; Eddy County, call 575-361-2822; Lea County, call 575-393-3612.

3. <u>Blowout Preventers</u>: A blowout preventer (BOP), as appropriate, shall be installed before commencing any plugging operation. The BOP must be installed and maintained as per API and manufacturer recommendations. The minimum BOP requirement is a 2M system for a well not deeper than 9,090 feet; a 3M system for a well not deeper than 13,636 feet; and a 5M system for a well not deeper than 22,727 feet.

4. <u>Mud Requirement</u>: Mud shall be placed between all plugs. Minimum consistency of plugging mud shall be obtained by mixing at the rate of 25 sacks (50 pounds each) of gel per 100 barrels of **brine** water. Minimum nine (9) pounds per gallon.

5. <u>Cement Requirement</u>: Sufficient cement shall be used to bring any required plug to the specified depth and length. Any given cement volumes on the proposed plugging procedure are merely estimates and are not final. Unless specific approval is received, no plug except the surface plug shall be less than 25 sacks of cement. Any plug that requires a tag will have a minimum WOC time of 4 hours.

In lieu of a cement plug across perforations in a cased hole (not for any other plugs), a bridge plug set within 50 feet to 100 feet above the perforations shall be capped with 25 sacks of cement. If a bailer is used to cap this plug, 35 feet of cement shall be sufficient. Before pumping or bailing cement on top of CIBP, tag will be required to verify depth. Based on depth, a tag of the cement may be deemed necessary.

• Unless otherwise specified in the approved procedure, the cement plug shall consist of either Neat Class "C", for up to 7,500 feet of depth or Neat Class "H", for deeper than 7,500 feet plugs.

6. <u>Dry Hole Marker</u>: All casing shall be cut-off at the base of the cellar or 3 feet below final restored ground level (whichever is deeper). The BLM is to be notified a minimum of 4 hours prior to the wellhead being cut off to verify that cement is to surface in the casing and all annuluses. Wellhead cut off shall commence within ten (10) calendar days of the well being plugged. If the cut off cannot be done by the 10th day, the BLM is to be contacted with justification to receive an extension for completing the cut off.

The well bore shall then be capped with a 4-inch pipe, 10-feet in length, 4 feet above ground and embedded in cement, unless otherwise noted in COA (requirements will be attached). The following information shall be permanently inscribed on the dry hole marker: well name and number, name of the operator, lease serial number, surveyed location (quarter-quarter section, section, township and range or other authorized survey designation acceptable to the authorized officer such as metes and bounds).

7. <u>Subsequent Plugging Reporting</u>: Within 30 days after plugging work is completed, file one original and three copies of the Subsequent Report of Abandonment, Form 3160-5 to BLM. The report should give in detail the manner in which the plugging work was carried out, the extent (by depths) of cement plugs placed, and the size and location (by depths) of casing left in the well. <u>Show date well was plugged</u>.

8. <u>Trash</u>: All trash, junk and other waste material shall be contained in trash cages or bins to prevent scattering and will be removed and deposited in an approved sanitary landfill. Burial on site is not permitted.

Following the submission and approval of the Subsequent Report of Abandonment, surface restoration will be required. See attached reclamation objectives.