District 1 1625 N. French Dr., Hobbs, NM 88240 Phone: (575) 393-6161 Fax: (575) 393-0720

Phone: (575) 393-6161 Fax: (575) 393-0720 <u>District II</u> 811 S. First St., Artesia, NM 88210 Phone: (575) 748-1283 Fax: (575) 748-9720 <u>District III</u> 1000 Rio Brazos Road, Aztec, NM 87410 Phone: (505) 334-6178 Fax: (505) 334-6170 <u>District IV</u> 1220 S. St. Francis Dr., Sante Fe, NM 87505 Phone: (505) 476-3460 Fax: (505) 476-3462

State of New Mexico Energy, Minerals & Natural Resources Department OIL CONSERVATION DIVISION 1220 South St. Francis Dr. Sante Fe, NM 87505

FORM C-102 Revised August 1, 2011 Submit one copy to appropriate **District Office**

AMENDED REPORT

WELL LOCATION AND ACREAGE DEDICATION PLAT

^{'API Number} 30-015-44701			98	² Pool Code 220		PURPLE SAGE; WOLFCAMP (G/				
⁴ Property 0 320798				· · •	⁶ Well Number #704H					
⁷ ogrid 7377	⁸ Operator Name EOG RESOURCES, INC.							⁹ Elevation 3035'		
¹⁰ Surface Location										
UL or lot no. N	Section 16	Township 26–S	Range 30-E		Feet from the 260'	e North/South line SOUTH	Feet from the 2035'	East/West line WEST	County EDDY	

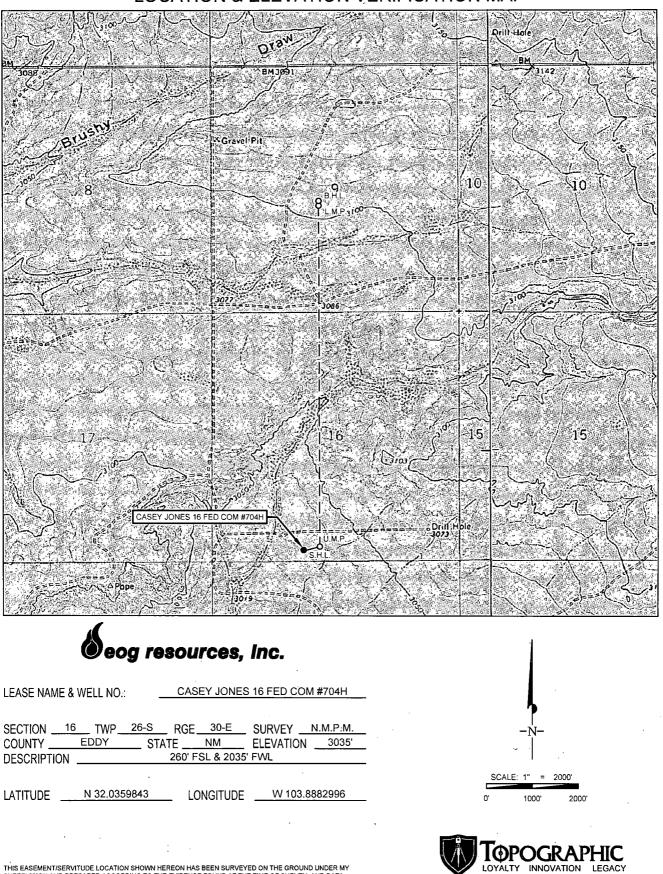
UL or lot no. K	Section 9	Township 26–S	Range 30–E	Lot Idn —	Feet from the 2428'	North/South line SOUTH	Feet from the 2327'	East/West line WEST	County EDDY
¹² Dedicated Acres 480.00	¹³ Joint or]	nfill ¹⁴ Co	onsolidation Co	le ^{IS} Orde	r No.			•	

No allowable will be assigned to this completion until all interests have been consolidated or a non-standard unit has been approved by the division.

16 		BOTTOM HOI NEW MEX NAD X=679 Y=384 LAT.: N 32 LONG.: W 1	ICO EAST 1983 506.27 600.20 !°03'23.62" 03°53'14.42"	AZ = 359.76° 100.0'	330'	, 230'	¹⁷ OPERATOR CERTIFICATION I hereby certify that the information contained herein is true and complete to the best of my knowledge and belief, and that this organization either owns a working inderest or unleased minural interest in the land including the proposed bottom hale location or has a right to drill this well at this location pursuant to a contract with an owner of such a mineral or working inderest, or to a voluntary pooling agreement or a compulsory pooling order heretofore entered by the division.
	NEW MEX NAD X=679 Y=384 LAT.: N 32	OST PERF. (ICO EAST 1983 506.68 500.20 2°03'22.63" 03°53'14.42"	X=677178.62 Y=384813.24 2327 Z327 X=677187.53 Y=382155.85 8		2428 2328 AZ = 359.66" 734.7"	X=670835.28 Y=384832.60 330' 330' 9	Mily Follis 05/15/19 Signature Date Emily Follis Printed Name emily follis@eog.resources.com E-mail Address
		SURFACE LC			RODUCING AREA	X=679846.52 Y=382174.37 UPPER MOST PERF. NEW MEXICO EAST NAD 1983	¹⁸ SURVEYOR CERTIFICATION I hereby certify that the well location shown on this plat was plotted from field notes of actual surveys made by me or under my supervision, and that the same is true to the best of my belief.
		NAD 19 X=6792 Y=3771 LAT.: N 32.0 LONG.: W 103	83 39 14 359843 .8882996 X=677205.37 Y=376839.93	<u>AZ = 75,86</u> 294.4' 2321' 2321' 2035 111177564		X=679525 Y=377186 LAT.: N 32.0361788 LONG.: W 103.8873774 330' 330' X=679855.37 Y=376857.74	Date of Survey of BartesMcKu Support

Rup 8-23-19

LOCATION & ELEVATION VERIFICATION MAP

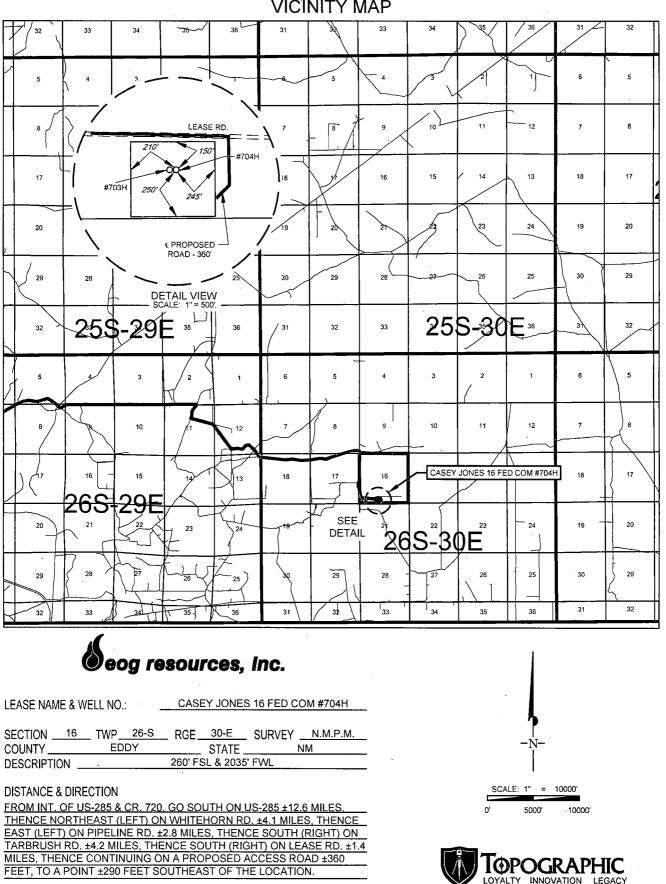


THIS EASEMENT/SERVITUDE LOCATION SHOWN HEREON HAS BEEN SURVEYED ON THE GROUND UNDER MY SUPERVISION AND PREPARED ACCORDING TO THE EVIDENCE FOUND AT THE TIME OF SURVEY, AND DATA PROVIDED BY EOG RESOURCES, INC. THIS CERTIFICATION IS MADE AND LIMITED TO THOSE PERSONS OR ENTITIES SHOWN ON THE FACE OF THIS PLAT AND IS NON-TRANSFERABLE. THIS SURVEY IS CERTIFIED FOR THIS TRANSACTION ONLY.

ALL BEARINGS, DISTANCES, AND COORDINATE VALUES CONTAINED HEREON ARE GRID BASED UPON THE NEW MEXICO STATE PLANE COORDINATE SYSTEM, EAST ZONE OF THE NORTH AMERICAN DATUM 1983, U.S. SURVEY FEET. 1400 EVERMAN PARKWAY, Ste. 197 - FT. WORTH, TEXAS 76140 TELEPHONE: (817) 744-7512 - FAX (817) 744-7548 2903 NORTH BIG SPRING - MIDLAND, TEXAS 79705 TELEPHONE: (432) 682-1653 OR (800) 767-1653 - FAX (432) 682-1743 WWW.TOPOGRAPHIC.COM

S/SURVEY/EOG_MIDLAND/CASEY_JONES_16_FED_COM/FINAL_PRODUCTS/LO_CASEY_JONES_16_FED_COM_704H_REV2.DWG 8/7/2018 7:27:33 AM tstewart

EXHIBIT 2 VICINITY MAP

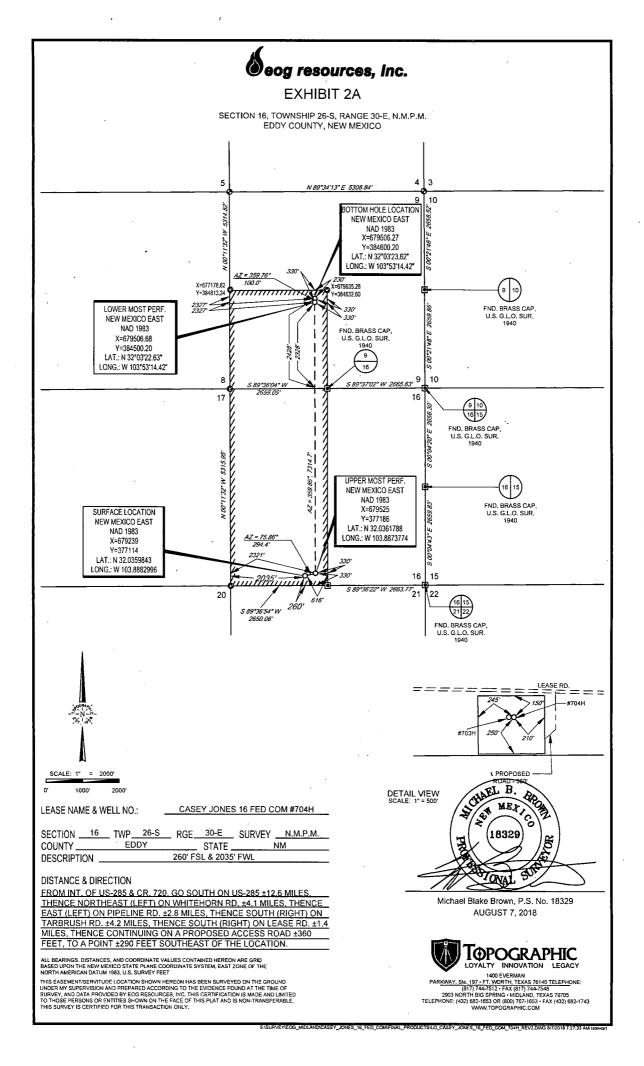


THIS EASEMENT/SERVITUDE LOCATION SHOWN HEREON HAS BEEN SURVEYED ON THE GROUND UNDER MY SUPERVISION AND PREPARED ACCORDING TO THE EVIDENCE FOUND AT THE TIME OF SURVEY, AND DATA PROVIDED BY EOG RESOURCES, INC. THIS CERTIFICATION IS MADE AND LIMITED TO THOSE PERSONS OR ENTITIES SHOWN ON THE FACE OF THIS PLAT AND IS NON-TRANSFERABLE. THIS SURVEY IS CERTIFIED FOR THIS TRANSACTION ONLY.

ALL BEARINGS, DISTANCES, AND COORDINATE VALUES CONTAINED HEREON ARE GRID BASED UPON THE NEW MEXICO STATE PLANE COORDINATE SYSTEM, EAST ZONE OF THE NORTH AMERICAN DATUM 1983, U.S. SURVEY FEET.

S/ISURVEY/EOG_MIDLAND/CASEY_JONES_16_FED_COM/FINAL_PRODUCTS/LO_CASEY_JONES_16_FED_COM_704H_REV2.DWG 8/7/2018 7:27:33 AM tstewart


1400 EVERMAN PARKWAY, Ste. 197 + FT. WORTH, TEXAS 76140 TELEPHONE: (817) 744-7512 - FAX (817) 744-7548 2903 NORTH BIG SPRING - MIDLAND, TEXAS 79705 TELEPHONE: (432) 682-1653 OR (800) 767-1653 - FAX (432) 682-1743 WWW.TOPOGRAPHIC.COM





SECTION 16, TOWNSHIP 26-S, RANGE 30-E, N.M.P.M. EDDY COUNTY, NEW MEXICO

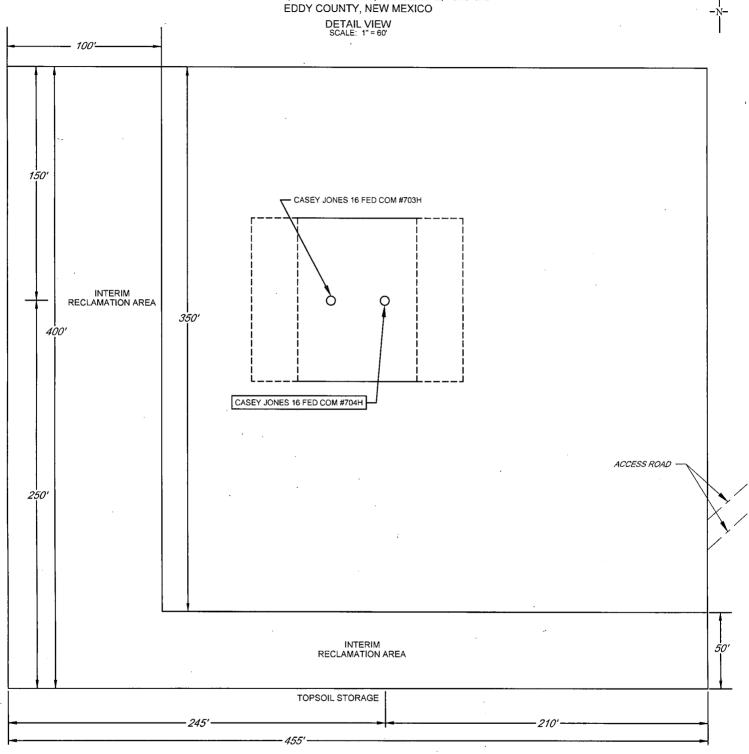
> DETAIL VIEW SCALE: 1" = 100'



ORIGINAL DOCUMENT SIZE: 8.5" X 11"

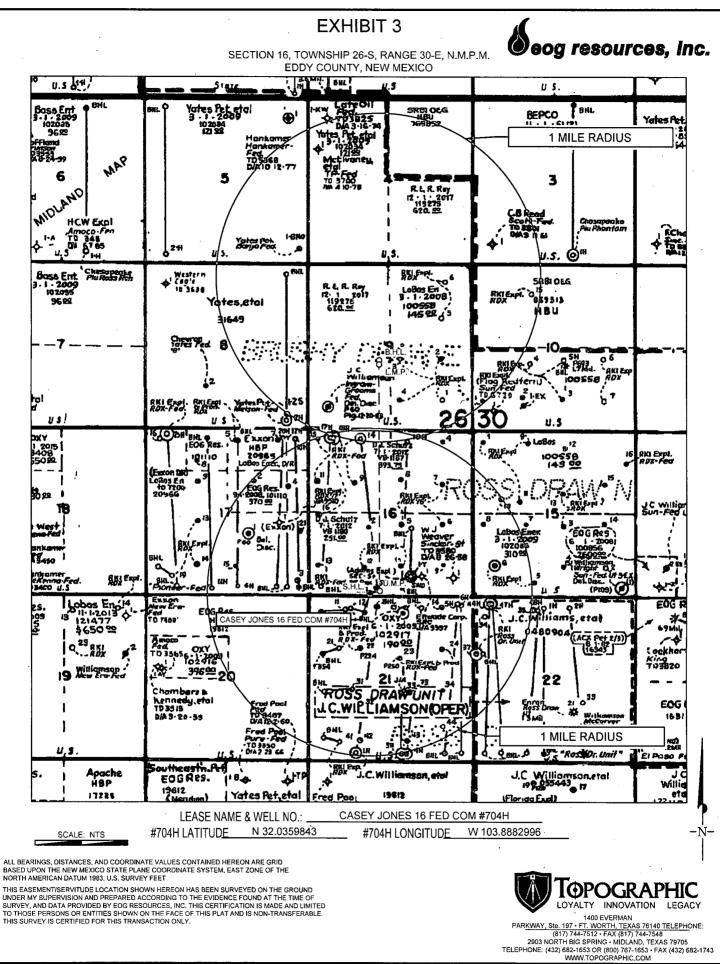
S:\SURVEY\EOG_MIDLAND\CASEY_JONES_16_FED_COMIFINAL_PRODUCTS\LO_CASEY_JONES_16_FED_COM_704H_REV2.DWG 8/7/2018 7:27:34 AM tstewart





LEASE NAME & WELL NO.: <u>CASEY JONES 16 FED COM #704H</u> #704H LATITUDE N 32.0359843 #704H LONGITUDE W 103.8882996

S:\SURVEY\EOG_MIDLAND\CASEY_JONES_16_FED_COM\FINAL_PRODUCTS\LO_CASEY_JONES_16_FED_COM_704H_REV2.DWG 8/7/2018 7:27:34 AM tstewart



SISURVEYEOG_MIDLANDICASEY_JONES_16_FED_COM/FINAL_PRODUCTS/LO_CASEY_JONES_16_FED_COM_704H_REV2.DWG 8/7/2018 7:27:35 AM tstewart