Form 3160-5 (August 2007)

UNITED STATES DEPARTMENT OF THE INTERIOR BUREAU OF LAND MANAGEMENT

14- HOBS OCD

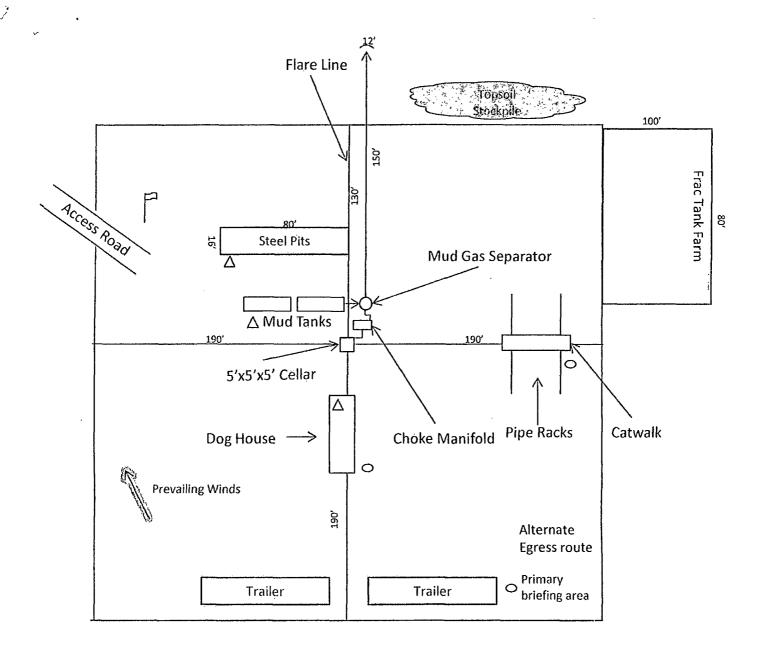
DEC 0 9 2013

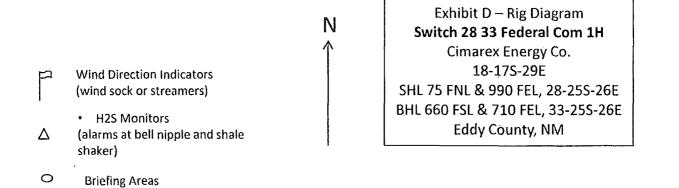
FORM APPROVED OMB NO. 1004-0135 Expires: July 31, 2010

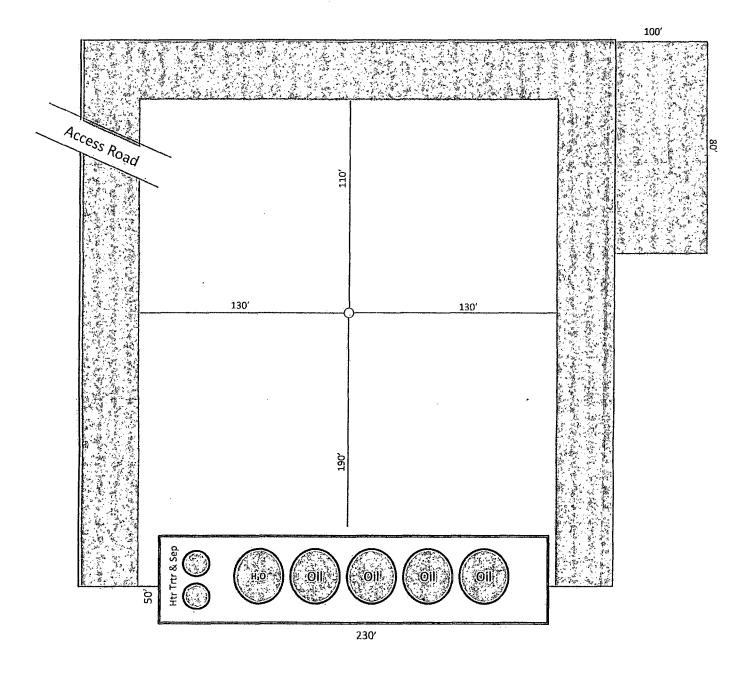
Lease	Sei	ial	No.	
NMN	M	121	160	

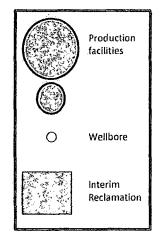
SUNDRY NOTICES AND REPORTS ON WELLS	NMNM92160
Do not use this form for proposals to drill or to re-enter an bandoned well. Use form 3160-3 (APD) for such proposals. RECEIVED	6. If Indian, Allottee or Tribe Name

SUBMIT IN TRIPLICATE - Other instructions on reverse side. 1. Type of Well).								
2. Name of Operator Contact: ARICKA EASTERLING 9. API Well No. 30-015-41635 3a. Address 202 S. CHEYENNE AVE, SUITE 1000 B. Phone No. (include area code) Ph: 918-560-7060 Ph: 9									
2. Name of Operator CIMAREX ENERGY COMPANY E-Mail: aeasterling@cimarex.com 9. API Well No. 30-015-41635 3a. Address 202 S. CHEYENNE AVE, SUITE 1000 Ph: 918-560-7060 10. Field and Pool, or Exploratory SAGE DRAW; WOLFCAMP, E TULSA, OK 74103 11. County or Parish, and State EDDY COUNTY, NM 12. CHECK APPROPRIATE BOX(ES) TO INDICATE NATURE OF NOTICE, REPORT, OR OTHER DATA TYPE OF SUBMISSION TYPE OF ACTION 28 Notice of Intent Acidize Deepen Production (Start/Resume) Water Shut-Ol Subsequent Report Casing Repair New Construction Recomplete Change to Origin PD Plug and Abandon Temporarily Abandon PD Plug Back Water Disposal 13. Describe Proposed or Completed Operation (clearly state all pertinent details, including estimated starting date of any proposed work and approximate duration thereof If the proposal is to deepen directionally or recomplete horizontally, give subsurface locations and measured and true vertical depths of all pertinent markers and zones Attach the Bond under which the work will be performed or provide the Bond No. on file with BLMMBIA. Required subsequent reports shall be filled within 30 days following completion of the involved operations. If the operations results in a multiple completion in a new interval, a form 3160-4 shall be filled only after all requirements, including reclamation, have been completed, and the operator has determined that the site is ready for final inspection.) Cimarex Energy Inc. respectfully requests approval to change the rig layout as indicated on the attached diagram.*									
202 S. CHEYENNE AVE, SUITE 1000 Ph: 918-560-7060 SAGE DRAW; WOLFCAMP, E TULSA, OK 74103 4. Location of Well (Footage, Sec., T., R., M., or Survey Description) Sec 28 T25S R26E 75FNL 990FEL 11. County or Parish, and State EDDY COUNTY, NM 12. CHECK APPROPRIATE BOX(ES) TO INDICATE NATURE OF NOTICE, REPORT, OR OTHER DATA TYPE OF SUBMISSION TYPE OF ACTION Acidize	•								
12. CHECK APPROPRIATE BOX(ES) TO INDICATE NATURE OF NOTICE, REPORT, OR OTHER DATA TYPE OF SUBMISSION TYPE OF ACTION Acidize									
12. CHECK APPROPRIATE BOX(ES) TO INDICATE NATURE OF NOTICE, REPORT, OR OTHER DATA TYPE OF SUBMISSION TYPE OF ACTION Acidize									
TYPE OF SUBMISSION Acidize Deepen Production (Start/Resume) Water Shut-Of Reclamation Well Integrity Change Plans Plug and Abandon Temporarily Abandon Change to Origin PD Charge Ploposed or Completed Operation (clearly state all pertinent details, including estimated starting date of any proposed work and approximate duration thereof If the proposal is to deepen directionally or recomplete horizonally, give subsurface locations and measured and true vertical depths of all pertinent markers and zones Attach the Bond under which the work will be performed or provide the Bond No. on file with BLMBIA. Required subsequent reports shall be filed within 30 days following completion of the involved operations. If the operation results in a multiple completion or recompleted. Final Abandonment Notices shall be filed once testing has been completed. Final Abandonment Notices shall be filed once testing has been completed. Final Abandonment Notices shall be filed only after all requirements, including reclamation, have been completed, and the operator has determined that the site is ready for final inspection.) Cimarex Energy Inc. respectfully requests approval to change the rig layout as indicated on the attached diagram.' Cimarex is proposing a 380' X 320' drilling pad in order to accommodate the rig requirements.									
Notice of Intent Acidize Deepen Production (Start/Resume) Water Shut-Oil Subsequent Report Casing Repair New Construction Recomplete Other Change to Origin Final Abandonment Notice Change Plans Plug and Abandon Temporarily Abandon Convert to Injection Plug Back Water Disposal									
Subsequent Report									
Subsequent Report Subsequent Report Casing Repair New Construction Recomplete Other Change to Origin PD	f								
Final Abandonment Notice Change Plans Plug and Abandon Temporarily Abandon Change to Origin Policy Cha									
Plug Back Water Disposal	. a.l. A								
13. Describe Proposed or Completed Operation (clearly state all pertinent details, including estimated starting date of any proposed work and approximate duration thereof If the proposal is to deepen directionally or recomplete horizontally, give subsurface locations and measured and true vertical depths of all pertinent markers and zones Attach the Bond under which the work will be performed or provide the Bond No. on file with BLM/BIA. Required subsequent reports shall be filed within 30 days following completion of the involved operations. If the operation results in a multiple completion or recompletion in a new interval, a Form 3160-4 shall be filed once testing has been completed. Final Abandonment Notices shall be filed only after all requirements, including reclamation, have been completed, and the operator has determined that the site is ready for final inspection.) Cimarex Energy Inc. respectfully requests approval to change the rig layout as indicated on the attached diagram.* Cimarex is proposing a 380' X 320' drilling pad in order to accommodate the rig requirements.	ai A								
If the proposal is to deepen directionally or recomplete horizontally, give subsurface locations and measured and true vertical depths of all pertinent markers and zones Attach the Bond under which the work will be performed or provide the Bond No. on file with BLM/BIA. Required subsequent reports shall be filed within 30 days following completion of the involved operations. If the operation results in a multiple completion or recompletion in a new interval, a Form 3160-4 shall be filed once testing has been completed. Final Abandomment Notices shall be filed only after all requirements, including reclamation, have been completed, and the operator has determined that the site is ready for final inspection.) Cimarex Energy Inc. respectfully requests approval to change the rig layout as indicated on the attached diagram.* Cimarex is proposing a 380' X 320' drilling pad in order to accommodate the rig requirements.									
	Attach the Bond under which the work will be performed or provide the Bond No. on file with BLM/BIA. Required subsequent reports shall be filed within 30 days following completion of the involved operations. If the operation results in a multiple completion or recompletion in a new interval, a Form 3160-4 shall be filed once testing has been completed. Final Abandonment Notices shall be filed only after all requirements, including reclamation, have been completed, and the operator has determined that the site is ready for final inspection.) Cimarex Energy Inc. respectfully requests approval to change the rig layout as indicated on the attached diagram.								
14. I hereby certify that the foregoing is true and correct. Electronic Submission #227264 verified by the BLM Well Information System For CIMAREX ENERGY COMPANY, sent to the Carlsbad Committed to AFMSS for processing by JOHNNY DICKERSON on 11/21/2013 ()									
Name (Printed/Typed) ARICKA EASTERLING Title REGULATORY ANALYST									
Signature (Electronic Submission) Date 11/19/2013									
THIS SPACE FOR FEDERAL OR STATE OFFICE USE									
Approved By Conditions of approval, if any, are attached. Approval of this notice does not warrant or certify that the applicant holds legal or equitable title to those rights in the subject lease which would entitle the applicant to conduct operations thereon. Title CARLSBAD FIELD OFFICE Office	2013								









N

Exhibit D-1
Production Facilities Layout Diagram
Switch 28 33 Federal Com 1H
Cimarex Energy Co.
18-17S-29E
SHL 75 FNL & 990 FEL, 28-25S-26E
BHL 660 FSL & 710 FEL, 33-25S-26E
Eddy County, NM