Form 3160-5 (August 2007)

UNITED STATES DEPARTMENT OF THE INTERIOR BUREAU OF LAND MANAGEMENT

OCD Artesia

FORM APPROVED OMB NO. 1004-0135 Expires: July 31, 2010

5. Lease Serial No. Multiple--See Attached

SUNDRY NOTICES AND REPORTS ON WELLS Do not use this form for proposals to drill or to re-enter an

abandoned wel	II. Use form 3160-3 (APD)	for such p	roposals.°		6. If Indian, Allottee of	or Tribe Name
SUBMIT IN TRI	erse side.		7. If Unit or CA/Agree MultipleSee A	ement, Name and/or No.		
Type of Well Gas Well	ner (8. Well Name and No. MultipleSee Atta	
Name of Operator OXY USA WTP LIMITED PTN	Contact: JF	NNIFER A	DUARTE		9. API Well No. MultipleSee At	ttached
3a. Address			(include area code)	· · · · · · · · · · · · · · · · · · ·	10. Field and Pool, or	
		h: 713-51		,	RED LAKE	Exploratory :
MIDLAND, TX 79710-0250 4. Location of Well (Footage, Sec., T	R M or Survey Description				11. County or Parish,	and State
	i. R., M., Or Survey Description		•		Ī	. •
MultipleSee Attached					EDDY COUNTY	r, NW
12. CHECK APPI	ROPRIATE BOX(ES) TO E	NDICATE	NATURE OF I	NOTICE, R	EPORT, OR OTHE	R DATA
TYPE OF SUBMISSION			TYPE OI	F ACTION		
Notice of Intent	☐ Acidize	□ Deep	en	☐ Product	ion (Start/Resume)	■ Water Shut-Off
_	☐ Alter Casing	☐ Frac	ure Treat	□ Reclam	ation	■ Well Integrity
☐ Subsequent Report	□ Casing Repair	□ New	Construction	□ Recomp	olete	⊠ Other
☐ Final Abandonment Notice	☐ Change Plans	Plug	and Abandon	□ Tempor	rarily Abandon	
	Convert to Injection	Plug	Back	■ Water I	Disposal	
A map is enclosed showing the The BLM?s interest in these learne of 12.5%. Oil & Gas metering: Oil, gas and water volumes from the testing equipment recent individual well test of oil least once per month for a minfrom the Yeso Viking Federal	eases is the same. Leases Normeach well producing to the eter at the proposed facility strength of the production will be allocated it, gas and water. Well tests nimum of 24 hours each well	nis battery v so that one ed on a daily for each w ll. The oil a	527A and NMNI will be determine well is always p y basis based o ell will be condu nd gas hydroca	ed by using a producing in the most ucted at rbon producing	ave a royalty	NMOCD OF PORT OF THE CONTROL OF THE
14. Thereby certify that the foregoing is	s true and correct. Electronic Submission #226 For OXY USA WTP nmitted to AFMSS for process	LIMITED PT	NRSHIP, sent to	the Carlsba	d ´	
	R A DUARTE	<u> </u>		ATORY SP	•	
			1			
Signature (Electronic S	Submission)		Date 12/09/2	013		
	THIS SPACE FOR	FEDERA	L OR STATE	OFFICE U	SE	
Approved By EDWARD FERNAN	DEZ P		TitlePETROLE	UM ENGIN	EER	Date 12/24/2013
Conditions of approval, if any, are attache certify that the applicant holds legal or equal which would entitle the applicant to condu	uitable title to those rights in the su	ot warrant or object lease	Office Carlsba	d ·		
Title 18 U.S.C. Section 1001 and Title 43 States any false, fictitious or fraudulent	U.S.C. Section 1212, make it a cri statements or representations as to	me for any pe any matter wi	rson knowingly and thin its jurisdiction.	l willfully to m	ake to any department or	agency of the United

Additional data for EC transaction #228964 that would not fit on the form

5. Lease Serial No., continued

NMNM025527 NMNM025527A

Wells/Facilities, continued

	•		i i	
Agreement NMNM025527A NMNM025527 NMNM025527	Lease NMNM025527A NMNM025527 NMNM025527	Well/Fac Name, Number YESO VIKING FEDERAL 3 YESO VIKING FEDERAL 4 YESO VIKING FEDERAL 12	API Number 30-015-41340-00-S1 30-015-41341-00-S1 30-015-41872-00-X1	Location Sec 23 T17S R27E SESW 2240FSL 1680FWL Sec 23 T17S R27E NWSE 2210FSL 2180FEL Sec 23 T17S R27E NWSE 1720FSL 1650FEL 32.817045 N Lat. 104.245681 W Lon
NMNM025527	· NMNM025527	YESO VIKING FEDERAL 13	30-015-41873-00-X1	Sec 23 T17S R27E NESE 2480FSL 0451FEL 32.819098 N Lat, 104.241776 W Lon
NMNM025527	NMNM025527	YESO VIKING FEDERAL 16	30-015-41874-00-X1	Sec 23 T17S R27E SWSE 1017FSL 2040FEL 32.815124 N Lat, 104.246954 W Lon
NMNM025527	NMNM025527	YESO VIKING FEDERAL 17	30-015-41875-00-X1	Sec 23 T17S R27E SESE 1202FSL 0903FEL
NMNM025527	NMNM025527	YESO VIKING FEDERAL 22		32.815600 N Lat, 104.243251 W Lon Sec 23 T17S R27E NWSE 1670FSL 2130FEL
NMNM025527	NMNM025527	YESO VIKING FEDERAL 23		32.816923 N Lat, 104.247244 W Lon Sec 23 T17S R27E NWSE 2210F5L 1680FEL
NMNM025527	NMNM025527	YESO VIKING FEDERAL 24		32.818393 N Lat, 104.245777 W Lon Sec 23 T17S R27E NESE 2409FSL 0876FEL
NMNM025527	NMNM025527	YESO VIKING FEDERAL 25		32.818915 N Lat, 104.243161 W Lon Sec 23 T17S R27E NESE 1670FSL 710FEL 32.816879 N Lat, 104.242622 W Lon
NMNM025527	NMNM025527	YESO VIKING FEDERAL 30		Sec 23 T17S R27E SWSE 25FSL 2327FEL 32.812409 N Lat, 104.247891 W Lon
NMNM025527	NMNM025527	YESO VIKING FEDERAL 31		Sec 23 T17S R27E SWSE 978FSL 1920FEL 32.815014 N Lat, 104.246562 W Lon
NMNM025527 NMNM025527 NMNM025527 NMNM025527A	NMNM025527 NMNM025527 NMNM025527 NMNM025527A	YESO VIKING FEDERAL 5 YESO VIKING FEDERAL 8 YESO VIKING FEDERAL 9 YESO VIKING FEDERAL 10	30-015-41260-00-X1 30-015-41468-00-X1 30-015-41261-00-X1 30-015-41870-00-X1	Sec 23 T17S R27E NESE 1670FSL 0860FEL Sec 23 T17S R27E SWSE 1045FSL 2160FEL Sec 23 T17S R27E SESE 1150FSL 1150FEL Sec 23 T17S R27E NWSW 1755FSL 0900FWL
NMNM025527A	NMNM025527A	YESO VIKING FEDERAL 11	30-015-41871-00-X1	32.817228 N Lat, 104.254536 W Lon Sec 23 T17S R27E NESW 1435FSL 2261FWL
NMNM025527A	NMNM025527A	YESO VIKING FEDERAL 14		32.816303 N Lat, 104.250112 W Lon Sec 23 T17S R27E SWSW 0360FSL 0770FWL
NMNM025527A	NMNM025527A	YESO VIKING FEDERAL 15		32.813398 N Lat, 104.254982 W Lon Sec 23 T17S R27E SWSW 0714FSL 1277FWL
NMNM025527A	NMNM025527A	YESO VIKING FEDERAL 18	30-015-41876-00-X1	32.814355 N Lat, 104.253326 W Lon Sec 23 T17S R27E NWSW 2080FSL 0360FWL
NMNM025527A	NMNM025527A	YESO VIKING FEDERAL 19	30-015-41854-00-X1	32.818138 N Lat, 104.256278 W Lon Sec 23 T17S R27E NWSW 2555FSL 0890FWL 32.818454 N Lat. 104.254374 W Lon
NMNM025527A NMNM025527A	NMNM025527A NMNM025527A	YESO VIKING FEDERAL 2 YESO VIKING FEDERAL 20	30-015-41339-00-X1	Sec 23 T17S R27E NWSW 2230FSL 360FWL Sec 23 T17S R27E NESW 1670FSL 1680FWL 32.816969 N Lat, 104.251999 W Lon
NMNM025527A	NMNM025527A	YESO VIKING FEDERAL 21		Sec 23 T17S R27E NESW 2200FSL 2240FWL 32.818408 N Lat, 104.250167 W Lon
NMNM025527A	NMNM025527A	YESO VIKING FEDERAL 26	30-015-41853-00-X1	Sec 23 T17S R27E SWSW 240FSL 210FWL 32.813087 N Lat, 104.256806 W Lon
NMNM025527A	NMNM025527A	YESO VIKING FEDERAL 27		Sec 23 T17S R27E SWSW 850FSL 860FWL 32.814742 N Lat, 104.254681 W Lon
NMNM025527A	NMNM025527A	YESO VIKING FEDERAL 28		Sec 23 T17S R27E SESW 380FSL 1640FWL 32.813426 N Lat, 104.252151 W Lon
NMNM025527A	NMNM025527A	YESO VIKING FEDERAL 29	30-015-41852-00-X1	Sec 23 T17S R27E SESW 432FSL 2100FWL 32.813554 N Lat, 104.250654 W Lon
NMNM025527A NMNM025527A	NMNM025527A NMNM025527A	YESO VIKING FEDERAL 6 YESO VIKING FEDERAL 7	30-015-41342-00-X1 30-015-41425-00-X1	Sec 23 T17S R27E SWSW 0950FSL 0330FWL Sec 23 T17S R27E SESW 0380FSL 2240FWL

32. Additional remarks, continued

using the well test method.

A central tank battery will be located at the Yeso Viking Federal #3 in Section 23, T17S, R27E on Federal Lease NMNM-025527A in Eddy County, New Mexico. A common gas sales meter 713301-00 associated with DCP is located in Section 23, T17S, R27E approximately 1500 feet south of the Yeso Viking Federal #3. These meters will be calibrated on a regular basis per API, NMOCD and BLM specifications. The BLM and OCD will be notified of any future changes in the facility. Produced water will be trucked from location initially, and potentially sent to the Yeso SWD in Section 21, T17S, R28E in Eddy County, New Mexico, approximately 5 miles from the Yeso Viking Federal #3 CTB.

Process and Flow Descriptions:

Please see attached diagram for the Yeso Viking Federal #3 CTB. The flow of produced fluids is shown in detail along with a description of each vessel.

The commingling of production is in the interest of conservation and waste and will result in the most effective economic means of producing the reserves in place from the affected wells and will not result in reduced royalty or improper measurement of production. The proposed commingling will reduce operating expenses as well as reduce the surface facility footprint and overall emissions.

OXY USA WTP LP understands the requested approval will not constitute the granting of any

32. Additional remarks, continued

right-of-way or construction rights not granted by the lease instrument. These applications will be submitted separately for approval per NMOCD and BLM regulations.

The working interest, royalty interest and overriding royalty interest owners have been notified of this proposal by certified mail (see attached).

Revisions to Operator-Submitted EC Data for Sundry Notice #228964

Operator Submitted

Sundry Type:

OTHER

Lease:

NMNM025527

Agreement: Operator:

OXY USA WTP LP PO BOX 4294 HOUSTON, TX 77210

Ph: 713-513-6640

Admin Contact:

JENNIFER A DUARTE

REGULATORY SPECIALIST E-Mail: jennifer_duarte@oxy.com Cell: 832-740-3716

Ph: 713-513-6640

Tech Contact:

JENNIFER A DUARTE REGULATORY SPECIALIST

E-Mail: jennifer_duarte@oxy.com Cell: 832-740-3716

Ph: 713-513-6640

Location:

State: County:

EDDY

Field/Pool:

RED TANK GLORIETA YESO NE

Well/Facility:

MULTIPLE MULTIPLE

Sec 23 T17S R23E

BLM Revised (AFMSS)

OTHER

NMNM025527

NMNM025527A

OXY USA WTP LIMITED PTNRSHIP

MIDLAND, TX 79710-0250

Ph: 915.685.5717

JENNIFER A DUARTE REGULATORY SPECIALIST E-Mail: jennifer_duarte@oxy.com Cell: 832-740-3716

Ph: 713-513-6640

JENNIFER A DUARTE REGULATORY SPECIALIST E-Mail: jennifer_duarte@oxy.com Cell: 832-740-3716

Ph: 713-513-6640

NM EDDY

RED LAKE

YESO VIKING FEDERAL 3 Sec 23 T17S R27E SESW 2240FSL 1680FWL

YESO VIKING FEDERAL 4

Sec 23 T17S R27E NWSE 2210FSL 2180FEL YESO VIKING FEDERAL 12

Sec 23 T17S R27E NWSE 1720FSL 1650FEL

Sec 23 T17S R27E NWSE 1720FSL 1650FEL 32.817045 N Lat, 104.245681 W Lon YESO VIKING FEDERAL 13 Sec 23 T17S R27E NESE 2480FSL 0451FEL 32.819098 N Lat, 104.241776 W Lon YESO VIKING FEDERAL 16 Sec 23 T17S R27E SWSE 1017FSL 2040FEL 32.815124 N Lat, 104.246954 W Lon YESO VIKING FEDERAL 17 Sec 23 T17S R27E SESE 1202FSL 0903FEL 32.815600 N Lat, 104.243251 W Lon YESO VIKING FEDERAL 22 Sec 23 T17S R27E NWSE 1670FSL 2130FEL 32.816923 N Lat, 104.247244 W Lon

Sec 23 117S R27E NWSE 1670FSL 2130FEL 32.816923 N Lat, 104.247244 W Lon YESO VIKING FEDERAL 23
Sec 23 T17S R27E NWSE 2210FSL 1680FEL 32.818393 N Lat, 104.245777 W Lon YESO VIKING FEDERAL 24
Sec 23 T17S R27E NESE 2409FSL 0876FEL 32.818915 N Lat, 104.243161 W Lon YESO VIKING FEDERAL 25
Sec 23 T17S R27F NESE 1670FSL 710FFL

YESO VIKING FEDERAL 25 Sec 23 T17S R27E NESE 1670FSL 710FEL 32.816879 N Lat, 104.242622 W Lon YESO VIKING FEDERAL 30 Sec 23 T17S R27E SWSE 25FSL 2327FEL 32.812409 N Lat, 104.247891 W Lon YESO VIKING FEDERAL 31 Sec 23 T17S R27E SWSE 978FSL 1920FEL 32.815014 N Lat, 104.246562 W Lon YESO VIKING FEDERAL 5 Sec 23 T17S R27E NESE 1670FSL 0860FEL YESO VIKING FEDERAL 8 Sec 23 T17S R27E SWSE 1045FSL 2160FEL YESO VIKING FEDERAL 9

YESO VIKING FEDERAL 9 Sec 23 T17S R27E SESE 1150FSL 1150FEL

YESO VIKING FEDERAL 10

Sec 23 T17S R27E NWSW 1755FSL 0900FWL

32.817228 N Lat, 104.254536 W Lon YESO VIKING FEDERAL 11

Sec 23 T17S R27E NESW 1435FSL 2261FWL 32.816303 N Lat, 104.250112 W Lon YESO VIKING FEDERAL 14

Sec 23 T17S R27E SWSW 0360FSL 0770FWL 32.813398 N Lat, 104.254982 W Lon YESO VIKING FEDERAL 15
Sec 23 T17S R27E SWSW 0714FSL 1277FWL 32.814355 N Lat, 104.253326 W Lon YESO VIKING FEDERAL 18
Sec 23 T17S R27E NWSW 2080FSL 0360FWL 32.818138 N Lat, 104.256278 W Lon YESO VIKING FEDERAL 19
Sec 23 T17S R27E NWSW 2555FSL 0890FWL 32.818438 N Lat, 104.254374 W Lon YESO VIKING FEDERAL 19
Sec 23 T17S R27E NWSW 2230FSL 360FWL 32.818454 N Lat, 104.254374 W Lon YESO VIKING FEDERAL 2
Sec 23 T17S R27E NESW 1670FSL 1680FWL 32.816969 N Lat, 104.251999 W Lon YESO VIKING FEDERAL 21
Sec 23 T17S R27E NESW 2200FSL 2240FWL 32.816969 N Lat, 104.251999 W Lon YESO VIKING FEDERAL 21
Sec 23 T17S R27E SESW 240FSL 210FWL 32.813087 N Lat, 104.256806 W Lon YESO VIKING FEDERAL 27
Sec 23 T17S R27E SWSW 850FSL 860FWL 32.813087 N Lat, 104.256801 W Lon YESO VIKING FEDERAL 27
Sec 23 T17S R27E SWSW 850FSL 860FWL 32.814742 N Lat, 104.256811 W Lon YESO VIKING FEDERAL 28
Sec 23 T17S R27E SESW 380FSL 1640FWL 32.813426 N Lat, 104.252151 W Lon YESO VIKING FEDERAL 29
Sec 23 T17S R27E SESW 432FSL 2100FWL 32.813554 N Lat, 104.250654 W Lon YESO VIKING FEDERAL 6
Sec 23 T17S R27E SESW 0950FSL 0330FWL YESO VIKING FEDERAL 6
Sec 23 T17S R27E SESW 0380FSL 2240FWL

Bureau of Land Management Conditions of Approval December 24, 2013

Oxy USA, Inc. Yeso Viking Federal Central Tank Battery Yeso Viking Wells 2 thru 32

Commingle on and off lease Sales and Storage for NM025527A and (NM025527 (off lease measurement, sales and storage)) Per attached list of wells

- 1. This approval is subject to like approval by the New Mexico Oil Conservation Division.
- 2. This agency shall be notified of any spill or discharge as required by NTL-3A.
- 3. This agency reserves the right to modify or rescind approval whenever it determines continued use of the approved method may adversely affect the surface or subsurface environments. Also this office reserves the right to modify or rescind approval if it is determined that Instruction Memorandum (IM) No. 2013-152 dated July 3, 2013 and the Pecos District Instruction Memorandum No. NMPO-2013-02 is not being fully adhered.
- 4. This approval does not constitute right-of-way approval for any off-lease activities. Within 30 days, an application for right-of-way approval must be submitted to the Realty Section if not already done.
- 5. Approval for combining production from various sources is a privilege which is granted to lessees for the purpose of aiding conservation and extending the economic life of leases. Applicants should be cognizant that failure to operate in accordance with the provisions outlined in the Authorized Officer's conditions of approval and/or subsequent stipulations or modifications will subject such approval to revocation.
- 6. Approval for off lease measurement, sales and storage production facility is a privilege which is granted to operator for the purpose of allowing production sales on a particular lease and/or for the purpose of aiding conservation and extending the economic life of leases. Applicant should be cognizant that failure to operate in accordance with the provisions outlined in the Authorized Officer's conditions of approval and/or subsequent stipulations or modifications will subject such approval to revocation.
- 7. All above ground structures on the lease shall be painted Shale Green (5Y 4/2), or as per approved APD stipulations. This is to be done within 90 days, if you have not already done so.
- 8. Gas measurement for allocation must be measured as per Onshore Order #5 for sales meters.

Yeso Viking Federal Central Tank Battery Yeso Viking Wells 2 thru 32

- 9. All gas and oil subject to royalty shall be measured as per federal regulations and shall be reported to ONRR as required. All gas which is vented, flared or used on lease shall be reported as per NTL-4A to ONRR. All gas which is vented or flared shall be subject to royalty, unless prior approval was given by the authorized officer.
- 10. This agency shall be notified of any change in sales method or location of sales point.
- 11. Additional wells and/or leases require additional commingling approvals.

The public's interest in all these leases/CAs has been found to be identical at 12.5%. Therefore, this commingle is being approved. This does not mean that the allocation of production to each lease/CAs will be 100% accurate each month. By approving this request it will only guarantee that the public's interest will not be compromised.

EGF 122413

APPLICATION FOR CENTRAL TANK BATTERY, LEASE COMMINGLE, OFF LEASE MEASUREMENT, SALES & STORAGE

Proposal for Yeso Viking Federal CTB:

OXY USA WTP LP is requesting approval for Central Tank Battery, Lease Commingle, Off Lease Measurement, Sales, & Storage from the following wells:

adamal Lagge NIMANIM ORES 77 A Powelty

Federal Lease NMNM-025527-A Royalty - 12.5% Pool 96836; Red Lake; Glorieta-Yeso, NE

Well Name	API#	BOPD	Oil Gravity	Mcfpd	BTU
Yeso Viking Federal # 2	30-015-41339	32	39	50	1243
Yeso Viking Federal # 3 🗶	30-015-41340	32	39	50	1243
Yeso Viking Federal # 6	30-015-41342	32	39	50	1243
Yeso Viking Federal #7	30-015-41425	32	39	50	1243
Yeso Viking Federal # 10	Pending	32	39	50	1243
Yeso Viking Federal # 1.1	Pending	32	39	50	1243
Yeso Viking Federal # 14	Pending	32	39	50	1243
Yeso Viking Federal # 15	Pending	32	39	50	1243
Yeso Viking Federal # 18	Pending	32	39	50	1243
Yeso Viking Federal # 19	Pending	32	39	50	1243
Yeso Viking Federal # 20	Pending	32	39	50	1243
Yeso Viking Federal # 21	Pending	32	39	50	1243
Yeso Viking Federal # 26	Pending	32	39	50	1243
Yeso Viking Federal # 27	Pending	32	39	50	1243
Yeso Viking Federal # 28	Pending	32	39	50	1243
Yeso Viking Federal # 29	Pending	32	39	50	1243

7 OFF Lease

Federal Lease NMNM-025527 Royalty - 12.5% Pool 96836; Red Lake; Glorieta-Yeso, NE

Well Name	API#	BOPD	Oil Gravity	Mcfpd	BTU
Yeso Viking Federal # 4	30-015-41341	32	39	50	1243
Yeso Viking Federal # 5	30-015-41260	32	39	50	1243
Yeso Viking Federal # 8	30-015-41468	32	39	50	1243
Yeso Viking Federal # 9	30-015-41261	32	39	50	1243
Yeso Viking Federal # 12	Pending	32	39	50	1243
Yeso Viking Federal # 13	Pending	32	39	50	1243
Yeso Viking Federal # 16	Pending	32	39	50	1243
Yeso Viking Federal # 17	Pending	32	39	50	1243
Yeso Viking Federal # 22	Pending	32	39	50	1243
Yeso Viking Federal # 23	Pending	32	39	50	1243
Yeso Viking Federal # 24	Pending	32	39	50	1243
Yeso Viking Federal # 25	Pending	32	39	50	1243
Yeso Viking Federal # 30	Pending	32	39	50	1243
Yeso Viking Federal # 31	Pending	32	39	50	1243
Yeso Viking Federal # 32	Pending	32	39	50	1243

A map is enclosed showing the Federal leases and well locations in Section 23, T17S, R27E.

The BLM's interest in these leases is the same. Leases NMNM-025527A and NMNM-025527 have a royalty rate of 12.5%.

Oil & Gas metering:

Oil, gas and water volumes from each well producing to this battery will be determined by using a test separator and test gas meter at the proposed facility so that one well is always producing through the testing equipment. Production will be allocated on a daily basis based on the most recent individual well test of oil, gas and water. Well tests for each well will be conducted at least once per month for a minimum of 24 hours each well. The oil and gas hydrocarbon production from the Yeso Viking Federal wells listed above will be commingled, measured and sold off lease using the well test method.

APPLICATION FOR CENTRAL TANK BATTERY, LEASE COMMINGLE, OFF LEASE MEASUREMENT, SALES & STORAGE

Proposal for Yeso Viking Federal CTB:

OXY USA WTP LP is requesting approval for Central Tank Battery, Lease Commingle, Off Lease Measurement, Sales, & Storage from the following wells:

Federal Lease NMNM-025527-A Royalty - 12.5% Pool 96836; Red Lake; Glorieta-Yeso, NE

Well Name	API#	BOPD	Oil Gravity	Mcfpd	BTU
Yeso Viking Federal # 2	30-015-41339	32	39	50	1243
Yeso Viking Federal # 3	30-015-41340	32	39	50	1243
Yeso Viking Federal # 6	30-015-41342	32	39	50	1243
Yeso Viking Federal # 7	30-015-41425	32	39	50	1243
Yeso Viking Federal # 10	Pending	32	39	50	1243
Yeso Viking Federal # 11	Pending	32	39	50	1243
Yeso Viking Federal # 14	Pending	32	39	50	1243
Yeso Viking Federal # 15	Pending	32	39	50	1243
Yeso Viking Federal # 18	Pending	32	39	50	1243
Yeso Viking Federal # 19	Pending	32	39	50	1243
Yeso Viking Federal # 20	Pending	32	39	50	1243
Yeso Viking Federal # 21	Pending	32	39	50	1243
Yeso Viking Federal # 26	Pending	32	39	50	1243
Yeso Viking Federal # 27	Pending	32	39	50	1243
Yeso Viking Federal # 28	Pending	32	39	50	1243
Yeso Viking Federal # 29	Pending	32	39	50	1243

Federal Lease NMNM-025527 Royalty - 12.5% Pool 96836; Red Lake; Glorieta-Yeso, NE

Well Name	API#	BOPD	Oil Gravity	Mcfpd	BTU
Yeso Viking Federal # 4	30-015-41341	32	39	50	1243
Yeso Viking Federal # 5	30-015-41260	32	39	50	1243
Yeso Viking Federal # 8	30-015-41468	32	39	50	1243
Yeso Viking Federal # 9	30-015-41261	32	39	50	1243
Yeso Viking Federal # 12	Pending	32	39	50	1243
Yeso Viking Federal # 13	Pending	32	39	50	1243
Yeso Viking Federal # 16	Pending	32	39	50	1243
Yeso Viking Federal # 17	Pending	32	39	50	1243
Yeso Viking Federal # 22	Pending	32	39	50	1243
Yeso Viking Federal # 23	Pending	32	39	50	1243
Yeso Viking Federal # 24	Pending	32	39	50	1243
Yeso Viking Federal # 25	Pending	32	39	50	1243
Yeso Viking Federal # 30	Pending	32	39	50	1243
Yeso Viking Federal # 31	Pending	32	39	50	1243
Yeso Viking Federal # 32	Pending	32	39	50	1243

A map is enclosed showing the Federal leases and well locations in Section 23, T17S, R27E.

The BLM's interest in these leases is the same. Leases NMNM-025527A and NMNM-025527 have a royalty rate of 12.5%.

Oil & Gas metering:

Oil, gas and water volumes from each well producing to this battery will be determined by using a test separator and test gas meter at the proposed facility so that one well is always producing through the testing equipment. Production will be allocated on a daily basis based on the most recent individual well test of oil, gas and water. Well tests for each well will be conducted at least once per month for a minimum of 24 hours each well. The oil and gas hydrocarbon production from the Yeso Viking Federal wells listed above will be commingled, measured and sold off lease using the well test method.

A central tank battery will be located at the Yeso Viking Federal #3 in Section 23, T17S, R27E on Federal Lease NMNM-025527A in Eddy County, New Mexico. A common gas sales meter 713301-00 associated with DCP is located in Section 23, T17S, R27E approximately 1500 feet south of the Yeso Viking Federal #3. These meters will be calibrated on a regular basis per API, NMOCD and BLM specifications. The BLM and OCD will be notified of any future changes in the facility. Produced water will be trucked from location initially, and potentially sent to the Yeso SWD in Section 21, T17S, R28E in Eddy County, New Mexico, approximately 5 miles from the Yeso Viking Federal #3 CTB.

Process and Flow Descriptions:

Please see attached diagram for the Yeso Viking Federal #3 CTB. The flow of produced fluids is shown in detail along with a description of each vessel.

The commingling of production is in the interest of conservation and waste and will result in the most effective economic means of producing the reserves in place from the affected wells and will not result in reduced royalty or improper measurement of production. The proposed commingling will reduce operating expenses as well as reduce the surface facility footprint and overall emissions.

OXY USA WTP LP understands the requested approval will not constitute the granting of any right-of-way or construction rights not granted by the lease instrument. These applications will be submitted separately for approval per NMOCD and BLM regulations.

The working interest, royalty interest and overriding royalty interest owners have been notified of this proposal by certified mail (see attached).

Signed: I NOW TO

Title: Regulatory Specialist

Date: 12-09-2013

District I
1625 N. French Drive, Hobbs, NM 88240
District II
811 S. First St., Artesia, NM 88210
District III
1000 Rio Brazos Road, Aztec, NM 87410
District IV
1220 S. St Francis Dr., Santa Fe, NM
87505


State of New Mexico Energy, Minerals and Natural Resources Department

Form C-107-B Revised August 1, 2011

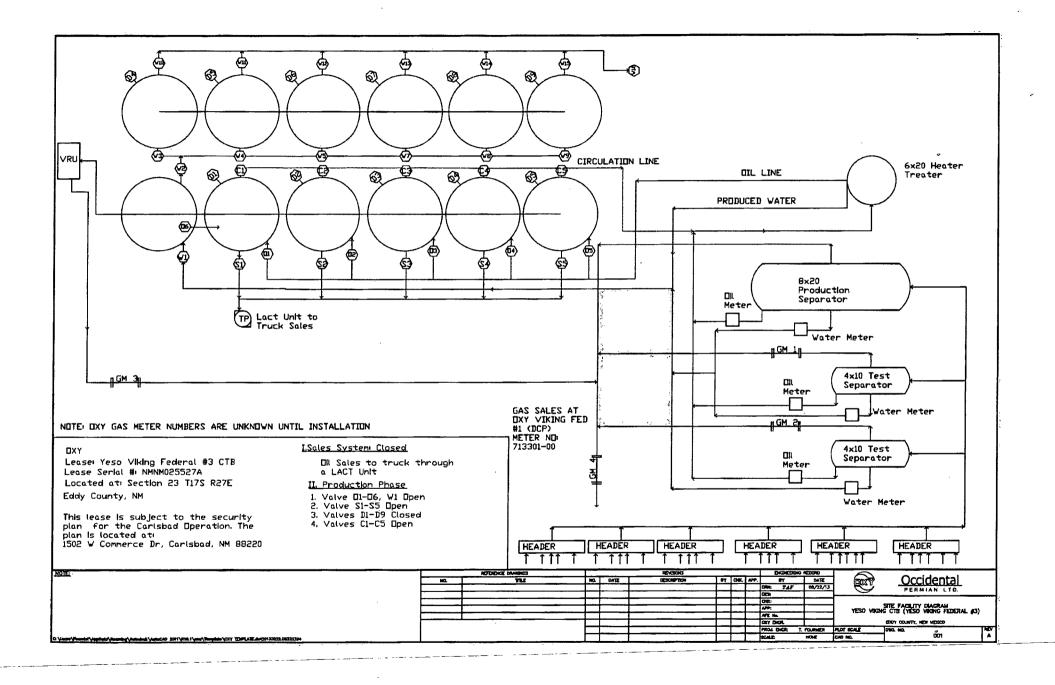
OIL CONSERVATION DIVISION

1220 S. St Francis Drive Santa Fe, New Mexico 87505 Submit the original application to the Santa Fe office with one copy to the appropriate District Office.


APPLICATION	OR SURFACE	COMMINGLING	(DIVERSE.	OWNERSHIP)	<u></u>
***************************************	A WTP LP				
	IWAY PLAZA, SUIT	E 110; HOUSTON, TX	77046		
APPLICATION TYPE:			••		•
Pool Commingling Lease Comminglin	g Pool and Lease Co	mmingling Off-Lease	Storage and Measur	ement (Only if not Surface	Commingled)
	State 🛛 Fede		•		
Is this an Amendment to existing Order	? □Yes ⊠No If	"Yes", please include t	he appropriate C	order No	
Have the Bureau of Land Management	(BLM) and State Land	office (SLO) been not	ified in writing o	of the proposed commi	ingling
2,100		OL COMMINGLING ts with the following in			
(1) Pool Names and Codes	Gravities / BTU of Non-Commingled Production	Calculated Gravities / BTU of Commingled Production		Calculated Value of Commingled Production	Volumes
		_		,	
				<u>.</u>	
(2) Are any wells producing at top allowa					
(4) Measurement type: Metering (5) Will commingling decrease the value	of production? Yes	□No If "yes", descri		ing should be approved	
		SE COMMINGLING ts with the following in			
(1) Pool Name and Code. (2) Is all production from same source of (3) Has all interest owners been notified by (4) Measurement type: Metering	certified mail of the pro		⊠Yes □N	No	
	(C) POOL and	LEASE COMMIN	IGLING		
:		ts with the following i			
(1) Complete Sections A and E.					
C. C	D) OFF LEVEL CO	TORAGE and MEA	CHIDENTENE		
(•	ECT WITH THE FOLLOWING			
(1) Is all production from same source of	The second secon				
(2) Include proof of notice to all interest					
	DDIMA	~ The same of the			<u> </u>
(E) A		ORMATION (for all ts with the following i		ypes)	
(1) A schematic diagram of facility, inclu		to with the following i	mormation		- A
(2) A plat with lease boundaries showing		tions. Include lease numb	ers if Federal or S	tate lands are involved.	
(3) Lease Names, Lease and Well Numb					
I hereby certify that the information above. SIGNATURE: SIGNATURE:	1	ne best of my knowledge a		DATE:_12/0	9/2013
TYPE OR PRINT NAMEJENNIFER I	DUARTE TELEPH	IONE NO.:713-513-664	0_ E-MAIL AD	DRESS:_jennifer_duarte	@oxy.com



SW/4 Sec 23 T17S-R23E USA NM-025527-A 1/1/1940 6-3019243 SE/4 Sec 23 T17S-R23E USA NM-025527 1/1/1940 6-3019244



Yeso Viking Flowline Routing:



DEPARTMENT OF THE INTERIOR BUREAU OF LAND MANAGEMENT CASE RECORDATION

Run Time: 01:37 PM

Page 1 of 4

Run Date:

06/17/2013

(MASS) Serial Register Page

01 02-25-1920;041STAT0437;30USC226

Case Type 311111: O&G LSE NONCOMP PUB LAND Commodity 459: OIL & GAS L

Case Disposition: AUTHORIZED

Total Acres

Serial Number

1,400.000 NMNM=0.025527A9

Serial Number: NMNM-- 0 025527A

Name & Address			Int Rel	% Interest
ABO PETRO CORP	105 S 4TH ST	ARTESIA NM 88210	OPERATING RIGHTS	0.0000000
ALAMO RESOURCES II LLC	820 GESSNER SUTE 1650	HOUSTON TX 77024	OPERATING RIGHTS	0.000000
ALI ERAM	PO BOX 81052	MIDLAND TX 79708	OPERATING RIGHTS	0.0000000
ALPINE RESOURCES LLC	1776 LINCOLN #1020	DENVER CO 802031027	OPERATING RIGHTS	0,0000000
APACHE CORP	2000 POST OAK BLVD STE 100	HOUSTON TX 770564400	OPERATING RIGHTS	0.0000000
BARR RICHARD K	500 W TEXAS #1220	MIDLAND TX 79710	OPERATING RIGHTS	0.0000000
COG OPERATING LLC			OPERATING RIGHTS	0.0000000
COREY FRED C	2602 TERRACE AVE	MIDLAND TX 79705	OPERATING RIGHTS	0.0000000
ETKIND OIL LLP	3420D JUAN TABO NE	ALBUQUERQUE NM 87111	OPERATING RIGHTS	0,0000000
HANSON ENERGY CO	PO BOX 9	GLENCOE NM 883240009	OPERATING RIGHTS	0.0000000
LIME ROCK RESOURCES A LP	1111 BAGBY ST #4600	HOUSTON TX 77002	OPERATING RIGHTS	0.0000000
MCCOMBS ENERGY LTD	5599 SAN FELIPE ST # 1220	HOUSTON TX 770562724	OPERATING RIGHTS	0,0000000
MONTGOMERY WILLIAM S JR	4210 LORRAINE	DALLAS TX 75205	OPERATING RIGHTS	0.0000000
MORGAN CHARLES M	5321 SHADY BEND CT	MIDLAND TX 79707	OPERATING RIGHTS	0.0000000
MORGAN CHARLES M	210 S 8TH ST	ARTESIA NM 88210	OPERATING RIGHTS	0.0000000
MYCO INDUSTRIES INC NEARBURG EXPL CO LLC	105 S 4TH ST	ARTESIA NM 88210	OPERATING RIGHTS	0.0000000
OCCIDENTAL PERMIAN LP	3300 N A ST #120	MIDLAND TX 79705	OPERATING RIGHTS	0.0000000
OVERTON ENE INVESTMENTS VI	5 E GREENWAY PLAZA #110	HOUSTON TX 770460521	LESSEE	100,0000000
LLC	4265 SAN FELIPE ST STE 1040	HOUSTON TX 770272929	OPERATING RIGHTS	0,0000000
OXY USA WTP LP	PO BOX 50250	MIDLAND TX 79710	OPERATING RIGHTS	0.0000000
POOL JOHN D	PO BOX 5441	MIDLAND TX 79704	OPERATING RIGHTS	0.0000000
RAMSEY WILLIAM SCOTT	PO BOX 51181	MIDLAND TX 79710	OPERATING RIGHTS	0,0000000
RKC INC	1527 HILLSIDE RD	FAIRFIELD CT 06490	OPERATING RIGHTS	0.0000000
RUBICON OIL & GAS I LP	400 W ILLINOIS #1130	MIDLAND TX 79701	OPERATING RIGHTS	0.0000000
SELL STEVE	PO BOX 5061	MIDLAND TX 79704	OPERATING RIGHTS	0.000000
SOG INVESTORS LLC	777 THIRD AVE 18TH FL	NEW YORK NY 10017	OPERATING RIGHTS	0,0000000
ST ANSELM EXPL CO	1401 17TH ST #1400	DENVER CO 80202	OPERATING RIGHTS	0.0000000
ST CYR EXPLORATION CO	1401 17TH ST #1400	DENVER CO 80202	OPERATING RIGHTS	0,0000000
THE SALIENT ZARARVONA ENE FUND	4265 SAN FELIPE ST STE 1040	HOUSTON TX 770272929	OPERATING RIGHTS	0,0000000
THREE RIVERS ACQUISITION LLC	1122 S CAPITAL OF TX HWY 325	AUSTIN TX 78746	OPERATING RIGHTS	0,0000000
WILSON SCOTT E	500 W TEXAS #1220	MIDLAND TX 79710	OPERATING RIGHTS	0.0000000
YATES PETRO CORP	105 S 4TH ST	ARTESIA NM 88210	OPERATING RIGHTS	0,0000000

Serial Number: NMNM-0 025527A

Mer Twp_Rng_Sec	STyp	SNr Suff Subdivision	District/Field Office	County	Mgmt Agency
23 0170S 0270E 021	ALIQ	N2SE;	CARLSBAD FIELD OFFICE	EDDY	BUREAU OF LAND MGMT
23 0170S 0270E 022	ALIQ	E2,NW,N2SW,SESW;	CARLSBAD FIELD OFFICE	EDDY	BUREAU OF LAND MGMT
23 0170S 0270E 023	ALIQ	W2;	CARLSBAD FIELD OFFICE	EDDY	BUREAU OF LAND MGMT
23 0170S 0270E 024	ALIQ	SWNW,SW,SWSE,NE;	CARLSBAD FIELD OFFICE	EDDY	BUREAU OF LAND MGMT

Serial Number: NMNM-0 025527A

Act Date	Code	Action	Action Remark	Pending Office
01/01/1940	387	CASE ESTABLISHED		
01/01/1940	496	FUND CODE	05;145003	
01/01/1940	530	RLTY_RATE12.1/21		
01/01/1940	868	EFFECTIVE DATE		
11/19/1957	553	CASE CREATED BY ASGN	OUT OF NMNM025527;	
02/14/1958	650	HELD BY PROD - ACTUAL		
03/19/1971	940	NAME CHANGE RECOGNIZED	PAN AMER PETRO/AMOCO)
09/29/1972	500	GEOGRAPHIC NAME	UNDEFINED FIELD;	

NO WARRANTY IS MADE BY BLM FOR USE OF THE DATA FOR PURPOSES NOT INTENDED BY BLM

DEPARTMENT OF THE INTERIOR BUREAU OF LAND MANAGEMENT CASE RECORDATION

Run Time: 01:38 PM

Page 1 of 4

Run Dåte:

06/17/2013

(MASS) Serial Register Page

01 02-25-1920;041STAT0437;30USC226

Case Type 311111: O&G LSE NONCOMP PUB LAND

Commodity 459:

OIL & GAS

Case Disposition: AUTHORIZED

Total Acres

Serial Number

Serial Number: NMNM-- 0 025527

Serial Mulliber: Minimies V 020027				
Name & Address	* - * - * - * - * - * - *		Int Rel	% Interest
ABO PETRO CORP	105 S 4TH ST	ARTESIA NM 88210	OPERATING RIGHTS	0.0000000
ALAMO RESOURCES II LLC	820 GESSNER SUTE 1650	HOUSTON TX 77024	OPERATING RIGHTS	0.0000000
ALI ERAM	PO BOX 81052	MIDLAND TX 79708	OPERATING RIGHTS	0,0000000
ALPINE RESOURCES LLC	1776 LINCOLN #1020	DENVER CO 802031027	OPERATING RIGHTS	0.0000000
APACHE CORP	2000 POST OAK BLVD STE 100	HOUSTON TX 770564400	OPERATING RIGHTS	0.0000000
BARR RICHARD K	500 W TEXAS #1220	MIDLAND TX 79710	OPERATING RIGHTS	0.0000000
COG OPERATING LLC	600 W ILLINOIS AVE. ONE CONCHO CENTE		OPERATING RIGHTS	0.0000000
COREY FRED C	2602 TERRACE AVE	MIDLAND TX 79705	OPERATING RIGHTS	0.0000000
ETKIND OIL LLP	3420D JUAN TABO NE	ALBUQUERQUE NM 87111	OPERATING RIGHTS	0.0000000
HANSON ENERGY CO	PO BOX 9	GLENCOE NM 883240009	OPERATING RIGHTS	0.0000000
HANSON WARREN	PO BOX 9	GLENCOE NM 883240009	OPERATING RIGHTS	0,0000000
LRE OPERATING LLC	1111 BAGBY ST STE 4600	HOUSTON TX 770022559	OPERATING RIGHTS	0.0000000
MCCOMBS ENERGY LTD	5599 SAN FELIPE ST # 1220	HOUSTON TX 770562724	OPERATING RIGHTS	0.0000000
MONTGOMERY WILLIAM S JR	4210 LORRAINE	DALLAS TX 75205	OPERATING RIGHTS	0.0000000
MORGAN CHUCK	5321 SHADY BEND CT	MIDLAND TX 79707	OPERATING RIGHTS	0.0000000
MYCO INDUSTRIES INC	105 S 4TH ST	ARTESIA NM 88210	OPERATING RIGHTS	0.0000000
OCCIDENTAL PERMIAN LP	5 E GREENWAY PLAZA #110	HOUSTON TX 770460521	LESSEE	100.0000000
OVERTON ENE INVESTMENTS VI	4265 SAN FELIPE ST STE 1040	HOUSTON TX 770272929	OPERATING RIGHTS	0.0000000
LLC	4200 0/41 ECH 2 01 01E 1010	110001011 17 17 021 2020	or Elvanio (dono	0.000000
OXY USA INC	#6 DESTA DR	MIDLAND TX 79705	OPERATING RIGHTS	0.0000000
OXY Y-1 COMPANY	PO BOX 27570	HOUSTON TX 772277570	OPERATING RIGHTS	0.0000000
POOL JOHN D	PO BOX 5441	MIDLAND TX 79704	OPERATING RIGHTS	0.0000000
RAMSEY WILLIAM SCOTT	PO BOX 51181	MIDLAND TX 79710	OPERATING RIGHTS	0.0000000
RKC INC	1527 HILLSIDE RD	FAIRFIELD CT 06490	OPERATING RIGHTS	0.0000000
RUBICON OIL & GAS I LP	400 W ILLINOIS #1130	MIDLAND TX 79701	OPERATING RIGHTS	0.0000000
SELL STEVE	PO BOX 5061	MIDLAND TX 79704	OPERATING RIGHTS	0.0000000
SOG INVESTORS LLC	777 THIRD AVE 18TH FL	NEW YORK NY 10017	OPERATING RIGHTS	0.0000000
ST ANSELM EXPL CO	1401 17TH ST #1400	DENVER CO 80202	OPERATING RIGHTS	0.0000000
ST CYR EXPLORATION CO	1401 17TH ST #1400	DENVER CO 80202	OPERATING RIGHTS	0.0000000
THE SALIENT ZARARVONA ENE	4265 SAN FELIPE ST STE 1040	HOUSTON TX 770272929	OPERATING RIGHTS	0.0000000
FUND	4200 0/11/1 ECH E 01 01E 1010	TIOSOTON TX TTOETEOZO	OI EIGHINGINGING	0,000000
THREE RIVERS ACQUISITION LLC	1122 S CAPITAL OF TX HWY 325	AUSTIN TX 78746	OPERATING RIGHTS	0.0000000
WILSON SCOTT E	500 W TEXAS #1220	MIDLAND TX 79710	OPERATING RIGHTS	0.0000000
YATES DRILLING CO	105 S 4TH ST	ARTESIA NM 88210	OPERATING RIGHTS	0.0000000
YATES PETRO CORP	105 S 4TH ST	ARTESIA NM 88210	OPERATING RIGHTS	0.0000000
<u>-</u>	100 0 411101	DIVIEUM NIII 00210	OF LIVATING RIGHTS	0,000000
•	•	Serial Number:	NMNM 0 025527	
		. I	THE PERSON OF TH	

Serial Number. Name - 0 025527					33 <i>21</i>
Mer Twp Rng, Sec	STyp SN	r Suff Subdivision	District/Field Office	County	Mgmt Agency
23 0170S 0270E 023	ALIQ	E2;	CARLSBAD FIELD OFFICE	EDDY	BUREAU OF LAND MGMT
23 0170S 0270E 025	ALIQ	W2NE;	CARLSBAD FIELD OFFICE	EDDY	BUREAU OF LAND MGMT
23 0170S 0270E 028	ALIQ	SE,S2NE;	CARLSBAD FIELD OFFICE	EDDY	BUREAU OF LAND MGMT
Relinquished/With	ndrawn Land	ls _.	Serial Numi	per: NMNM 0 02	5527
23 0170S 0270E 723	FF	W2 ASGN;	CARLSBAD FIELD OFFICE	EDDY	BUREAU OF LAND MGMT
23 0170S 0270E 722	FF	N2,SE,N2 W,SESW ASGN;	CARLSBAD FIELD OFFICE	EDDY	BUREAU OF LAND MGMT
23 0170S 0270E 724	FF	NE,SWSE,SW,SWNW ASGN;	CARLSBAD FIELD OFFICE	EDDY	BUREAU OF LAND MGMT
23 0170S 0270E 721	FF	N2SE ASGN:	CARLSBAD FIELD OFFICE	EDDY	BUREAU OF LAND MGMT

Serial Number: NMNM-0 025527

Act Date	Code	Action	Action Remark	Pending Office	
12/31/1939	387	CASE ESTABLISHED			
01/01/1940	237	LEASE ISSUED			
01/01/1940	496	FUND CODE	05;145003		
01/01/1940	530	RLTY RATE = 12 17/2%			



5 Greenway Plaza, Suite 110, Houston, Texas 77046 P.O. Box 4294, Houston, Texas 77210-4294 Direct: 713.513.6640 Cell:: 832.740.3716 Jennifer_duarte@oxy.com

December 9, 2013

Interest Owners

Re:

Request for a CTB & Lease Commingle

CTB Location: Sec 23-T 17S-R 23E - Yeso Viking Federal #3

Pool: Red Lake; Glorieta-Yeso, NE (96836)

Eddy County, New Mexico

To Whom It May Concern:

This is to advise you that OXY USA WTP LP is filing an application with the New Mexico Oil Conservation Division ("NMOCD") seeking approval for a Central Tanks Battery & Pool commingle for the mentioned wells in the attached documents.

A copy of our application submitted to the Division is attached.

Any objection or requests that a hearing should be held regarding this application must be submitted to the New Mexico Oil Conservation Division Santa Fe Office within 20 Days from the date of this letter.

Please contact me should you have any questions or need anything further.

Thank you in advance for your time.

Very Truly Yours,

OXY USA WTP Limited Partnership / OXY USA INC / OCCIDENTIAL PERMIAN LP

Jennifer Duarte

Regulatory Specialist

Enclosure

Noticed	Certified Tracking Number
JEFFREY D LANDUA	70070710000275784188
348 COLUMBINE	70070710000273784188
MARBLE FALLS, TX 78654	
MANUEL FALLS, TA 70034	
ELLEN ANN "PATSY" BERRY	70131090000009725617
1423 VENTURA	
MIDLAND, TX 79705	
EDWIN R BULLARD	70131090000009725624
8919 PHOENIX AVENUE NE	
ALBUQUERQUE, NM 87112-1256	
DON D ANDERSON	70131090000009726218
2406 STANOLIND AVENUE	
MIDLAND, TX 79705-8533	
SANDRA TAYLOR THOMAS	70131090000009726201
2511 SINCLAIR AVENUE	
MIDLAND, TX 79705	
BEN HARWIT	ADDRESS UNKNOWN
ADDRESS UNKNOWN	CONTESS OIGHTOWN
ADDRESS STRINGWAY	
J W MCMILLEN	70131090000009726195
C/O TEXAS STATE TREASURER	
CAPITAL STATION L119	
PO BOX 12608	
AUSTIN, TX 78711	
DALPULL CLARKS	ADDRESS LINUS COMM
RALPH L CLARKE	ADDRESS UNKNOWN
ADDRESS UNKNOWN	
R H FRIZZELL JR	ADDRESS UNKNOWN
ADDRESS UNKNOWN	
DON LOONEY	70131090000009726188
8955 REATA PLACE TRL	
BENBROOK, TX 76126	
ROY G BARTON JR	7012100000000726140
1919 N TURNER ST	70131090000009726140
HOBBS, NM 88240-2712	
RAY HALL BECK	70131090000009726133
3509 DOMINION RIDGE	
SAN ANGELO, TX 76904	

Noticed	Certified Tracking Number
GOODMAN ENERGY LLC	70131090000009726126
O BOX 2001	
EDMOND, OK 73083-2001	
STEVE CHASE	70131090000009726119
1303 W KANSAS	7013103000003720119
MIDLAND, TX 79704	
LOWE ROYALTY PARTNERS LP	70131090000009726102
P O BOX 4887	
HOUSTON, TX 77210-4887	
PEGGY ANN BARRON	70131090000009726096
218 HIGHLAND DRIVE	
LAMESA, TX 79331	
IANAES II LOWE	7017100000000720000
JAMES H LOWE	70131090000009726089
2514 WATERSTONE DR	
CEDAR HILL, TX 75104	
DEE H ROSE JR	70131090000006726072
3417 N MIDLAND DR APT 2503	
MIDLAND, TX 79707-4619	
MARTIN A ROSE	70131090000009726065
P O BOX 2368	
RUIDOSO, NM 88345	
COG OPERATING LLC	70131090000009726058
P O BOX 849929	
DALLAS, TX 75284-9929	
AOG MINERAL PARTNERS LTD	70131090000009726041
P O BOX 1015	7013103000003720041
MIDLAND, TX 79702	
mounte, misroc	
OSADO PROPERTIES LTD	70131090000009726034
AUSTEN S CAMPBELL AGENT	
P O BOX 11086	
MIDLAND, TX 79702	
ULICH BODERT ERENZEL	701310000000735037
HUGH ROBERT FRENZEL	70131090000009726027
7010 LAKE LOUISE DRIVE	
ARLINGTON, TX 76016	
CONCHO OIL & GAS LLC	70131090000009726010
C/O COG OPERATING LLC	
P O BOX 849929	
DALLAS, TX 75284-9929	

Noticed	Certified Tracking Number
GAYLE SNURE INGLE	70131090000009725990
2105 CANYON CREEK DR	
MC KINNEY, TX 75070	
CHARLES ALLEN SNURE	70131090000009725921
6934 E GEDDES PLACE	
CENTENNIAL, CO 80112	
DAVID M DAWSON	70131090000009725914
P O BOX 295199 .	
KERRVILLE, TX 78029	
JAMES C GARNER	70131090000009725907
110 CENTRAL AVE S W	
ATLANTA, GA 30303	
PHILIP D LARSON	70131090000009725891
902 BONHAM	
MIDLAND, TX 79701	
JACK W MCCAW	70131090000009725884
P O BOX 127	
ARTESIA, NM 88211-0127	
JAMES ONEILL	70131090000009725877
ATTORNEY IN FACT	
P O BOX 942	
FORT COLLINS, CO 80522	
YATES BROTHERS PARTNERSHIP	70131090000009725860
105 SOUTH 4TH STREET	
ARTESIA, NM 88210-2124	
CLIFF L DEAN AND SUSIE M DEAN	70131090000009725853
C/O NORWEST BANK OIL & GAS REVENUE PROCESSING	
P O BOX 5383	
DENVER, CO 80217	
ROBERT H BEAN AND CLARA BEAN	Address Unknow
ADDRESS UNKNOWN	
MARY JO NASH EST	70131090000009725846
c//o DEBRA JO NASH	
6916 FREEPORT AVENUE	
LUBBOCK, TX 79424-1938	
LYNN MARIE RYAN PRICE	70131090000009725839
5013 MOHAWK CT	
GRANBURY, TX 76049-5323	

Noticed	Certified Tracking Number	
JAMES A BASS	, 70131090000009725822	
5610 ORLANDO		
LUBBOCK, TX 79413-4600		
CAREY ANN HALBERT	70131090000009725815	
805 WESTERN		
HAMMOND, LA 70401		
KAY SPIKES MOORE	7013109000009725808	
7003 OXFORD AVE		
LUBBOCK, TX 79413		
LESLIE GREEN	7013109000009725792	
2330 GREY AVE		
EVANSTON, IL 60201		
PATSY SHERROD	70131090000009726171	
2008 CRESCENT ROAD		
VICTORIA, BC V85-2H2		
CYNTHIA HIGH	70131090000009726164	
2308 LAWNMONT		
AUSTIN, TX 78756-1915		
JEFFERSON ALVIN WHITE	70131090000009726157	
10 LONGWOOD DR #243		
WESTWOOD, MA 02090		

•