	JREAU OF LAND MANAGE		Artesia 5. Lease Serial No. NMNM27279	
Do not use this	s form for proposals to dr I. Use form 3160-3 (APD)	rill or to re-enter an	6. If Indian, Allottee	or Tribe Name
SUBMIT IN T	RIPLICATE - Other instru	ctions on page 2	7. If Unit or CA/Agr	eement, Name and/or N
1. Type of Well			8. Well Name and No	
🛛 Oil Well 🗖 Gas Well 🔲 Oth			9. API Well No.	
2. Name of Operator MEWBOURNE OIL COMPAN		CKIE LATHAN	MultipleSee	
3a. Address P O BOX 5270 HOBBS, NM 88241		3b. Phone No. (include area code) Ph: 575-393-5905	SANTO NINO	Exploratory Area
4. Location of Well (Footage, Sec., T.	, R., M., or Survey Description)		11. County or Parish	
MultipleSee Attached			EDDY COUNT	Y, NM
12. CHECK THE AF	PROPRIATE BOX(ES) T	O INDICATE NATURE O	F NOTICE, REPORT, OR OT	HER DATA
TYPE OF SUBMISSION	<u></u>	TYPE O	F ACTION	
E Notice of Intent		Deepen	□ Production (Start/Resume)	U Water Shut-O
Notice of Intent	Alter Casing	Hydraulic Fracturing	Reclamation	U Well Integrity
Subsequent Report	🗖 Casing Repair	New Construction	Recomplete	🔀 Other Surface Commir
Final Abandonment Notice	Change Plans	Plug and Abandon	Temporarily Abandon	
13. Describe Proposed or Completed Op	Convert to Injection	Plug Back	UWater Disposal	<u></u>
determined that the site is ready for f Mewbourne Oil Company, rec	uest approval to surface co		hared battery:	
Santo Nino 29 Fed #1 SWNW Santo Nino 29 Fed #2 NWNW Santo Nino 29 Fed #3 NWSW Santo Nino 29 Fed #6 NESW	/ Sec29 T18S R30E 30015 / Sec29 T18S R30E 30015	28134 28135	RECEIVED	
See attached detailed commit	ngling information, diagram	, map	!	
	t anted	For Record	APR 1 9 2015	
	Accepted	For Record OCD M	DISTRICT II-ARTEUIA C	ب [*] د .
14. Lhereby certify that the foregoing i	s true and correct		ell Information System	
Com	For MEWBOUR	86967 verified by the BLM We NE OIL COMPANY, sent to ti sing by DUNCAN WHITLOCK	he Carlsbad on 09/07/2017 (17DW0101SE)	
Name (Printed/Typed) LOGAN (Title ENGIN		
· · · · · · · · · · · · · · · · · · ·				· · · ·
Signature (Electronic,		Date 08/30/		
				41
Approved By	hitlorky		PET	Date 17
Conditions of appreval, if any, are attach certify that the applicant holds legal or ea which would entitle the applicant to cond	utable title to those rights in the luct operations thereon.	Subject lease Office	0	
	1	- in a fam and a survey luniously of a second	d willfully to make to any department	or agency of the United

Additional data for EC transaction #386967 that would not fit on the form

7. If Unit or CA/Agreement, Name and No., continued

NMNM91040 NMNM94447

č

4

Wells/Facilities, continued

Agreement	Lease	Well/Fac Name, Number	API Number	Location
NMNM91040	NMNM27279	SANTO NINO 29 1	30-015-28139-00-S1	Sec 29 T18S R30E SWNW 1980FNL 510FWL
NMNM94447	NMNM27280	SANTO NINO 29 3	30-015-28135-00-S1	Sec 29 T18S R30E NWSW 1980FSL 560FWL
NMNM94447	NMLC068719A	SANTO NINO 29 FEDERAL CO	M 60-015-33955-00-S1	Sec 29 T18S R30E NESW 2130FSL 1830FWL
NMNM27279	NMNM27279	SANTO NINO 29 2	30-015-28134-00-S1	Sec 29 T18S R30E NWNW 660FNL 510FWL

APPLICATION FOR, COMMINGLING AT A COMMON CENTRAL TANK BATTERY

Proposal for Santo Nino 29 #1, Santo Nino 29 #2, Santo Nino 29 #3, Santo Nino 29 Federal #6: Mewbourne Oil Company, is requesting approval for the Surface Commingle, Off Lease Measurement, & Off Agreement Sales of oil & natural gas.

Well name	Location	API#	Pool	Oil BOPD	Gravities	MCFPD	BTU
Santo Nino 29 fed #1	Sec 29, SWNW 18SR30E	3001528139	54600 Santo-Nino Bone	3.9	40.37	15	1265.4
	TOSINGUE		Springs				

Federal Com- NMNM91040 all associated leases carry a 12.5% royalty rate

Federal Lease NMNM27279 royalty rate 12.5%

Well name	Location	API#	Pool	Oil BOPD	Gravities	MCFPD	BTU
Santo Nino 29 fed #2	Sec 29, NWNW 18SR30E	3001528134	54600 Santo Nino Bone	2.59	39.96	14	1290.5
			Springs				

Federal Com-NMNM94447 all associated leases carry a 12.5% royalty rate

Well name	Location	API#	Pool	Oil BOPD	Gravities	MCFPD	BTU
Santo Nino	Sec 29,	3001528135	54600	11.15	40.23	36	1292.2
29 fed #3	NWSW		Santo Nino				
	18SR30E		Bone		-		
			Springs	1			

Federal Com-NMNM94447 all associated leases carry a 12.5% royalty rate

Well name	Location	API#	Pool	Oil BOPD	Gravities	MCFPD	BTU
Santo Nino	Sec 29,	3001533955	54600	3.34	39.16	21	1328.0
29 fed #6	NESW		Santo Nino				
	18SR30E		Bone				
_			Springs				

Oil & Gas metering:

c

Oil, gas, & water volumes from each well producing to Santo Nino 29 #1 battery will be determined using test equipment. Each well will be put into test a minimum of five days per month. Each well will be rotated into test & production will be determined using meters off a 3 phrase separator. The oil and water meters (oil meter 7931000370) will be proven monthly to ensure accuracy. Oil & water production will be allocated on a daily basis using the test method. Oil will be commingled & sold on site. Gas production will be determined & allocated using a MOC test meter. (1105243121)? All production will be allocated using the last test. The gas meter is calibrated on a regular basis per API, NMOCD, & BLM specifications. Gas production will be commingled & sold on site to (Frontier Services)? meter #06135487; All wells are 100% federal and associated with a 12.5% royalty.

Process and Flow Descriptions:

The flow of the produced fluids is shown in detail in the attached facility diagram. The commingling of production is in the interest of conservation and waste and will result in the most economic means of producing the reserves. This commingle will not result in a reduced royalty or an improper measurement of production. The proposed commingle will minimize the footprint & overall operating expenses. The fluid from each well will be separated at a common header. From the header, one well will be sent to a test separator where oil, gas, and water will be metered & sent to a common heater treater. The fluid will be commingled within the heater treater & stored in a common tank on location for sales. The water will be separated at the heater treater and stored in a 500 bbl produced water tank. The gas will be sold at Frontier meter #06135487 on location. Oil is sold on location using the tank gauge method.

Working, royalty, and overriding interest owners have been notified of this proposal via certified mail (see attached).

Submitted by: Logan Craig Title: Engineer Date:7/13/2017

Economic Justification Work Sheet Santo Nino 29 Fed #1

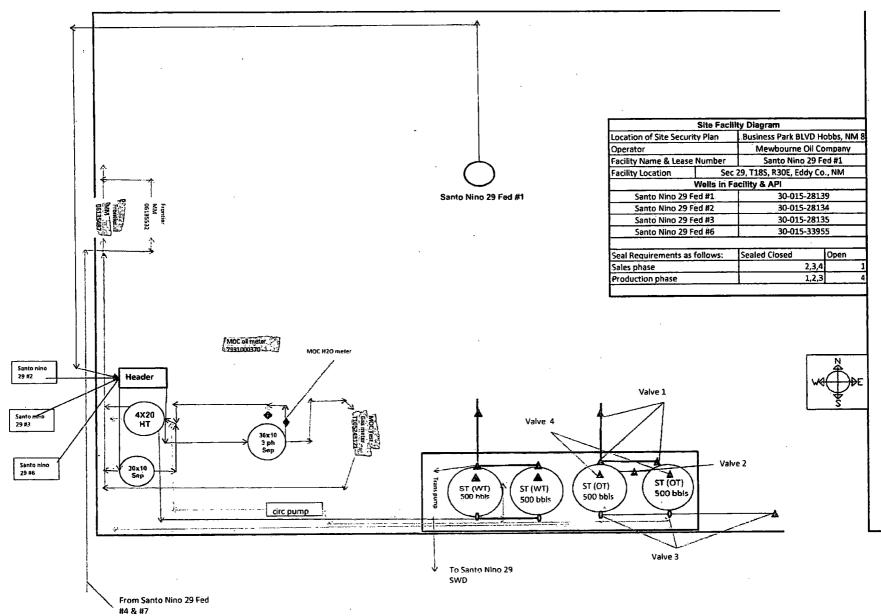
Commingling proposal for leases: NMNM91040, NMNM27279, NMNM94447

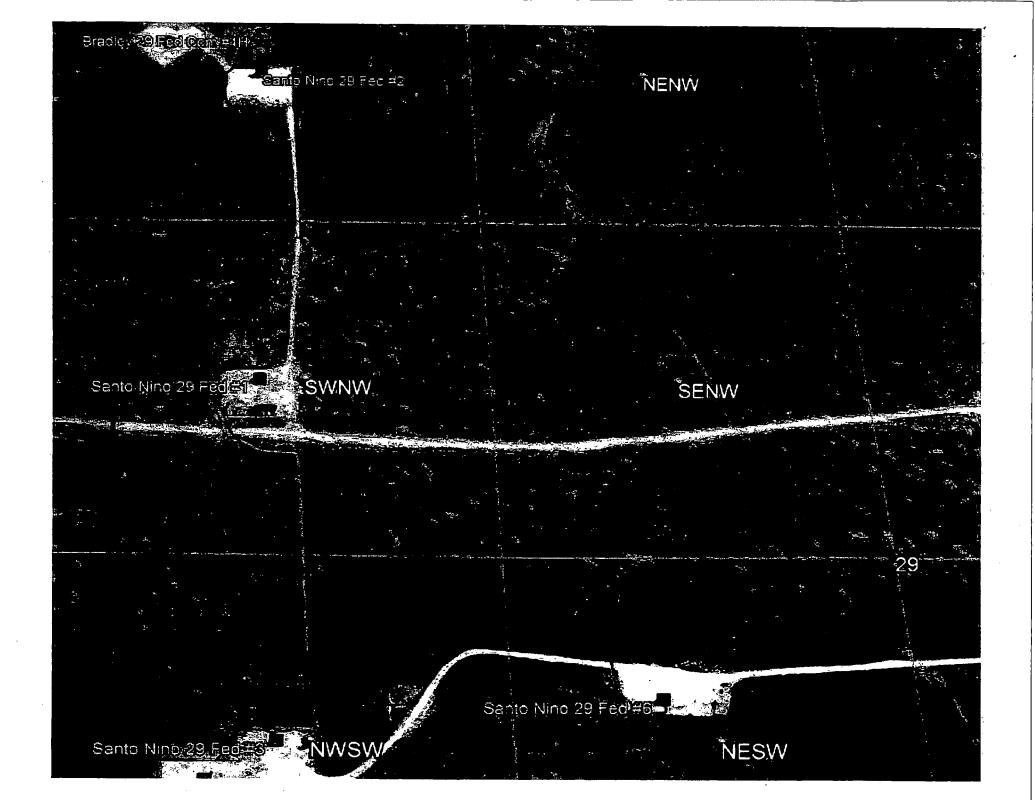
The justification for this type of commingle is economics. All associated wells are from the same formation in the same area. Therefore, there will be no decease in valve for the production from these wells. The test method makes the most economic sense for these wells. At this time it would not make economic sense to add and maintain separate production equipment to this battery to measure the wells separately. The additional equipment would have an uneconomical payout at this time. This commingle should allow for maximum ultimate economic recovery of the mineral resources. It is not in the best interest of the American public to plug these wells at this time due to presence of recoverable resources. The wells still produce a cumulative 21 bbl of oil a day and 86 mcf. The approval of this commingle will ensure that more of the recoverable resources will be produced with a minimal chance of lost royalties. The public's interest in all 4 leases has been found to be 12.5%.


Economic Commingled Production


Oil BOPD	Gravities	Value/bbl	MCFPD	BTU	Value/MCF
20.98	40.1	48.03	86	1296.0	2.49

Submitted by:Logan Craig Title: Engineer Date:7/13/2017









Run Date: 07/14/2017

01 02-25-1920;041STAT0437;30USC226 Case Type 311111: O&G LSE NONCOMP PUB LAND Commodity 459: OIL & GAS Case Disposition: AUTHORIZED

Serial Number: NMNM-- - 027279

Name & Address			Int Rel	% Interest
APACHE CORP	2000 POST OAK BLVD STE 100	HOUSTON TX 770564400	OPERATING RIGHTS	0.000000000
CHEVRON USA INC	6301 DEAUVILLE	MIDLAND TX 797062964	OPERATING RIGHTS	0.000000000
CHISOS LTD	670 DONA ANA RD SW	DEMING NM 88030	OPERATING RIGHTS	0.000000000
ELLIOTT HALL CO UT LP	PO BOX 1231	OGDEN UT 844021231	LESSEE	50.000000000
ELLIOTT INDUSTRIES LTD PTNRSHP	PO BOX 1328	SANTA FE NM 875041328	LESSEE	50.00000000
ELLIOTT MGT CO	PO BOX 1328	SANTA FE NM 875041328	OPERATING RIGHTS	0.000000000
EOG M RESOURCES INC	105 S 4TH ST	ARTESIA NM 882102177	OPERATING RIGHTS	0.000000000
EOG RESOURCES ASSETS LLC	105 S 4TH ST	ARTESIA NM 882102177	OPERATING RIGHTS	0.000000000
HUTCHINGS OIL CO	PO BOX 1216	ALBUQUERQUE NM 871021216	OPERATING RIGHTS	0.000000000
LEONARD TRST UTD	BOX 400	ROSWELL NM 88202	OPERATING RIGHTS	0.000000000
LOTHIAN OIL	PO BOX 13	MIDLAND TX 79702	OPERATING RIGHTS	0.000000000
MARBOB ENERGY CORP	PO BOX 227	ARTESIA NM 882110227	OPERATING RIGHTS	0.000000000
MARIGOLD LLLP	PO BOX 1290	ARTESIA NM 882111290	OPERATING RIGHTS	0.000000000
MEWBOURNE OIL CO	PO BOX 7698	TYLER TX 757117698	OPERATING RIGHTS	0 000000000
MOREXCO INC	PO BOX 1591	ROSWELL NM 88202	OPERATING RIGHTS	0.000000000
NEARBURG EXPL CO LLC	3300 N A ST #120	MIDLAND TX 79705	OPERATING RIGHTS	0.000000000
OXY Y-1 COMPANY	PO BOX 27570	HOUSTON TX 772277570	OPERATING RIGHTS	0.000000000
PURE ENERGY GROUP INC	2515 MCKINNEY AVE STE 900	DALLAS TX 752011945	OPERATING RIGHTS	0.000000000
SANTO LEGADO LLC	PO BOX 1020	ARTESIA NM 882111020	OPERATING RIGHTS	0.000000000
TULIPAN LLC	PO BOX 1020	ARTESIA NM 882111020	OPERATING RIGHTS	0.000000000
YATES JOHN A	105 S 4TH ST	ARTESIA NM 88210	OPERATING RIGHTS	0.000000000

Serial Number: NMNM-- - 027279

Mer Twp Rng Sec	STyp	SNr Suff Subdivision	District/Field Office	County	Mgmt Agency
23 01805 0300E 020	ALIQ	E2NE,S2NW,N25W,SWSW,S2SE;	CARLSBAD FIELD OFFICE	EDDY	BUREAU OF LAND MGMT
23 01805 0300E 028	ALIQ	W2NW;	CARLSBAD FIELD OFFICE	EDDY	BUREAU OF LAND MGMT
23 01805 0300E 029	ALIQ	E2NE,SWNE,N2NW,SWNW;	CARLSBAD FIELD OFFICE	EDDY	BUREAU OF LAND MGMT
23 01805 0300E 030	ALIQ	E2,E2W2;	CARLSBAD FIELD OFFICE	EDDY	BUREAU OF LAND MGMT
23 01805 0300E 030	LOTS	3,4;	CARLSBAD FIELD OFFICE	EDDY	BUREAU OF LAND MGMT
23 01805 0300E 031	ALIQ	NWNE,S2NE,NENW,E2SW,SE;	CARLSBAD FIELD OFFICE	EDDY	BUREAU OF LAND MGMT
23 01805 0300E 031	LOTS	1,3,4;	CARLSBAD FIELD OFFICE	EDDY	BUREAU OF LAND MGMT

			Serial Num	iber: NMNM 027279
Act Date	Code	Action	Action Remark	Pending Office
06/30/1949	387	CASE ESTABLISHED		
07/01/1949	496	FUND CODE	05;145003	
07/01/1949	530	RLTY RATE - 12 1/2%		
07/01/1949	868	EFFECTIVE DATE		
10/01/1973	209	CASE CREATED BY SEGR	OUT OF NMLC068402;	
02/23/1975	932	TRF OPER RGTS FILED	ELLIOTT TRST/CONE ET	ГА
09/30/1975	932	TRF OPER RGTS FILED	ELLIOTT TRST/MARBOB	
06/01/1976	932	TRF OPER RGTS FILED	CROWN/ELLIOTT ET AL	
12/08/1976	650	HELD BY PROD - ACTUAL		
12/08/1976	658	MEMO OF 1ST PROD-ACTUAL		
01/25/1978	932	TRF OPER RGTS FILED	ELLIOTT TRST/PETRO P	RE

NO WARRANTY IS MADE BY BLM FOR USE OF THE DATA FOR PURPOSES NOT INTENDED BY BLM

Serial Number

NMNM--- 027279

Page 1 of 8

Total Acres 1,751.530

Run Time: 04:45 PM

Serial Number

NMNM--- 027280

OPERATING RIGHTS

OPERATING RIGHTS

0.000000000

0.000000000

Page 1 of 2

Run Date: 07/24/2017

MEWBOURNE OIL CO

PETROHAWK ENERGY CORP

01 02-25-1920;041STAT0437;30USC226

Case Type 311111: O&G LSE NONCOMP PUB LAND Commodity 459: OIL & GAS Case Disposition: AUTHORIZED

PO BOX 7698

1100 LOUISIANA ST # 5600

Total Acres

80.000

		Serial Number: NA	/NM 027280	
Name & Address			Int Rel	% Interest
APACHE CORP	2000 POST OAK BLVD STE 100	HOUSTON TX 770564400	OPERATING RIGHTS	0.000000000
CHISOS LTD	670 DONA ANA RD SW	DEMING NM 88030	OPERATING RIGHTS	0.000000000
CROSS BORDER RESOURCES	14282 GILLIS RD	FARMERS BRANCH TX 752443715	OPERATING RIGHTS	0.000000000
GARRINGER REV TRUST	1303 N GUADALUPE AVE	CARLSBAD NM 88220	LESSEE	100.000000000
MANIX ENERGY	PO BOX 2818	MIDLAND TX 797022818	OPERATING RIGHTS	0.000000000

TYLER TX 757117698

HOUSTON TX 770025227

Serial Number: NMNM-- - 027280 STyp SNr Suff Subdivision District/Field Office County Mgmt Agency Mer Twp Rng Sec CARLSBAD FIELD OFFICE BUREAU OF LAND MGMT EDDY 23 01805 0300E 029 ALIQ NWNE, NWSW;

			Serial Nur	nber: NMNM 027280
Act Date	Code	Action	Action Remark	Pending Office
07/01/1951	387	CASE ESTABLISHED		
07/01/1951	496	FUND CODE	05;145003	
07/01/1951	530	RLTY RATE - 12 1/2%		
07/01/1951	868	EFFECTIVE DATE		
10/01/1973	209	CASE CREATED BY SEGR	OUT OF NMLC068719A;	
03/02/1977	315	RENTAL RATE DET/ADJ	\$1.00;	
03/02/1977	510	KMA CLASSIFIED		
06/11/1984	111	RENTAL RECEIVED	\$0;84-85	
05/06/1985	111	RENTAL RECEIVED	\$0;85-86	
05/07/1986	111	RENTAL RECEIVED	\$0;86-87	
05/02/1987	974	AUTOMATED RECORD VERIF	MRS/	/VL
05/18/1987	963	CASE MICROFILMED/SCANNED	CNUM 561,008	RW
05/26/1987	111	RENTAL RECEIVED	\$80.00;1YR/87-68	
04/27/1988	111	RENTAL RECEIVED	\$80.00;1YR/88-89	
05/03/1989	111	RENTAL RECEIVED	\$80.00;1YR/89-90	
09/15/1989	932	TRF OPER RGTS FILED	TOC-GULF COAST/FINA	7
10/05/1989	933	TRF OPER RGTS APPROVED	EFF 10/01/89;	
10/05/1989	974	AUTOMATED RECORD VERIF	DGT/	/MT
05/02/1990	111	RENTAL RECEIVED	\$80.00;21/7980	
05/13/1991	111	RENTAL RECEIVED	\$80.00;21/1994	
06/05/1992	974	AUTOMATED RECORD VERIF	AR/H	(RP
05/07/1993	111	RENTAL RECEIVED	\$80.00;21/2415	
05/16/1994	111	RENTAL RECEIVED	\$80.00;21/2596	
03/01/1995	246	LEASE COMMITTED TO CA	NMNM94447;	
03/31/1995	650	HELD EY PROD - ACTUAL	3-SANTO NINO 29 FEI	
05/19/1995	932	TRF OPER RGTS FILED	LIGHT/MEWBOURNE	
05/30/1995	084	RENTAL RECEIVED BY ONRR	\$80.00;21/00000002	27
07/25/1995	933	TRF OPER RGTS APPROVED	EFF 06/01/95;	
07/25/1995	974	AUTOMATED RECORD VERIF	MV/MV	
11/06/1995	643	PRODUCTION DETERMINATION	/1/	

NO WARRANTY IS MADE BY BLM FOR USE OF THE DATA FOR PURPOSES NOT INTENDED BY BLM

Sarial Number: NMNM--- 027280

DUNEAU VI LAND MANAVEMENT CASE RECORDATION (LIVE) SERIAL REGISTER PAGE

Run Date/Time: 04/17/18 05:35 AM

01 02-25-1920;041STAT0437;30USC226 Case Type 311111: O&G LSE NONCOMP PUB LAND Commodity 459: OIL & GAS Case Disposition: AUTHORIZED Case File Juris: **Total Acres** 200.000

Page 1 of 5

Serial Number NMLC-- 0 068402

Name & Address	
----------------	--

.

.

Serial Number: NMLC-- 0 068402

Name & Address			Seriar Number.	Int Rel	%Intere:	st
APACHE CORP		2000 POST OAK BLVD STE 100	HOUSTON TX 770564400	OPERATING RI	and the second s	0.000000000
BROUGHTON PETRO INC		13 TOWNHOUSE CT	BELLAIRE TX 774013315	OPERATING RI		0.000000000
CHASE OIL CORP		PO BOX 1767	ARTESIA NM 882111767	OPERATING RI		0.000000000
CHEVRON USA HOLDINGS INC		11111 S WILCREST	HOUSTON TX 77099	OPERATING RI		0.000000000
CHEVRON USA INC		6301 DEAUVILLE	MIDLAND TX 797062964	OPERATING RI		0.000000000
CHISOS LTD		670 DONA ANA RD SW	DEMING NM 88030	OPERATING RI		0.000000000
CONE CLIFFORD		PO BOX 1629	LOVINGTON NM 88260	OPERATING RI		0.000000000
CONE DOUGLAS L		PO BOX 64244	LUBBOCK TX 79464	OPERATING RI		0.000000000
CONE KENNETH		PO BOX 11310	MIDLAND TX 797021310	OPERATING RI		0.000000000
CONE TOM R		PO BOX 778	JAY OK 74346	OPERATING RI		0.000000000
CROSS BORDER RESOURCES INC		14282 GILLIS RD	FARMERS BRANCH TX 752443715	OPERATING RI		0.000000000
ELLIOTT INDUSTRIES LTD PTNRSH		PO BOX 1328	SANTA FE NM 875041328	LESSEE		50.000000000000000000000000000000000000
ELLIOTT MGT CO		PO BOX 1328	SANTA FE NM 875041328	OPERATING RI		0.0000000000000000000000000000000000000
ELLIOTT-HALL CO		PO BOX 1231	OGDEN UT 884021231	LESSEE		50.000000000000000000000000000000000000
EOG RESOURCES ASSETS LLC		5509 CHAMPIONS DR	MIDLAND TX 797062843	OPERATING RI		0.0000000000000000000000000000000000000
LINN ENERGY HOLDINGS LLC		600 TRAVIS ST STE 5100	HOUSTON TX 770023092	OPERATING RI		0.000000000
MANIX ENERGY		PO BOX 2818	MIDLAND TX 797022818	OPERATING RI		0.000000000
MCCOWN CATHIE CONE		PO BOX 2018	DRIPPING SPRING TX 78620	OPERATING RI		0.000000000
MERIT ENE MGT PARTNERS I LP		13727 NOEL RD #500	DALLAS TX 75240	OPERATING RI		0.0000000000000000000000000000000000000
MERIT ENE MGT PARTNERS II LP		13727 NOEL RD #500	DALLAS TX 75240			
MERIT ENERGY PTNRS		13727 NOEL RD #500	DALLAS TX 75240 DALLAS TX 75240	OPERATING RI		0.000000000
MERIT ENERGY PTNRS III LP		13727 NOEL RD #500	DALLAS TX 75240 DALLAS TX 75240	OPERATING RI		0.000000000
MERIT ENERGY PTNRS VII LP		13727 NOEL RD #500	DALLAS TX 75240 DALLAS TX 75240	OPERATING RI		0.000000000
MEWBOURNE OIL CO		PO BOX 7698		OPERATING RI		0.000000000
PETROHAWK ENERGY CORP		1100 LOUISIANA ST # 5600	TYLER TX 757117698	OPERATING RI		0.000000000
RAPTOR RESOURCES INC		PO BOX 160430	HOUSTON TX 770025227	OPERATING RI		0.000000000
SANDRIDGE EXPL & PROD LLC		123 ROBERT S KERR AVE	AUSTIN TX 787160430	OPERATING RI		0.000000000
SANDRIDGE EAPL & PRODILLO SANTO LEGADO LLC		PO BOX 1020	OKLAHOMA CITY OK 731026406	OPERATING RI		0.000000000
UNITED RESOURCES LP			ARTESIA NM 882111020	OPERATING RI		0.000000000
UNITED RESOURCES LP		1001 WESTBANK DR	AUSTIN TX 78746	OPERATING RI		0.000000000
Mer Twp Rng Sec SType	Nr Suff	Subdivision	Serial Number: District/Resource Area	NMLC 0 (County	Mgmt Ag	ency
23 0180S 0300E 029 ALIQ		SENW,NWSE,S2SE;	CARLSBAD FIELD OFFICE	EDDY	BUREAU O	F LAND MGM
23 0180S 0300E 031 ALIQ		NENE;	CARLSBAD FIELD OFFICE	EDDY	BUREAU O	F LAND MGM
			Se	rial Number	: NMLC 00	68402
Relinquished/Withd:	rawn La	ands				
23 0180S 0300E 720 FF	01	E2NE,S2NW,N2SW,SEGR;	CARLSBAD FIELD OFFICE	EDDY	BUREAU O	F LAND MGM
23 0180S 0300E 720 . FF	02	SWSW,S2SE,SEGR;	CARLSBAD FIELD OFFICE	EDDY	BUREAU O	F LAND MGM
23 0180S 0300E 728 FF		W2NW,SEGR;	CARLSBAD FIELD OFFICE	EDDY	BUREAU O	F LAND MGM
23 0180S 0300E 729 FF	01	E2NE,SWNE,N2NW,SWNW,SEGR;	CARLSBAD FIELD OFFICE	EDDY		F LAND MGM
23 0180S 0300E 730 FF	02	L3,4,SEGR;	CARLSBAD FIELD OFFICE	EDDY		F LAND MGM
23 0180S 0300E 730 FF	03	E2,E2W2,SEGR;	CARLSBAD FIELD OFFICE	EDDY		F LAND MGM
23 0180S 0300E 731 FF	01	L1,3,4 SEGR;	CARLSBAD FIELD OFFICE	EDDY		F LAND MGM
23 0180S 0300E 731 FF	02	NWNE,S2NE,NENW,E2SW SEGR;	CARLSBAD FIELD OFFICE			
				EDDY		F LAND MGM
23 0180S 0300E 731 FF	03	SE,SEGR;	CARLSBAD FIELD OFFICE	EDDY	BUREAU O	F LAND MGM
			Serial Number	: NMLC 0	068402	
Act Date Code	Action		Action Remarks	Pend	ing Office	
06/24/1948 124 A	PLN RECD					
06/30/1949 237 L	EASE ISS	UED				

NO WARRANTY IS MADE BY BLM FOR USE OF THE DATA FOR PURPOSES NOT INTENDED BY BLM

AU VI LAND MANAGLMENT DUIL **CASE RECORDATION** (LIVE) SERIAL REGISTER PAGE

NMLCO68402

Page 2 of 5

Run Date/Time:	04/17/10	8 05:35 AM	·
06/30/1949	530	RLTY RATE 12/1/2	
06/30/1949	868	EFFECTIVE DATE	
07/01/1949	496	FUND CODE	05;145003
01/31/1958	500	GEOGRAPHIC NAME	UNDEFINED FLD;
01/31/1958	510	KMA CLASSIFIED	
02/25/1958	315	RENTAL RATE DET/ADJ	\$1.00;
12/31/1958	660	MEMO OF 1ST PROD-ALLOC	/1/
04/21/1959	102	NOTICE SENT-PROD STATUS	•
10/01/1973	232	LEASE COMMITTED TO UNIT	NMNM70993X;N BENSON Q
10/01/1973	700	LEASE SEGREGATED	INTO NMNM27279;
09/09/1981	932	TRF OPER RGTS FILED	
06/13/1983	933	TRF OPER RGTS APPROVED	EFF 08/12/80;
01/11/1985	932	TRF OPER RGTS FILED	(1)
01/14/1985	932	TRF OPER RGTS FILED	(2)
06/18/1986	932	TRF OPER RGTS FILED	(3)
06/18/1986	932	TRF OPER RGTS FILED	(4)
07/30/1986	933	TRF OPER RGTS APPROVED	EFF 02/01/85;1
07/30/1986	933	TRF OPER RGTS APPROVED	EFF 02/01/85;2
07/30/1986	933	TRF OPER RGTS APPROVED	EFF 07/01/85;1
07/30/1986	933	TRF OPER RGTS APPROVED	EFF 07/01/85;2
08/13/1986	963	CASE MICROFILMED/SCANNED	CNUM 100,174 AD
08/15/1986	932	TRF OPER RGTS FILED	
08/26/1986	933	TRF OPER RGTS APPROVED	EFF 11/01/84;
04/30/1987	932	TRF OPER RGTS FILED	
08/10/1987	933	TRF OPER RGTS APPROVED	EFF 05/01/87;
08/25/1987	963	CASE MICROFILMED/SCANNED	CNUM 100,174
09/11/1987	932	TRF OPER RGTS FILED	
12/21/1987	933	TRF OPER RGTS APPROVED	EFF 10/01/87;
01/04/1988	393	DEC ISSUED	(1)ASGN RESC 07/30/86
01/04/1988	393	DEC ISSUED	(2)ASGN RESC 07/30/86
01/04/1988	393	DEC ISSUED	(3)ASGN RESC 07/30/86
01/04/1988	393	DEC ISSUED	(4)ASGN RESC 07/30/86
01/04/1988	393	DEC ISSUED	ASGN RESC 08/26/1986
01/19/1988	932	TRF OPER RGTS FILED	
02/03/1988	933	TRF OPER RGTS APPROVED	EFF 02/01/88;
08/29/1988	932	TRF OPER RGTS FILED	(1)
08/29/1988	932	TRF OPER RGTS FILED	(2)
08/29/1988	932	TRF OPER RGTS FILED	(3)
09/23/1988	933	TRF OPER RGTS APPROVED	EFF 09/01/88;1
09/23/1988	933	TRF OPER RGTS APPROVED	EFF 09/01/88;2
09/23/1988	933	TRF OPER RGTS APPROVED	EFF 09/01/88;3
11/16/1988	932	TRF OPER RGTS FILED	
12/05/1988	933	TRF OPER RGTS APPROVED	EFF 12/01/88;
02/03/1989	932	TRF OPER RGTS FILED	
03/09/1989	933	TRF OPER RGTS APPROVED	EFF 03/01/89;
09/15/1989	932	TRF OPER RGTS FILED	TOC-GULF COAST/FINA
10/05/1989	933	TRF OPER RGTS APPROVED	EFF 10/01/89;
09/09/1991	140	ASGN FILED	TEXACO/TEXACO EXPL
04/07/1992	817	MERGER RECOGNIZED	E TBRS/CROSS TBRS OIL
04/07/1992	817	MERGER RECOGNIZED	HICKORY TBRS/CROSS TB

8+ 77 M

NO WARRANTY IS MADE BY BLM FOR USE OF THE DATA FOR PURPOSES NOT INTENDED BY BLM

CASE RECORDATION (LIVE) SERIAL REGISTER PAGE

Page 1 of 3 Run Date/Time: 04/17/18 05:48 AM 01 02-25-1920:041STAT0437:30USC226 **Total Acres** Serial Number 311111: O&G LSE NONCOMP PUB LAND Case Type 80.000 NMLC-- 0 068719A Commodity 459: OIL & GAS Case Disposition: AUTHORIZED Case File Juris: Serial Number: NMLC-- 0 068719A %Interest Name & Address Int Rel **BROUGHTON PETRO INC 13 TOWNHOUSE CT** BELLAIRE TX 774013315 **OPERATING RIGHTS** 0.000000000 GARRINGER REV TRUST 1303 N GUADALUPE AVE CARLSBAD NM 88220 LESSEE 100.000000000 LINN ENERGY HOLDINGS LLC 600 TRAVIS ST STE 5100 HOUSTON TX 770023092 **OPERATING RIGHTS** 0.000000000 MERIT ENE MGT PARTNERS I LP 13727 NOEL RD #500 DALLAS TX 75240 **OPERATING RIGHTS** 0.000000000 MERIT ENERGY PTNRS 13727 NOEL RD #500 DALLAS TX 75240 **OPERATING RIGHTS** 0.000000000 MERIT ENERGY PTNRS III LP 13727 NOEL RD #500 DALLAS TX 75240 **OPERATING RIGHTS** 0.000000000 MERIT ENERGY PTNRS VII LP 13727 NOEL RD #500 DALLAS TX 75240 **OPERATING RIGHTS** 0.000000000 MEWBOURNE OIL CO PO BOX 7698 TYLER TX 757117698 **OPERATING RIGHTS** 0.000000000 RAPTOR RESOURCES INC PO BOX 160430 AUSTIN TX 787160430 **OPERATING RIGHTS** 0.000000000 SANDRIDGE EXPL & PROD LLC 123 ROBERT S KERR AVE OKLAHOMA CITY OK 731026406 **OPERATING RIGHTS** 0.000000000 UNITED RESOURCES LP 1001 WESTBANK DR AUSTIN TX 78746 **OPERATING RIGHTS** 0.000000000 Serial Number: NMLC-- 0 068719A Mer Twp Rng Sec Nr Suff Subdivision SType District/Resource Area County Mgmt Agency 23 0180S 0300E 029 CARLSBAD FIELD OFFICE ALIQ NESW, NESE; EDDY BUREAU OF LAND MGMT Serial Number: NMLC 0068719A Relinquished/Withdrawn Lands 23 0180S 0300E 729 FF NWNE.NWSW SEGR: CARLSBAD FIELD OFFICE EDDY BUREAU OF LAND MGMT Serial Number: NMLC-- 0 068719A Action Act Date Code Action Remarks Pending Office CASE ESTABLISHED 06/30/1951 387 FUND CODE 05;145003 07/01/1951 496 RLTY RATE - 12 1/2% 07/01/1951 530 EFFECTIVE DATE 07/01/1951 868 CASE CREATED BY ASGN 06/01/1961 553 OUT OF NMLC068719; HELD BY PROD - ACTUAL 06/12/1963 650 MEMO OF 1ST PROD-ACTUAL 658 06/12/1963 NOTICE SENT-PROD STATUS 10/07/1963 102 LEASE SEGREGATED TNTO NMNM27280: 09/30/1973 700 232 LEASE COMMITTED TO UNIT NMNM70993X;N BENSON Q 10/01/1973 CNUM 101,231 CASE MICROFILMED/SCANNED RW 05/11/1987 963 TRF OPER RGTS FILED 01/19/1988 932 TRF OPER RGTS APPROVED EFF 02/01/88; 933 03/16/1988 TRF OPER RGTS FILED (1) 932 08/29/1988 932 TRF OPER RGTS FILED (2)08/29/1988 TRF OPER RGTS FILED (3)932 08/29/1988 TRF OPER RGTS APPROVED (1) EFF 09/01/88; 09/23/1988 933 09/23/1988 933 TRF OPER RGTS APPROVED (2) EFF 09/01/88; TRF OPER RGTS APPROVED (3) EFF 09/01/88; 09/23/1988 933 TRE OPER RGTS FILED 11/16/1988 932 TRF OPER RGTS DENIED 957 02/06/1989 MERGER RECOGNIZED E TBRS/CROSS TBRS OIL 04/07/1992 817

> NO WARRANTY IS MADE BY BLM FOR USE OF THE DATA FOR PURPOSES NOT INTENDED BY BLM

HICKORY TBRS/CROSS TB

N TBRS/CROSS TBRS OIL

MERGER RECOGNIZED

MERGER RECOGNIZED

04/07/1992

04/07/1992

817

817

04:02 PM Run Time:

Page 2 of 2

Run Date: 07/14/2017

Line Nr

01 02-25-1920;041STAT0437;30USC181

Case Type 318310: O&G COMMUNITZATION AGRMD Commodity 459: OIL & GAS Case Disposition: AUTHORIZED

Total Acres 80.000

Serial Number

NMNM--- 094447

			Serial Nun	nber: NMNM 094	447		
Name & Address				Int Rel		% Interest	
BLM ROSWELL FO		2909 W 2ND ST	ROSWELL NM 88201	OFFICE O	FRECORD	0.00000000	
MEWBOURNE OIL CO		500 W TEXAS ST #1020	MIDLAND TX 79701	OPERATOR		100.000000000	
			Serial Num	oer: NMNM 0944	47		
Mer Two Rng Sec	STyp	SNr Suff Subdivision	District/Field Office	County	Mgmt A	gency	
23 01805 0300E 029	ALIQ	N25W;	CARLSBAD FIELD OFFICE	EDDY	BUREAU	OF LAND MGMT	

Serial Number: N	MNM 094447
------------------	------------

Act Date	Code	Action	Action Remark	Pending Office
03/01/1995	387	CASE ESTABLISHED		
03/01/1995	516	FORMATION	BGPG 17; BONE SPRING	
03/01/1995	526	ACRES-FED 1NT 100%	80,00:100.00%	
03/01/1995	868	EFFECTIVE DATE	/A/	
03/31/1995	654	AGRMT PRODUCINC	NMNM27280,3 SANTONINO	
04/26/1995	580	PROPOSAL RECEIVED	CA RECD	
05/03/1995	334	AGRMT APPROVED		
05/05/1995	974	AUTOMATED RECORD VERIF	MO/MO	

Serial Number: NMNM--- 094447

0002	/A/ RECAPITULATION EFFECTI	VE 03/01/199	5
0003	TR# LEASE SERIAL NO A	C COMMITTED	* INTEREST
0004	1 INMNM 272807	40 00	50,0000
0005	2 NMLC 0 68719A 7	40.00	50:0000
0006	TOTAL	00 03	100.0000

Remarks

NO WARRANTY IS MADE BY BLM FOR USE OF THE DATA FOR PURPOSES NOT INTENDED BY BLM

Run Time: 04:02 PM

Serial Number

Page 1 of 2

01 02-25-1920;041STAT0437;30USC181 **Total Acres** Case Type 318310: O&G COMMUNITZATION AGRMT Commodity 459: OIL & GAS NMNM---091040 80.000 **Case Disposition: AUTHORIZED**

Serial Number: NMNM 091040				
Name & Address			Int Rel	% Interest
BLM ROSWELL FO 2909 W 2ND ST MEWBOURNE OIL CO 500 W TEXAS ST #1020		ROSWELL NM 88201 MIDLAND TX 79701	OFFICE OF RECOR OPERATOR	D 0.00000000000000000000000000000000000
		Serial Num	oer: NMNM 091040	
Mer Twp Rng Sec S	Typ SNr Suff Subdivision	District/Field Office	County Mgr	nt Agency
23 01805 0300E 029 AL	IQ S2NW;	CARLSBAD FIELD OFFICE	EDDY BUR	EAU OF LAND MGMT

			Serial Number		
Act Date	Code	Action	Action Remark	Pending Office	
07/01/1994	387	CASE ESTABLISHED			
08/16/1994	580	PROPOSAL RECEIVED	CA RECD		
08/22/1994	334	AGRMT APPROVED			
08/22/1994	516	FORMATION	BGPG 17; BONE SPRING		
08/22/1994	517	AGRMT WITHIN UA/CA	/E/ UA-140800112410		
08/22/1994	526	ACRES FED INT 100%	80.00;100 00%		
08/22/1994	868	EFFECTIVE DATE	\A\		
08/24/1994	974	AUTOMATED RECORD VERIF	MO/MO		
12/24/1994	654	AGRMT PRODUCING	NMNM27279,1SANTO NINO		
02/09/1995	600	RECORDS NOTED			

Line Nr	Remarks	Serial Number: NMNM 091040
0002	/A/ RECAPITULATION EFFECTIVE 08/22/1994	
0003	TR# LEASE SERIAL NO AC COMMITTED	% INTEREST
0004	1 NMNM 27279 40.00	50.0000
0005	2 NMLC 0 68402 40 00	50.0000
0006	TOTAL 80 00	100 0000
0007	/B/ NORTH BENSON QUEEN UNIT	

NO WARRANTY IS MADE BY BLM FOR USE OF THE DATA FOR PURPOSES NOT INTENDED BY BLM

Run Date: 07/14/2017

MEWBOURNE OIL COMPANY

500 W. TEXAS, SUITE 1020 MIDLAND, TEXAS 79701

> (432) 682-3715 FAX (432) 685-4170

August 17, 2017

Via Certified Mail

Read & Stevens, Inc. P.O. Box 1518 Roswell, NM 88202-1518 Attn: Mr. Clinton Thurmon

Re: Santo Nino 29 Fed. Com #1 S/2NW/4 Section 29; N/2SW/4 Section 29; Santo Nino 29 Fed. Com #2 N/2SW/4 Section 29; Santo Nino 29 Fed. Com #3 N/2SW/4 Section 29; and Santo Nino 29 Fed. Com #6 N/2SE/4 Section 29, T18S, R30E Eddy County, New Mexico

Gentlemen:

Mewbourne Oil Company (Mewbourne) as Operator of the captioned wells proposes to surface commingle the oil and gas production emanating from such wells into a single surface facility pursuant to the Bureau of Land Management's (BLM) request. Where possible, the BLM requests us to do this to reduce surface facilities which lessens the footprint associated with oil and gas operations and helps to reduce the environmental impact caused by such operations. In addition this saves expenses associated with separate production facilities. The oil and gas production emanating from each of the captioned wells will be allocated through use of production test equipment for a minimum of five (5) days per month and each well's production will be allocated accordingly for revenue disbursement and production reporting purposes.

In reference to the above, Mewbourne will be filing the attached Application For Administrative Approval For Surface Commingle operations. All of the captioned wells currently produce from the Bone Spring formation whereby such wells are dedicated to the Santo Nino Bone Spring Oil Pool for production reporting purposes. If you object to this Application, you must notify the Division in writing of such objection no later than twenty (20) days from the date of this letter. The Division's address is 1220 South St. Francis Drive, Santa Fe, New Mexico 87505. Failure to object within such time period will preclude you from contesting this matter at a later date.

This letter is in complete substitution for the previous letter that was mailed to you regarding Notice of our proposed surface commingling operations.

Should you have any questions regarding the above, you can call me at (432) 682-3715 or if by email, my email address is $\underline{phaden@mewbourne.com}$.

Sincerely yours,

•

MEWBOURNE OIL COMPANY

1 ans

D. Paul Haden Senior Landman

DPH/ak

Group	Originator	Recipient Name	Company Name	Address	City	State	Zip	Date Created	Date Mailed	1	T		
DLAND OFFICE	Alejandra Kirksey Alejandra Kirksey		Wills Reyatly, Inc.	P.O. Box 1359	Carkbad	NM	88221	6/17/2017	8/17/2017	Mail Type Contribed with RR(E)	USPS Item Number	Refere	nce
		Tutipan LLC		428 Sancoval, Suite 200	SANTA FE	NM	87501	8/17/2017	8/17/2017				
DLAND OFFICE	Alejandra Kirksey	Trunk Bay Royalty Partners, Ltd.		P.O. Box 671099	DALLAS	TX	75367	8/17/2017	8/17/2017	Certified with RR(E)	9414810699945024980059	Santo Nino 29 PH	
DLAND OFFICE	Alejandra Kirksey Alciandra Kirksey	Terence Patrick Perkins		4512 10th Street	LUBBOCK	тх	79424	8/17/2017	8/17/2017	Certified with RR(E) Certified with RR(E)	9414810699945024980196	Santo Nino 29 PH	
DLAND OFFICE	Alejandra Kirksey	Mr. Paul Slayton		P.O. Box 2035	ROSWELL	NM	88202	B/17/2017	8/17/2017	Certified with RR(E)	9414810699945024980271	Santo Nino 29 PH	
LAND OFFICE	Alejandra Kirksey	LML Properties, LLC	.	P.O. Box 3194	BOULDER	co	80307	8/17/2017	8/17/2017	Certified with RR(E)	9414810699945024980325	Santo Nino 29 No1 No2	. No3 and N
LAND OFFICE	Alejandra Kirksev	Attn: Tammy Fuqua	Santa Legado, LLC	P.O. Box 1020	ARTESIA	NM	88211	8/17/2017	8/17/2017	Certified with RR(E)	9414810699945024980424	Santo Nino 29 No1 No2	No.3 and N
LAND OFFICE	Alejandra Kirksev	Jacks Peak, LLC		P.O. Box 294928	KERRVILLE	TX	78029	8/17/2D17	8/17/2017	Certified with RR(E)	9414810699945024980455	Santo Nino 29 PH	
LAND OFFICE	Aletandra Kinksev	Ronadero Company, Inc.		P.O. Box 746	Big Hom	WY	87833	8/17/2017	8/17/2017	Certified with RR(E)	9414810699945024980530	Santo Nino 29 No1 No2	No3 and N
LAND OFFICE	Alejandra Kirksev	Natalle V. Hanagan		1922 18th Avenue West	WILLISTON	ND		8/17/2017		Certified with RR(E)	9414810699945024980554	Santo Nino 29 PH	
LAND OFFICE		Penroc Oil Corporation		P.O. Box 2769	Hobbs	Nin		8/17/2017		Certified with RR(E)	9414810699945024980578	Santo Nino 29 No1 No2	No3 and N
LAND OFFICE	Alejandra Kirksey Alejandra Kirksey	Alin: Debble Goluska	Shaion A. Olsen Trust, Valko, ILC, et al.	P. O. Box 1090	ROSWELL	NM		8/17/2017	8/17/2017	Certified with RR(E)	9414810699945024980592	Santo Nino 29 PH	
LAND OFFICE	Alejandra Kinksey	Patrick Harper Miller		4004 South Spring Loop	ROSWELL	NM		8/17/2017	8/17/2017	Certified with RR(E)	9414810699945024980615	Santo Nino 29 No1 No2	No3 and N
LAND OFFICE		Deanna H. Garringer Rev. Trust	Michael D. Garringer and	601 Guadalupe Ct.	CARLSBAD	NM		8/17/2017	8/17/2017		9414810699945024980522 9414810699945024980653	Santo Nino 29 PH	
AND OFFICE	Alejandra Kirksey	EOG Resources Assets LLC		1111 Bagley Sky Lobby 2	Houston	TX		8/17/2017		Certified with RR(E)		Santo Nino 29 No1 No2	No3 and #
LAND OFFICE	Alejandra Kirksey	EOG M Resources, Inc.		5509 Champions Drive	MIDLAND	X		8/17/2017		Certified with RR(E)		Santo Nino 29 No1 No2	No3 and N
LAND OFFICE	Alejandra Kirksey	William P. Dooley Estate		1006 S. Second Street	ARTESIA	NM		8/17/2017		Certified with RR(E)		Santo Nino 29 No1 No2	No3 and N
	Alejandra Kirksev	Yates Brothers	•	P.O. Box 1394	ARTESIA	NM		8/17/2017		Certified with RR(E)	9414810699945024980769	Santo Nino 29 No1 No2	No3 and N
LAND OFFICE	Alejandra Kirksev	New Tex Oil Company		P.O. Box 297	HOBBS	NM		8/17/2017		Certified with RR(E)		Santo Nino 29 No1 No2	No3 and N
	Alejandra Kirksey	and Tremont Energy, LLC	BWAB Limited Liablity Company	475 17th Street, Suite 1390	DENVER	co		8/17/2017		Centified with RR(E)		Santo Nino 29 PH	
	Alejandra Kirksey	Janet Richardson	Marigold (TTP	105 S. 4th Street	ARTESIA	NM		8/17/2017				Santo Nino 29 No1 No2	No3 and I
	Alejandra Kirksey	Attn: Mr. Clinton Thurmon	Read & Stevens, Inc.	P.O. Box 1518	ROSWELL	NM		8/17/2017		Certified with RR(E)		Santo Nino 29 PH	
AND OFFICE	Alejandra Kirksey	Lucas Properties, LLC		P.O. Box 1357	HIGHLANDS	NC		B/17/2017		Certified with RR(E)		Santo Nino 29 No1 No2	No3 and M
and office	Alefandra Kirksey	Leonard Legacy Royalty, LLC		P.O. Box 3422	MIDLAND	TX		8/17/2017		Certified with RR(E)		Santo Nino 29 PH	
AND OFFICE	Alejandra Kirksey	John A. Yates		P.O. Box 900	ARTESIA	NM		8/17/2017		Centified with RR(E)		Santo Nino 29 PH	
and office	Alejandra Kirksey	Hanagan Investments, LLC		P.O. Box 1737	ROSWELL	NM		8/17/2017		Certified with RR(E)		Santo Nino 29 PH	
	Alejandra Kirksey	Effort Management Company		P.O. Box 1328	SANTA FE	NM		6/17/2017				Santo Nino 29 PH	
	Alejandra Kirksev	Effort, Hall Company		P.O. Box 1231	OGDEN	UT				Certified with RR(E)		Santo Nino 29 PH	
	Alejandra Kirksey	David Scott Donaldson		1216 6th Ave. West	HENDERSONVILLE			8/17/2017				Santo Nino 29 PH	
	Alejandra Kirksey	CALCO, LLC		P.O. Box 457	ROUND ROCK	TX		8/17/2017				Santo Nino 29 PH	
and office	Alejandia Kirksey	Lauren Burckle	OXY Y-1 Company	P.O. Box 4294	HOUSTON			8/17/2017				Santo Nino 29 PH	
					Recordin	14	77210	8/17/2017	8/17/2017	Certified with RR(E)	9414810699945024981377	Santo Nino 29 PH	

· ·

-

· · · ·

Bureau of Land Management Carlsbad Field Office 620 East Greene Street Carlsbad, New Mexico 88220 575-234-5972

Santo Nino 29 - #1, #2, #3, & Santo Nino 29 Federal Com #6 NMNM27279, NMNM27280, NMLC068402, NMLC068719A, CA - NMNM91040, & CA - NMNM94447 Mewbourne Oil Company April 17, 2018

Condition of Approval

Commingling lease/CA production, Off lease/CA measurement, Storage and Sales

- 1. This approval is subject to like approval by the New Mexico Oil Conservation Division.
- 2. This agency shall be notified of any spill or discharge as required by NTL-3A.
- 3. This agency reserves the right to modify or rescind approval whenever it determines continued use of the approved method may adversely affect the surface or subsurface environments.
- 4. This approval does not constitute right-of-way approval for any off-lease activities. Within 30 days, an application for right-of-way approval must be submitted to the Realty Section if not already done.
- 5. Approval for combining production from various sources is a privilege which is granted to lessees for the purpose of aiding conservation and extending the economic life of leases. Applicants should be cognizant that failure to operate in accordance with the provisions outlined in the Authorized Officer's conditions of approval and/or subsequent stipulations or modifications will subject such approval to revocation.
- 6. Gas measurement for allocation must be measured as per Onshore Order #5 or 43 CFR 3175 and API requirements for sales meters.
- 7. All gas and oil subject to royalty shall be measured as per federal regulations and shall be reported to ONRR as required. All gas which is vented, flared or used on lease shall be reported as per 43 CFR 3179 to ONRR. All gas which is vented or flared shall be subject to royalty, unless prior approval was given by the authorized officer. These volumes are royalty bearing and shall be reported on OGOR "B" as disposition code "33".
- 8. This agency shall be notified of any change in sales method or location of sales point.
- 9. Additional wells and/or leases/CAs require additional commingling approvals.
- 10. Notify this office 24 Hrs. prior to any meter proving to allow time for an inspector to witness.

Well Name	API #	Formation	Lease/CA
Santo Nino 29 - #1	3001528139	Bone Springs	NMNM91040
Santo Nino 29 - #2	3001528134	Bone Springs	NMNM27279
Santo Nino 29 - #3	3001528135	Bone Springs	NMNM94447
Santo Nino 29 - Fed Com #6	3001533955	Bone Springs	NMNM94447

NMNM27279 – Royalty Rate 12.5% NMNM27280 – Royalty Rate 12.5% NMLC068402 – Royalty Rate 12.5% NMLC068719A – Royalty Rate 12.5% CA – NMNM91040, Leases NMNM27279 – 50% and NMLC068402 – 50% CA – NMNM94447, Leases NMNM27280 – 50% and NMLC068719A – 50%