Form 3160-5

OCD Hobbs

FORM APPROVED

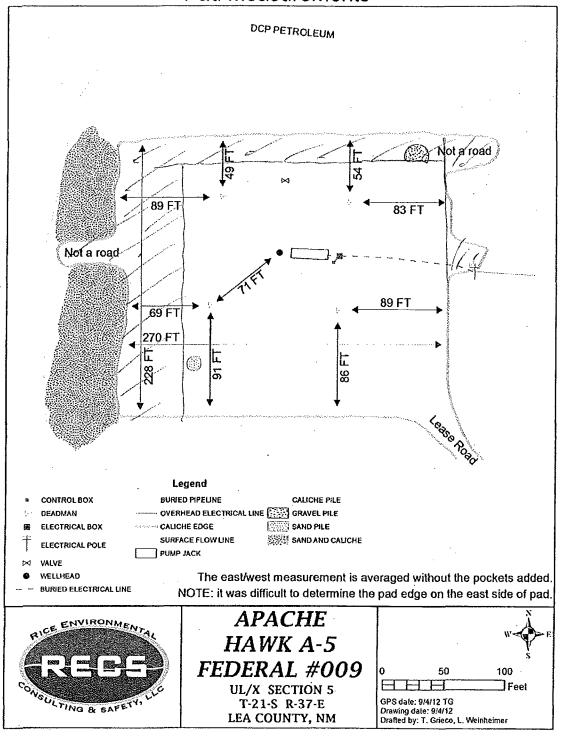
| OM B | No. | 1004-0137 |
|------|-----|-----------|


| (April 2004) | UNITED STATES | - a OC' | U | OM B No. I | 004-0137 | | |
|--|---|--|--|---|--|--|--|
| E | DEPARTMENT OF THE INTERI | OR HOBBS | | Expires: Ma | rch 31, 2007 | | |
| В | DEPARTMENT OF THE INTERIOR BUREAU OF LAND MANAGEMENT SUNDRY NOTICES AND REPORTS ON WELLS FEB 11 2013 | | | 5. Lease Serial No. | | | |
| 11 2013 | | | | NMNM-125795 | | | |
| SUNDRY NOTICES AND REPORTS ON WELLS FEB | | | | 6. If Indian, Allottee or Tribe Name | | | |
| | | | | | | | |
| ahandoned we | II Use Form 3160-3 (APD) fo | 7. If Unit of CA / Agreement, Name and/or No. | | | | | |
| SURMIT IN TRIE | is form for proposals to drill II Use Form 3160-3 (APD) for PLICATE - Other instruction | os on reverse side | | | / | | |
| I. Type of Well | | | | 8. Well Name and No. | | | |
| Oil Well | Gas Well | Other | | · · | al A-5 #9 <31036 | | |
| 2. Name of Operator Apache Corporation | | | | 9. API Well No. 30-025-40459 | | | |
| 3a. Address | 3b. Ph | one No. (include area code) | | 10. Field and Pool, or Explo | ratory Area | | |
| PO Box 1849 Eunice, NM 88231 575-390-4186 | | | ` | Blinebry, Tubb, Drinkard, Wantz, Abo | | | |
| 4. Location of (Footage, Sec., T., R., | | | | 11. County or Parish, State | | | |
| D.5.21 | IS-37E 990' FSL & 990' FE | , / | | lon C | ounty, NM | | |
| | | | TELCE D | | | | |
| | 2. CHECK APPROPRIATE BOX(ES) TO INDICATE NATURE OF NOTICE, REPORT, OR OTHER DATA | | | | | | |
| TYPE OF SUBMISSION | | | PE OF AC | | | | |
| Notice of Intent | Acidize | Deepen | Pro | duction (Start/Resume) | Water Shut-off | | |
| | Alter Casing | Fracture Treat | ✓ Re | clamation | Well Integrity | | |
| Subsequent Report | Casing Repair | New Construction | Re | complete | Other | | |
| | Change Plans | Plug and Abandon | ☐ Te | mporarily Abandon | | | |
| Final Abandonment Notice | Convert to Injection | Plug Back | ☐ Wa | ter Disposal | | | |
| reclamation. T west, but due to 69! to anchors | ally or recomplete horizontally, givelong the will be performed or provide the operations. If the operation resultent Notices shall be filed only after the control of the | ve subsurface locations and ne bond No. on file with the B ts in multiple completion or reter all requirements, including uest a varience from vas to be downsized we only have 49' to a pockets will be rem | neasured an LM/BIA. ecompletic g reclamati in the ap I by 70' anchors oved as | d true vertical depths of all p Required subsequent report in a new interval, a Form 3 on, have been completed, an proved interim on the north and 70 on the north and s well. | pertinent markers and zones, is shall be filed within 30 days is 160-4 shall be filed once testing dithe operator has determined in the operator has determ | | |
| Sundry. | | gs and other docum | | n provided with this | | | |
| 14. I hereby certify that the following | is true and correct | | | | | | |
| Name | | | | | | | |

Natalie Gladden Title Sr. Environmental Tech Date Signature 1/11/13 THIS SPACE FOR FEDERAL OR STATE OFFICE USE Approved by Conditions of approval, if any, are attached. Approval of this notice does not warrant or certify that the applicant holds legal or equitable title to those rights in the subject leaso which would entitle the applicant to conduct

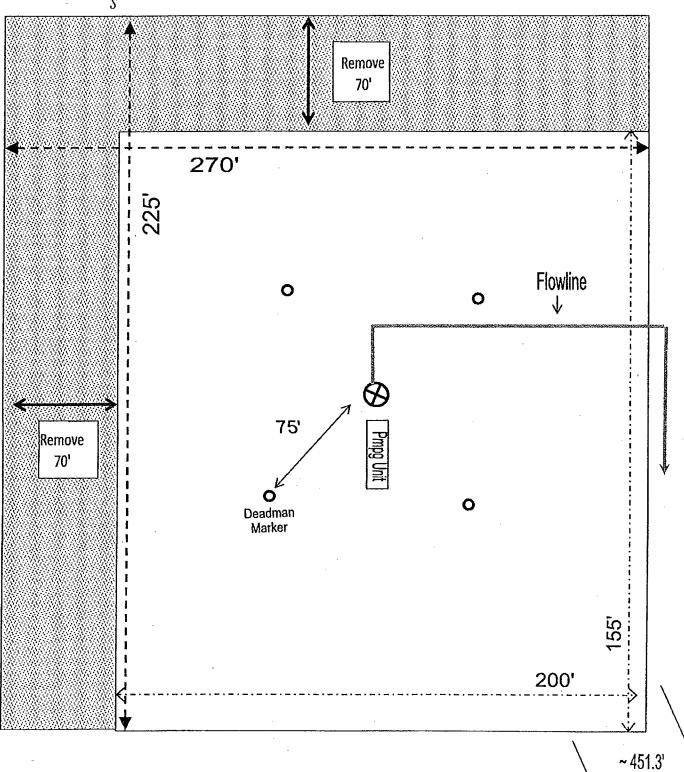
Title 18 U.S.C., Section 1001 and Title 43 U.S.C., Section 1212, make it a crime for any person knowingly and willfully to make to any department or agency of the United States any false, fictitious or fraudulent statements or representations as to any matter within its jurisdiction.

Pad Measurements





INTERIM RECLAMATION LAYOUT Hawk Federal A-5 #9 EXHIBIT #6



New Road