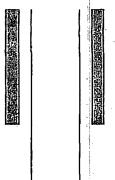

Submit I Copy To Appropriate District State of New Mexico	Form C-103
Office District 1 – (575) 393-6161 Energy, Minerals and Natural Resources	Revised August 1, 2011
1625 N. French Dr., Hobbs, NM 88240	WELL API NO. 30-025-03194
District II - (575) 748-1283 811 S. First St., Artesia, NM 88210 District III - (505) 334-6178. CEL CONSERVATION DIVISION District III - (505) 334-6178.	5. Indicate Type of Lease
1000 KIO BRIZOS KO., AZICC, INM 87410	STATE X FEE
1220 S. St. Francis Dr., Santa Fc, NM UCI 1 / 2013	6. State Oil & Gas Lease No. E7262
SUNDRY NOTICES AND REPORTS ON WELLS	7. Lease Name or Unit Agreement Name
(DO NOT USE THIS FORM FOR PROPOSALS TO DRILL OR TO DEEPEN OR PLUG BACK TO A DIFFERENT RESERVOIR. USE "APPLICATION FOR PERMIT" (FORM C-101) FOR SUCH	,
PROPOSALS.) 1. Type of Well: Oil Well Gas Well Other	Northeast Queen Unit 8. Well Number 15
2. Name of Operator	9. OGRID Number 243874
QUANTUM RESOURCES MANAGEMENT, LLC 3. Address of Operator	10. Pool name or Wildcat
1400 MCKINNEY ST. SUITE 2400 HOUSTON, TX 77010	PEARL QUEEN
4. Well Location	;
Unit Letter F : 1650 feet from the N line and Section 23 Township 19S Range 35E	2310 feet from theWline NMPM LEA County
11. Elevation (Show whether DR, RKB, RT, GR, et	
12. Check Appropriate Box to Indicate Nature of Notice	e. Report or Other Data
NOTICE OF INTENTION TO: PERFORM REMEDIAL WORK PLUG AND ABANDON REMEDIAL WO	BSEQUENT REPORT OF DRK ASING ASING
TEMPORARILY ABANDON 🔲 CHANGE PLANS 📅 COMMENCE D	RILLING OPNS. P AND A
PULL OR ALTER CASING MULTIPLE COMPL CASING/CEME	NT JOB .
DOWNHOLE COMMINGLE	#
OTHER: OTHER:	
 Describe proposed or completed operations. (Clearly state all pertinent details, a of starting any proposed work). SEE RULE 19.15.7.14 NMAC. For Multiple C 	and give pertinent dates, including estimated date Completions: Attach wellbore diagram of
proposed completion or recompletion.	
MIRU RIG. NU BOP.	
SET CIBP AT 4900'. CAP W/ 25 SX CEMENT	
CIRCULATE HOLE W/ MUD LADEN FLUID	1
PERFORATE AT 3250', SQZ W/ 25 SX, WOC AND TAG. PERFORATE AT 1900', SQZ W/ 25 SX, WOC AND TAG.	
PERFORATE AT 380'. CIRCULATE CEMENT TO SURFACE	
CUT OFF WELLHEAD AND INSTALL DRY HOLE MARKER.	
Spud Date: Rig Release Date:	
I hereby certify that the information above is true and complete to the best of my knowled	dge and belief.
SIGNATURE / TITLE Agent	DATE_/0-/7-13
Type or print name Ber Montgomery E-mail address: berne benne	nd Associates CELLONE: 432 580-7161
For State Use Only	* •
APPROVED BY: Conditions of Approval (if apy):	DATE/D-17-2013 N OCT 17 2013
Conjunctions of Approval (II apy).	7
	OCT 17 2013 `

QUANTUM RESOURCES MGT, LLC Northeast Pearl Queen Unit #15





8 5/8" @ 330' w/ 330 sx. Circ.



Perfs/OH 4945'-5038


4 1/2" @ 5029 w/ 200 sx. TOC unknown

TD 5038ⁱ

QUANTUM RESOURCES MGT, LLC Northeast Pearl Queen Unit #15

PROPOSED

CUT OFF WELLHEAD & INSTALL DRY HOLE MARKER



8 5/8" @ 330' w/ 330 sx. Circ.

PERF AT 380'. CIRC CEMENT TO SURFACE.

PERF AT 1900', SQZ W/ 25 SX, WOC AND TAG.

PERF AT 3250'. SQZ W/ 25 SX. WOC AND TAG.



Perfs/OH 4945'-5038 SET CIBP AT 4900'. CAP W/ 25 SX.

4 1/2" @ 5029 w/ 200 sx. TOC unknown

TD 5038'