Form 3160-5 (August 2007)

UNITED STATES DEPARTMENT OF THE INTERIOR BUREAU OF LAND MANAGEMENT

OCD-HOBBS FORM APPROVED OMB NO. 1004-0135 Expires: July 31, 2010

SUNDRY NO	TICES AND R	EPORTS ON V	VELLS
		als to drill or to	

SUNDRY	NMNM801						
Do not use the abandoned we	6. If Indian, Allottee or Tribe Name						
SUBMIT IN TRI	7. If Unit or CA/Agreement, Name and/or No. NMNM91009X 8. Well Name and No. C.M.U. 103 9. API Well No. 30-025-01385-00-S1						
1. Type of Well							
☑ Oil Well ☐ Gas Well ☐ Ott							
Name of Operator LINN OPERATING INCORPO							
3a. Address 600 TRAVIS STREET SUITE HOUSTON, TX 77002	5100	Bb. Phone No. (include are bed) Ph: 713-904-6657	SOCD	10. Field and Pool, or Exploratory MALJAMAR			
4. Location of Well (Footage, Sec., 7	C., R., M., or Survey Description)	DCT 1	A 2015	11. County or Parish,	and State		
Sec 33 T17S R33E NENE 66	0011	OCT 1 4 2015		LEA COUNTY, NM			
		RECE	IVED				
12. CHECK APPI	ROPRIATE BOX(ES) TO I	NDICATE NATURE OF	NOTICE, R	EPORT, OR OTHE	R DATA		
TYPE OF SUBMISSION		TYPE C	TYPE OF ACTION				
□ Notice of Intent	☐ Acidize	☐ Deepen	☐ Produc	tion (Start/Resume)	☐ Water Shut-Off		
5 TO 35	☐ Alter Casing	□ Fracture Treat	□ Reclan	nation	■ Well Integrity		
Subsequent Report	☐ Casing Repair	■ New Construction	Recom	plete	Other		
☐ Final Abandonment Notice	☐ Change Plans	☐ Plug and Abandon	☐ Tempo	rarily Abandon	Site Facility Diagra m/Security Plan		
	☐ Convert to Injection	□ Plug Back	☐ Water	Disposal			
determined that the site is ready for fr ATTACHED ARE LINN'S UPI SATELLITE 242 UNIT F THA FOR THE WELLS INCLUDED	DATED SITE FACILITY DIA T ALSO FLOWS TO THE C						
		A	Approval ! Date:	For Record Purpo Subject to Onsite	oses. e Inspection.		
14. I hereby certify that the foregoing is	For LINN OPERATION	ING INCORPORATED, sent	to the Hobbs	8	- 14°		
Name(Printed/Typed) LAURA A	The state of the s	Title REG COMPLIANCE ADVISOR					
60	S.b., i., i., i.,		2015				
Signature (Electronic S	and the second s	Pate 07/01/2		ISE	N,7 /L		
The state of the s	THIS STAGE FOR	- EDETIAL ON OTATE	JI I IOL U	THE NAME OF			
Approved By		Title		_/_	Date		
Conditions of approval, if any, are attached ertify that the applicant holds legal or equiviries would entitle the applicant to condu	aitable title to those rights in the su	t warrant or bject lease Office		Val			

Title 18 U.S.C. Section 1001 and Title 43 U.S.C. Section 1212, make it a crime for any person knowingly and willfully to make to any department or agency of the United States any false, fictitious or fraudulent statements or representations as to any matter within its jurisdiction.

Caprock Maljamar Unit C Battery Leas County, New Mexico Caprock Maljamar Unit 089 P&A Sec 28 -T175 - R35E Caprock Maljamar Unit 236 SE 14, NW 1/4

Caprock Maljamar Unit 243 Caprock Maljamar Unit 285

Satellite 242

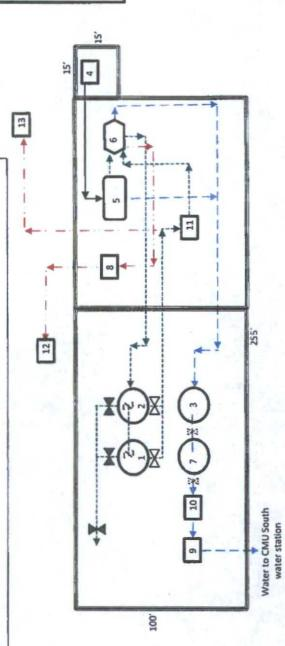
Office Hours 7:00 AM-4:00 PM MST Site Facility Plan Located at Hobbs, New Mexico 88240 Site Facility Diagram Hobbs, New Mexico Linn Operating, Inc. 2130 West Bender Field Office

Energy LINN

Prepared by John Watson Hobbs, NM June 2015

Monday-Thursday and every other Friday.

Removed: Caprock Maljamar Unit 242 from well list. Well is at CMU 242 Satellite.



-- Water Line - Flow Line

-- Oil Line

Gas Line - Burm Water Tank Valve Open not Sealed X

Open/Closed

Sealed Closed or open for circulating Sealed Closed

Open during sale of disposition Sealed Open/Closed Oil fill from separation

Sealed and or locked Out of Service

Load Line Valve

1-Welded Steel Oil Tank 500 BBL # 0211712

2-Welded Steel Oil Tank 500 BBL # 0211713 3-Fiber Glass Gun Barrel 750 BBL

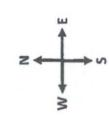
5-6 Ft X 15 Ft Free Water Knock Out

6-6 Ft X 20 Ft Heater Treater Production

7-Fiber Glass Water tank 500 BBL 8-Gas Compressor

9-Water Transfer Pump 10-Filter Vessel

11-Circulating Pump 12-GSM DCP Meter ID 95976-00 13-Flare

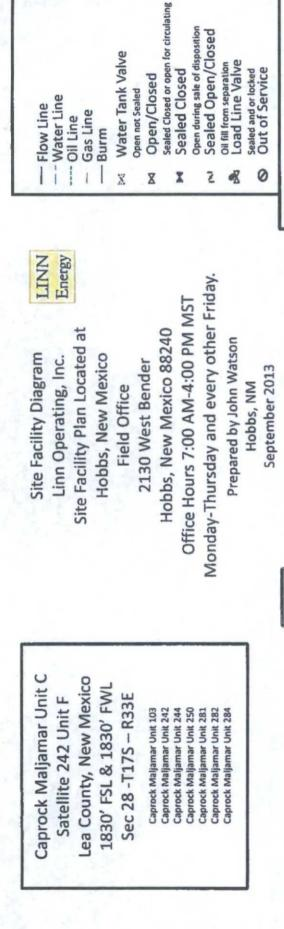


Approval Subject to Onsite Inspection.

Date:

Accepted for Record Purposes.

Entrance



1-Header

5 - Flare (South Side of Location-No Room on Diagram) 2-42 Inch X 10 Ft 2 Phase Separator 3-42 Inch X 10 Ft 3 Phase Vertical Test Vessel Added: Updated well list 3 4-Fluid Transfer Pump Approval Subject to Onsite Inspection. Accepted for Record Purposes. 20, Entrance Date: 10, .59 20, Fluids transferred to CMU C Battery 24"

CMU C BATTERY

API	Well Name	Well Number	Type	
30-025-01385	CAPROCK MALIAMAR UNIT	#103	Oil	FEDERAL
30-025-33504	CAPROCK MALIAMAR UNIT	#236	Oil	STATE
30-025-33242	CAPROCK MALIAMAR UNIT	#242	Oil	STATE
30-025-33243	CAPROCK MALIAMAR UNIT	#243	Oil	STATE
30-025-33244	CAPROCK MALIAMAR UNIT	#244	Oil	STATE
30-025-33245	CAPROCK MALIAMAR UNIT	#250	Oil	STATE
30-025-33723	CAPROCK MALIAMAR UNIT	#281	Oil	STATE
30-025-34110	CAPROCK MALIAMAR UNIT	#282	Oil	PRIVATE
30-025-34194	CAPROCK MALIAMAR UNIT	#284	Oil	STATE
30-025-34257	CAPROCK MALIAMAR UNIT	#285	Oil	FEDERAL