District I 1625 N. French Dr., Hol District II 811 S. First St., Artesia, District III 1000 Rio Brazos Rd., Az District IV 1220 S. St. Francis Dr., S	NM 88240 NM 88210	Ener 1 8 2016	D State of New gy, Minerals & D Oil Conservation 1220 South St.	Natural Resou on Division Francis Dr.			Form C-104 Revised August 1, 2011 ropriate District Office AMENDED REPORT
1220 S. St. Francis Dr., S							
I Operator name an	nd Address	EST FOR A	ALLOWABLE	AND AUTH	ORIZATION ² OGRID Num		PORT
Key Energy Servic P. O. Box 99 Eunice, NM 88231	1				³ Reason for Fi Sale Skim Oil	ling Code/ Effec 6/30/2016 628.7	tive Date 6 BBLS.
⁴ API Number 30-025-88 5 0 8		l Name Seven Rivers	Queen			⁶ Pool Code 96131	
⁷ Property Code 28845	J. H.	perty Name Day No.				⁹ Well Numbe #1	er /
II. ¹⁰ Surface				1		1	
Ul or lot no. Section	on Township 22S	Range Kot 36E	t Idn Feet from the 660 FT	North/South Li South	ne Feet from the 1980	East/West line West	County. Lea
¹¹ Bottom	Hole Locatio	n					
UL or lot no. Section	on Township	Range Lot	Idn Feet from the	North/South lin	e Feet from the	East/West line	County
¹² Lse Code	oducing Method Code	¹⁴ Gas Connect Date	tion ¹⁵ C-129 Perr	nit Number	¹⁶ C-129 Effective D	Pate ¹⁷ C-1	29 Expiration Date
III. Oil and G	as Transpor	ters					
¹⁸ Transporter OGRID			¹⁹ Transpor and Ad				²⁰ O/G/W
251346			Dorado Transp				2809182
251040			9101 Up Ri Corpus Christi				
	4. 4. ()						

IV. Well Completion Data

Spud Date	²² Ready Date	²³ TD	²⁴ PBTD	²⁵ Perforations	²⁶ DHC, MC	
²⁷ Hole Size	²⁸ Casing	²⁸ Casing & Tubing Size		et	³⁰ Sacks Cement	

V. Well Test Data

³¹ Date New Oil ³² Gas Delivery Da		³³ Test Date	³⁴ Test Length	³⁵ Tbg. Pressure	³⁶ Csg. Pressure		
³⁷ Choke Size	³⁸ Oil	³⁹ Water	⁴⁰ Gas		⁴¹ Test Method		
⁴² I hereby certify that the rules of the Oil Conservation Division have been complied with and that the information given above is true and			OIL CONSERVATION DIVISION				
complete to the best of my knowledge and belief. Signature: Randy Cabell			Approved by: Title: Approval Date: Approval Date: Approved for Record Only				
Printed name: Randy Corbell			Title:	pted for new	bolla		
Title: Operations Manager			Approval Date: MSS 7/28/2014				
E-mail Address: rcorbell@keyenergy.			,	,			
Date: 7/13/2016	Phone: 575-394-1395						

/

Jicket # -1-1800136714

_	DR/			P	O. BOX	578	R ROAL	0 K 78403	
AREA			TRU	CK NO.	IO. TRAILER NO. TICKE				
80	5	20		120	4	15	11	32154	
LEAS	E NO.	DE	ST #		DEST	. NAME			
9000	0099	2	11		Lin	ian	ι		
OWNER	KEY	EN	ER	SY S	SERV	ICE	S LL	0	
EASE -	ATHA	SW	ß	_					
	-								_
MON	TH	DAY	YE	AR	MET	ER NO			
00	5	15	17	5					
TAN	K NO.		TANK	HEIGHT		TAN	K SIZE		- \
000	001		3	24			750		<
OBS	GRAVIT	Y & TE	MP.		B.S. & W.		BOTTON	THIEFING	
40	.E	7		*F	1.0	0	0Q	0B	
	SEAL NO	.'S		GAUGE		701	IL LEVEL	F1.	IN.
OFF				1ST.	FT.	IN.	74 IN	TEMP.	
	159	7.68		101.	08	04	2	78	*F \ =
ON	188	384		2ND	02	09		78	·F Dd.
1ST. MEAS.	0a:5	9		GAUGE	R: (lee	SI Ofe	Alers	Crude Oil, 3,
SHUT OFF DATE	06/15/16 OWNERS						 e,3,¤,PG um Crude		
2ND MEAS.				GAUGER: CAR					03,Gasoline,3,0 67.Petroleum Ci
SHUT OFF DATE	06/1	5/1		OWNERS JOLIN Challer					UN1203
	OIL REPP	RESENT	TED B	Y THIS	TICKET W	AS REO	WANCE T CEIVED AI TATION, LL	ND RUN	
	EMERGE	NCY C	ONTA		0-424-930 MTREC	0			Sec. 2


ā

.

DORADO 9101 UP RIVER ROAD P.O. BOX 578 TRANSPORTATION, LLC CORPUS CHRISTI, TX 78403 AREA TICKET DRIVER NO. TRUCK NO. TRAILER NO. LEASE NO. DEST # DEST. NAME -Jacan OWNER BBLS. LEASE _ METER NO. MONTH DAY YEAR N TANK NO. TANK HEIGHT TANK SIZE OBS. GRAVITY & TEMP. BOTTOM THIEFING B.S. & W. D,PG II. FT. IN. SEAL NO.'S OIL LEVEL GAUGE OFF TEMP IN, 14 IN. 1ST 1, PG II UN12d3,Gasoline,3,0,PG II UN1267,Petroleum Crude Oil, 3, ±,PG I UN1268, petroleum Distillates, N.O.S., ON 2ND 1ST. 06:59 MEAS. GAUGER: eson 19322 SHUT 06713715 OFF DATE OWNERS WITNES 2ND GAUGER MEAS. 2322 SHUT 04/15/14 OWNERS WITNESS: Louince DATE hap

THIS TICKET COVERS ALL CLAIMS FOR ALLOWANCE. THE OIL REPRESENTED BY THIS TICKET WAS RECEIVED AND RUN AS THE PROPERTY OF DORADO TRANSPORTATION, LLC.


EMERGENCY CONTACT: 1-800-424-9300 CHEMTREC




THIS TICKET COVERS ALL CLAIMS FOR ALLOWANCE. THE OIL REPRESENTED BY THIS TICKET WAS RECEIVED AND RUN AS THE PROPERTY OF DORADO TRANSPORTATION, LLC

EMERGENCY CONTACT: 1-800-424-9300 CHEMTREC

COPY 1



HIGH BS&W



COPY 1

SPLIT LOAD

9101 UP RIVER ROAU

CORPUS CHRISTI, TX 78403

TICKET

860099 S

P.O. BOX 578

TRAILER NO

444

DEST. NAME

METER NO

8.5. & W.

FT

06

03

Bru

2.00

TANK SIZE

750

00

OIL LEVEL

05

07

0

Ø

FT

ingm

TRUCK NO.

450

560

DAY 25

90

DEST #

211

YEAR

16

ANK HEIG

25

*

GAUGE

15T.

2ND

GAUGER:

WITNES

GAUGER

WITNESS

THIS TICKET COVERS ALL CLAIMS FOR ALLOWANCE. THE OIL REPRESENTED BY THIS TICKET WAS RECEIVED AND RUN AS THE PROPERTY OF DORADO TRANSPORTATION, LLC.

COPY 4

40 88 BOTTOM THIEFING OB IN. UN1268, Petroleum Distiliates, N.O.S., 3, D,PG TEMP 90 UN1267, Petroleum Crude Oil, 3., p. PG II * 90 UN1203, Gasoline, 3, 0, PG H Wato

BBLS.

-

